Information Request Off Site Fly Ash GP Fort Bragg Sawmill

Georgia-Pacific Corporation Fort Bragg, California

December 2006





Georgia-Pacific Corporation 90 West Redwood Avenue Fort Bragg, California 95437 Telephone (707) 964-5651

.

WATER SUBLITY CONTROL BOARD REGION '

January 79 92992

Mr. Mark Neely North Coast Regional Water Quality Control Board 1440 Guerneville Road Santa Rosa, CA 95403

 DBK
 D RK

 DGJ
 D LR

 DFR
 D BB

 DSH
 D JS

 DSW
 D DREPLY

 DAU STAFF
 D FILE

Dear Mr. Neely:

Enclosed is the <u>December 1991</u> Monitoring Report for Georgia-Pacific Corporation at Fort Bragg (Little Valley), California, as per Monitoring and Reporting Program No. 91-121.

There has been no activity for the month of November at the Little Valley site. All material is being stored on site at the present time.

When we resume activity we will continue to use the best management practices as we have in the past. This consists specifically of maintaining a 50 ft. set-back from streams areas and refraining from amending activities on high wind days.

If you have any questions please contact me.

Sincerely,

Larry Lake Environmental Site Coordinator

LL:pb Enclosures

GEORGIA-PACIFIC LITTLE VALLEY REPORT

MONTH OF DECEMBER, 1991

Monitoring and Reporting Order No. 90-154, Soil Amending Project

Week of	Ash Deposited <u>North Area</u>	Rainfall <u>Details</u> INCHES
1 - 7	0 Yds	1.30
8 - 14	0	,00
15 - 21	0	1,15
22 - 28	0	1.90
29 - 31	0	.60
		4.95 INCHES


The total number of treated acres to date = <u>86.02</u> acres

Water Monitoring and Testing

Insufficient water flow to run tests.

Desposition

No ash deposited for the month of December 1991.



PETE WILSON, Governor



CALIFORNIA REGIONAL WATER QUALITY CONTROL BOARD-NORTH COAST REGION 1440 GUERNEVILLE ROAD SANTA ROSA, CA 95403 (707) 576-2220



January 21, 1992

Mr. Steve Petrin Georgia Pacific Corporation 900 SW 5th Avenue, 18th Floor Portland, OR 97204

Dear Mr. Petrin:

During our phone conversation of January 8, 1992, we discussed the status of the new Waste Discharge Requirements for the proposed ash disposal at McGuire Ranch, and why it was taken off of the January agenda. There are a number of concerns which we want to resolve before we can concur with the project.

Because the proposed ash amendment site is two miles removed from the present Little Valley site and on land on not owned by Georgia Pacific Corporation, a new report of waste discharge and filing fee (for a II-c rating, non-chapter 15 WDR) will be required prior to adoption of waste discharge requirements. Enclosed is a report of waste discharge form 200, instructions and filing fee schedule. The report of waste discharge should also contain a map of the proposed application site, seasons of application, application and incorporation measures, drainage controls, and best management practices specific to the site.

One issue still unresolved is the question about allowing direct grazing of animals on pasture growing on amended ground and the direct ingestion of amended soil during grazing. As you know, direct grazing of animals does not occur at the Little Valley Site. Dr. David Siegel of the Office of Environmental Health Hazard Assessment is looking into the question and promises an answer soon. Any information you can provide to help answer this concern would be appreciated.

You will recall that amending was originally allowed at Little Valley after consultation with the Farm Advisor as to the proper application rate and nutrient needs for the soils specific to Little Valley. This was to ensure that the amount of ash applied did not exceed the capacity of the soil to assimilate the ash and became toxic to plant growth. The report of waste discharge will require a similar evaluation of various soil parameters at McGuire Ranch. Should the Ranch soil be largely of the same soil series as Little Valley, this assessment could, at a minimum, consist of a statement from the Farm Advisor that the soil conditions are essentially the same and that the same application rate as utilized at Little Valley could be applied. At the most, a site visit by a Farm Advisor and some soil analysis will be necessary. Then the proper application rate can be determined.

The Regional Board recently adopted waste discharge requirements for expansion of the soil amendment site for Little Valley on August 22, 1991. An

Mr. Steve Petrin Page 2 January 21, 1992

alternative to prescribing site specific waste discharge requirements would be the adoption of General Waste Discharge Requirements for use of boiler ash as soil amendment. Once adopted, these requirements would allow the application of ash for soil amendment to any site which meets the requirements outlined in the general permit for soil amendment. The general permit would require compliance with CEQA by completing an environmental checklist. This will most likely consist of a negative declaration, which the discharger would need to complete. This would allow future changes in soil amendment sites to be accepted and approved in a more expedient manner. If you are interested in pursuing a general permits please let us know.

We realize that the stockpile of ash at the mill is steadily growing. However, you do have a valid permit for the Little Valley site and you will most likely have to utilize the site in the interim.

Please call if you have any questions.

Sincerely,

Mark K. Neely Associate Engineering Geologist


MKN: tam/gpashwdr

Enclosure

cc:

Mr. Jerry L. Barr, Georgia-Pacific Corporation, 90 West Redwood Avenue, Fort Bragg, CA 95437

Mr. Gerald Tice, Georgia-Pacific Corporation, P.O. Box 105603, Atlanta, GA 30348





Georgia-Pacific Corporation

90 West Redwood Avenue Fort Bragg, California 95437 Telephone (707) 964-5651

JATER QUALITY

FEB 7 92

January 30, 1992

Mr. Mark Neely Assoc. Engineering Geologist North Coast Regional Water Quality Control Board 1440 Guerneville Road Santa Rosa, CA. 95403

 DBK
 D RK

 DCJ
 D RF

 DFR
 D 88

 DAT
 D KO

 DAH
 D JS

 DSW
 D HKL

 D REPLY
 DALL STAFF

Dear Mr. Neely:

I am sending the names and address of the owners of the McGuire Ranch property.

James I. and Barbara McGuire 22501 Bald Hill Rd. Fort Bragg, CA. 95437

Please refer to Steven Petrin's letter and to the submission of the Report of Waste Discharge dated October 28, 1991. I am of the understanding that this information is needed to further process our Report of Waste Discharge.


Attached is the fees for a II-c rating, non-chapter 15 WDR.

Please call if there is any further information needed or if I can assist you in any way.

Sincerely,

Lake and ,

Larry Lake Environmental Coordinator Fort Bragg Operations





Georgia-Pacific Corporation 900 S.W. Fifth Avenue

900 S.W. Fifth Avenue Portland, Oregon 97204 Telephone (503) 222-5561 FAX (503) 221-0835

> WATER QUALITY CONTROL BOARD

February 5, 1992

FEB 10 92

Mr. Mark Neely Assoc. Engineering Geologist North Coast Regional Water Quality Control Board 1440 Guerneville Road Santa Rosa, CA 95403

DBK DRK DCJ D LR DFR D BB DSW D MKD D D REPLY DALL STAFF D FILE

Re: Grazing on Amended Areas in Little Valley

Dear Mr. Neely:

This letter is to confirm our telephone conversation of 28 January 1992 concerning cattle grazing in Little Valley. Your letter of 21 January 1992 had stated that direct grazing did not occur upon ash amended fields in Little Valley. I informed you in our conversation that this was not correct--grazing has occurred and is continuing on areas amended under permits issued prior to the current Order No. 91-121. These earlier permits contained no prohibition on grazing activities.

As you know, we are currently seeking to remove the direct grazing prohibition in the current order--extensive testing would appear to alleviate any concern on this point. Nonetheless, we have complied by allowing no grazing on lands amended under the current permit. You agreed that grazing on previously amended lands is not a violation since amending activities had occurred under no such grazing prohibition. We will continue to operate under this understanding until full resolution of the grazing issue.

Let me emphasize that we have never allowed grazing on amended areas prior to establishment of a full and stable cover crop. This prevents excess erosion or movement of amended soil due to disturbance by cattle.

Mr. Mark Neely February 5, 1992 Page 2

Thank you for your continuing attention to issues related to our soil amending activities. Please feel free to call me if you should have any questions.


Sincerely,

A. Va

Steven Petrin Manager, Environmental Engineering Building Products-Western Region

SP:cc

cc: Larry Lake, Fort Bragg Gerald Tice, Atlanta Ted Deer, Fort Bragg





Georgia-Pacific Corporation

90 West Redwood Avenue Fort Bragg, California 95437 Telephone (707) 964-5651

CONTRAL
CUNTHOL BUARD

FEB14 92

February 10, 1992

DBK ____ D AK ____ DCJ ___ D LA ____ DFR ___ D 88 ____ DRT ___ D 88 ____ DAL STAFF D FILE

Mr. Mark Neely North Coast Regional Water Quality Control Board 1440 Guerneville Road Santa Rosa, CA. 95403

Dear Mr. Neely:

Enclosed is the <u>January 1992</u> Monitoring Report for Georgia-Pacific Corporation at Fort Bragg (Little Valley), California, as per Monitoring and Reporting Program No. 91-121.

There has been no activity for the month of January at the Little Valley site.

When we resume activity we will continue to use the best management practices as we have in the past. This consists specifically of maintaining a 50 ft. set-back from stream areas and refraining from amending activities on high wind days.

If you have any questions please contact me.

Sincerely.

Larrý Lake Environmental Coordinator Fort Bragg Operations

GEORGIA-PACIFIC CORPORATION

90 W. Redwood Avenue Fort Bragg, CA. 95437 (707) 964-5651

Month_JANUARY

.

1992

			•	•	
DAY	• •	RAINFALL		PH	
4		.85		<u></u>	• •
5		1.80		<u> </u>	
6		.20			
7		. 40			
28		1.05		<u> </u>	
		· · · · · · · · · · · · · · · · · · ·			
	•	<u></u>	•		
		<u></u>			
		<u></u>	,	·	
				<u></u> ,,,,	
	•			·	
	· · · ·	· · · · · · · · · · · · · · · · · · ·		·	· .
		<u></u>		<u></u>	
					
<u></u>	,			······································	
		· · · · · · · · · · · · · · · · · · ·		<u></u>	i
<u></u>	•			<u></u>	
· <u>····································</u>					
				:	
		1			

GEORGIA-PACIFIC LITTLE VALLEY REPORT

MONTH OF JANUARY, 1992

Monitoring and Reporting Order No. 90-154, Soil Amending Project

Week of	Ash Deposite North Area		Rainfall Details
	<u> </u>		Inches
$ \begin{array}{rrrrrrrrrrrrrrrrrrrrrrrrrrrrrrrrrrrr$	0 0 0 0	Yds	.85 2.40 0 1.05
	0	3	4.30 Inches

Yds

86.02


The total number of treated acres to date =_ acres

Water Monitoring and Testing

Insufficient water flow to run tests.

Desposition

No ash deposited for the month of January 1992.



PETE WILSON, Governor

1440 GUERNEVILLE ROAD SANTA ROSA, CA 95403 (707) 576-2220

STATE OF CALIFORNIA

February 13, 1992

Mr. Steve Petrin Georgia-Pacific Corporation 900 SW 5th Avenue, 18th floor Portland, OR 97204 Mr. & Mrs. James I. & Barbara McGuire 22501 Bald Hill Road Fort Bragg, CA 95437

Dear Mr. Petrin:

Enclosed is a copy of the draft Regional Board Order No. 92-26, Waste Discharge Requirements for the Georgia-Pacific Fort Bragg Soil Amendment at McGuire Ranch. This Order will be considered by the Regional Board during its regular meeting on February 26, 1992, at the Eureka City Council Chambers. We would appreciate it if you could send us any comments you may have as soon as possible.

Please call if you have any questions.

-

Sincerely

Mark K. Neely Associate Engineering Geologist

MKN:tam/gpastrns

Enclosure

SENDER: • Complete items 1 and • Complete items 3, and • Print your name and that we can return this • Attach this form to at back if space doe not • Write "Return Reca the article number.	id 4a & b. address on the cerd to you.	reve	rse o	f this			l foll fee 1	owin):	g sei	vice	s (foi	ceive th r an ext Address	ra	, Fort tlanta,
3: Article Addressed Mr. Steve Pet Georgia-Pacii 900 SW 5th Av Portland, OR	Postmark or Date	TOTAL Postage & Fees	Return Receipt Showing to Whom, Date, and Addressee's Address	Return Receipt Showing to Whom & Date Delivered	Restricted Dalivery Fae	Special Delivery Fee	Cartified Fee	Postage	Portland, OR 97:	E C	Mr. Steve Petrin	Do not use for h (See Reverse)	Receipt for Certified M	P 989 415
5. Signature (Address 6. Signature (Agenty PS Form 3811, Octo		-57-						47	97204	e, 18th FL		Coverage Provided r International Mai	ait	462



STATE OF CALIFORNIA

1440 GUERNEVILLE ROAD SANTA ROSA, CA 95403 (707) 576-2220

February 13, 1992

NOTICE

PROPOSED WASTE DISCHARGE REQUIREMENTS

FOR

GEORGIA-PACIFIC CORPORATION FORT BRAGG SOIL AMENDMENT AND JAMES I. AND BARBARA MOGUIRE

Mendocino County

Comments or recommendations you may have concerning the proposed Order should be submitted in writing to the Regional Board by February 21, 1992. Comments received after this date cannot be given full consideration.

Benjamin D. Kor Executive Officer

Attachment

cc: SWRCB, Division of Water Quality, Attn: Archie Matthews SWRCB, Office of the Chief Counsel, Attn: Frances McChesney DFG, Sacramento


DFG, Yountville

Mendocino County Health Department, Attn: Gerald F. Davis DOHS, EMB, Santa Rosa, Attn: District Representative DWR, Central District, Sacramento, Attn: Robert Matteolí USDI, Fish and Wildlife Service, Sacramento Dept. Parks and Recreation, Sacramento, Attn: James M. Doyle

Mendocino County Planning Department, Ukiah, Attn: Ray Hall

(wdrmkn)





G.P.	Ash.
------	------

WATER QUALITY

CONTROL BOARD pERION I

FEB 27 92

DBK .

20

MFR E

DRT .

UJH ...

USW.

Ο.

ECA

088

D'N

DALLSTAFF DELE

o Ma

THREPLY

State of California

Pete Wilson, Governor

California Environmental Protection Agency

OFFICE OF ENVIRONMENTAL HEALTH HAZARD ASSESSMENT Steven A. Book, Interim Director

MEMORANDUM

TO: Mark K. Neely Associate Engineering Geologist Regional Water Quality Control Board 1440 Guerneville Road Santa Rosa, California 95403

FROM: David M. Siegel, Ph.D., Chief Hazardous Waste Toxicology Section 601 North 7th Street P. O. Box 942732 Sacramento, California 94234-7320

DATE: February 21, 1992

Risk Associated with use of Wood Ash as a Soil Amendment SUBJECT:

In response to your request, my staff and I have reviewed the data available on the analysis of polychlorinated dioxin and furan in the boiler ash from the Georgia-Pacific sawmill in Fort Bragg, and from fish samples taken from an adjacent creek. We have attempted to perform multipathway analysis to estimate potential health risks involving use of land where ash may be applied as an amendment to soils producing forage crops for cattle. The analytical data available to us are the following:

Comment

a,	LVB1-ASH	= 11.17 pg PCDD/PCDF/g	CA-TEFs were used
b.	LVA1-ASH	- 10.47 pg PCDD/PCDF/g	CA-TEFs were used
c.	GP JAR #5	= 0.05 pg PCDD/PCDF/g	CA-TEFs used, assume fish
d.	GP JAR #4	= 0.07 pg pcdd/pcdp/g	CA-TEFs used, assume fish
е,	LV-209 Soil	- 5.3 pg 2,3,7,8-TCDF/g 66.0 pg Total TCDF/g	Cover letter is missing No information on individual conc. of non-2,3,7,8-TCDFs to derive CA-TEFs.
£.	Average Ash	Conc - (LVA1-ASH + LVB1-AS	H)/2

 $= 10.8 \times 10^{-9} \text{ mg }_{PCDD/PCDF/g}$

601 North 7th Street • P.O. Box 942732 • Sacramento, CA 94234-7320 • (916) 324-7572

Printed on recycled page





Mark Neely Page 2 February 21, 1992

The above information is only sufficient to do a generic risk assessment. We do not have information on the actual way the ash has been or will be used so we can perform a specific multipathway analysis and evaluate the health risks from the actual use patterns. For example, we know the PCDD/PCDF content of the ash, but we do not know the proportion of ash mixed with soil. A rancher with ash-amended soil and his/her cattle would primarily be exposed to soil containing ash, rather than the ash itself.

In order to do some rough estimations of risk, we had to make some assumptions about exposures that might result from some typical activities involving the ash. For example, we assumed that the ash was mixed with soil in a ratio of 1:10, so the PCDD/PCDF concentration in soil is:

Average Soil Conc

 $\begin{array}{rcl} - & \text{Average Ash Conc (10.8 x 10^{-9} mg_{PCDD/PCDF}/g)/ 10} \\ - & 10.8 x 10^{-10} mg_{PCDD/PCDF}/g soil \end{array}$

Additional information that would be necessary to refine estimates of risk for specific scenarios includes, but is not limited to:

How often the ash would be applied to the soil. If the ash is applied annually, there may be an accumulation in the soil over time because of the long environmental half-life of dioxins.

The method used to apply the ash to the soil.

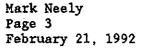
The type of ranching operation that is conducted on the treated soil. Are the cattle raised for commercial meat production, for a dairy operation, or for a family farm setting?

The length of time the cattle spend on the treated pasture land.

The amount of meat or dairy product from the cattle that a person will be consuming. Will these products be just a small portion of the persons diet or will they be a major part of the meat and dairy products consumed by the individual?

In the absence of this type of information, we have made some generic assumptions to estimate exposures and the potential risk. The general scenario we chose to use was one where the ash was used on pasture land that would be used for commercial meat and dairy production. However, we also chose to assume that the rancher's primary source of meat and milk comes from cattle raised on these pastures and that the rancher eats fish from streams running through these pastures (See Appendix A). In addition, we examined the potential risk to an individual born to a female who had been exposed to the dioxins and furans through her work and food as described in the general scenario (See Appendix B).





Some of the important assumptions made include:

The exposure is continuous for a person's entire lifetime of 70 years.

The soil levels and therefore the exposure levels stay constant over the entire period.

The cattle are continually raised on ash-amended pasture land.

The primary source of beef and milk consumed by the individual is from cattle raised on ash-amended pastures.

The infant is born to a woman who has been exposed from early life.

The inhalation pathway was not an important source of exposure.

The exposure guideline values appropriate for these scenarios and likely human activity patterns which would result in exposure to the ash-amended soil were taken from the following sources:

- Risk Assessment Guidelines prepared by the AB 2588 Risk Assessment Committee of the California Air Pollution Control Officers Association (CAPCOA), July 1991;
- South Coast Air Quality Management District's Multi-Pathway Health Risk Assessment Input Parameters Guidance Document prepared by Clement Associates, 1988;
- 3) EPA, Exposure Factors Handbook, July 1989;
- 4) EPA, Risk Assessment Guidance for Superfund, Volume I, Human Health Evaluation Manual (Part A), Interim Final, December 1989;
- 5) Kissel, John C. and David R. McAvoy. Reevaluation of the Dermal Bioavailability of 2,3,7,8-TCDD in Soil. Hazardous Waste & Hazardous Materials 6(3): 231, 1989.

In this assessment, we have only examined the potential excess lifetime cancer risk from the exposure. This was done because it was felt that the likely exposures would not be high enough to cause any non-carcinogenic adverse health effects. The results of the assessment indicate that the ash-amended soil would present a small excess cancer risk under the assumptions that were used. For the rancher, the estimated individual excess lifetime cancer risk is 5.2×10^{-6} (See Appendix A). That is less than one extra case of cancer for every 100,000 exposed people. The infant would have an estimated





Mark Neely Page 4 February 21, 1992

additional excess individual lifetime cancer risk of 3.4×10^{-6} (See Appendix B).

It should be remembered that these risks are very likely overestimations of the actual risks. First, the potency value used in this assessment for dioxins was developed using health protective assumptions which are utilized to estimate the upper 95 percent confidence limit of the likely potency. Secondly, many of the exposure assumptions are likely overestimations of what the actual exposures will be. These assumptions include many of those listed above in this memo.

However, it should also be kept in mind that the assumptions chosen for this assessment were generic in nature because we did not have specific information. If the ash is added often to the same soil, the level of dioxins and furans would likely increase and therefore the exposure would increase. If any planned use of the ash or the meat or dairy products produced on the ash-amended pasture differ from our assumptions in a way that exposure would increase, these activities should be carefully evaluated.

In conclusion, we find that under our exposure assumptions there will be a small if any increase cancer risk from using the ash as a soil amendment.

If you have any questions, please call me or Julio Salinas at (916) 324-2829.

Attachments

cc: Frank Palmer Julio Salinas Susan Knadle



David M. Siegel, Ph.D. Page 5 February 21, 1992

APPENDIX A

SCENARIO 1.

This scenario assumes that ash containing dioxins and furans (CDD/CDF) is applied to land used for growing forage crops. Farmers working in the field would be directly exposed via contact of skin with soil, and inadvertent ingestion of soil contaminating food products. In addition, there would be indirect exposure to CDD/CDFs via ingestion of beef meat and consumption of cow's milk from animals raised in the ash-amended land. In addition, the scenario assumes that farmers are exposed via consumption of fish from a nearby creek which had been contaminated with CDD/CDF.

1.1 Concentration of Dioxins and Furans in Amended Soil.

Results of analysis of the various chlorinated dibenzo-p-dioxins and dibenzofurans (Enseco reports dated June 25, 1990 and July 5, 1990) were converted to 2,3,7,8-TCDD Equivalents (TCDD Equiv.) using California Toxicity Equivalence Factors (CA-TEFs).

Samples of ash labeled LVA1-ash and LVB1-ash, showed levels of 10.47 and 11.17 pg TCDD Equiv./g ash respectively. This results in an average of 10.8 pg TCDD Equiv./g of ash, or 10.8 x 10^{-9} mg TCDD Equiv./g ash.

Assuming that ash is applied to the soil and mixed in a ratio 1:10, then the average concentration of TCDD Equivalents in soil is 1/10 of the concentration in ash, that is,

 $C_{soil} = 1.08 \times 10^{-9} \text{ mg TCDD Equiv./g soil}$

1.2 Estimate of Cancer Risk to Adult Farmers from Dermal Exposure to Soil Amended with Ash Containing Dioxins and Furans.

The lifetime daily dose following exposure of the skin to soil is given by the expression:

 $Dose_{dermal} = C_{soil} \times SS \times m \times bd \times ED / BW$

where:

Csoil	- 1.08x10 ⁻⁹ mg TCDD Equiv./g soil
SS	- exposed skin surface area; it is assumed that head, arms, and
	forearms are exposed, or 3270 cm ² of skin surface area.
m	= mass of soil adhering to skin = 0.5 mg/cm ² -day, or 5×10^{-4}
	g/cm ² -d (DHS, 1987)
bđ	- dermal absorption factor for of dioxins and furans - 0.02
	(CAPCOA, July 1991)



David M. Siegel, Ph.D. Page 6 February 21, 1992

> - Exposure duration as fraction of lifetime exposure ED $= 18h/24hr \times 5d/7d \times 32wk/52 wk \times 70y/70y = 0.33$ This assumes contact with soil for 18 h/d (1 shower per day), work for 5 days a week, 30 weeks a year (other 22 weeks no actual work in the field). BW = reference adult human body weight, 70 kg Replacing these values in the above equation for dermal exposure, $Dose_{dermal} = 1.08 \times 10^{-9} \times 3270 \times 5 \times 10^{-4} \times 0.02 \times 0.33/70$ - 1.66 x 10⁻¹³ mg TCDD Equiv./kg-day The potential lifetime carcinogenic risk associated with dermal exposure is: RISK_{dermal} - Dosed x Potency Factor for TCDD Equiv. - 1.66x10⁻¹³ mg/kg-day x 133,000 (mg/kg-day)⁻¹ $= 2.24 \times 10^{-8}$ Estimate of Human Carcinogenic Risk Associated with Inadvertent Dust Ingestion During Farming Operations. The dose of CDD/CDFs ingested during inadvertent intake of contaminated dust is:

DOSE_{ingsoil} = C_{soil} x bp x IR x EF/BW

where:

C_{soil} = 1.08x10⁻⁹ mg TCDD Equiv./g soil bp = bioavailability of CDD/CDFs from soil = 7% IR = Inadvertent soil ingestion rate = 100 mg/d = 0.100 g/d EF = fraction of lifetime exposure = 5d/7d x 32wk/52wk x 40y/70y = 0.251 BW = 70 kg

Replacing in the above equation,

DOSE_{scil} = 1.08x10⁻⁹ x 0.07 x 0.100 x 0.251/70 = 2.71x10⁻¹⁴ mg TCDD Equiv./kg-d

1.3

David M. Siegel, Ph.D. Page 7 February 21, 1992

The associated carcinogenic risk is estimated as:

Risk_{ingsoil} = DOSE_{soil} x Potency Factor for TCDD Equiv. = 2.71x10⁻¹⁴ x 133,000 = 3.6 x 10⁻⁹

1.4. Estimate of human carcinogenic risk associated with consumption of beef meat from cattle raised in land with soil contaminated with dioxins and furans.

Assume that the inhalation dose and the drinking water dose of CDD/CDFs are negligible in cattle.

1.4.1. Dose of CDD/CDFs in cattle from ingestion of forage

DOSEgrazing = %G [Plant uptake + Plant deposition] x FI

where:

%G = Percent diet provided by grazing = 90%
Plant deposition= 0, since it is assumed that all the CDD/CDFs
are originated from the ash, not from atmospheric
deposition
FI = Feed intake rate in cattle = 8,000 grams/day

Plant uptake is estimated from the expression:

PU - Csoil x Btf

where:

Btf - soil-to-plant transfer coefficient for CDD/CDFs, = 0.0002
replacing,
PU = 1.08x10⁻⁹ x 0.0002
- 2.16x10⁻¹³ mg TCDD Equiv./g soil

Hence, replacing in the above equation,

 $\frac{\text{DOSE}_{\text{grazing}}}{-1.56 \times 10^{-9}} = 0.90 [2.16 \times 10^{-13} + 0] \times 8000}{-1.56 \times 10^{-9}} \text{ mg TCDD Equiv./day}$

1.4.3. Dose to Cattle Through Ingestion of Soil Contaminated with Dioxin and Furans.

The amount of soil cattle ingest while foraging, is:

DOSE_{soil} = [(1-%G) x %Sf x FI + % G x % Sp x FI] x C_{soil} x bp



David M. Siegel, Ph.D. Page 8 February 21, 1992

where:

% G = Percent Diet from grazing = 90% % Sf = Soil ingested as percentage of feed = 1% % Sp = Soil ingested as percentage of pasture = 5% FI = feed intake rate in cattle = 8000 g/d bp = bioavailability of CDD/CDFs from soil = 7% C_{soil} = 1.08 x 10⁻⁹ mg TCDD Equiv. /g soil

Replacing in the above equation,

 $DOSE_{soil} = [(1-0.9) \times 0.01 \times 8000 + 0.9 \times 0.05 \times 8000] \times 1.08 \times 10^{-9} \times 0.07$ = 2.78 x 10⁻⁸ mg TCDD Equiv./day

1.4.4. Concentration of Dioxins and Furans in Beef Meat.

The concentration of CDD./CDFs in beef meat is given by:

Cbeef = [DOSEinhelation + DOSEwater + DOSEgrazing + DOSEsoil] + Fi

where:

DOSE_{inhalation} = 0 DOSE_{water} = 0 DOSE_{grazing} = 1.56x10⁻⁹ mg TCDD Equiv./d DOSE_{soil} = 2.78x10⁻⁸ mg TCDD Equiv./d Fi = Feed-to-Meat Transfer Coefficient = 0.4 day/kg (CAPCOA, 1991)

Replacing in the above equation,

 $C_{\text{beef}} = [0 + 0 + 1.56 \times 10^{-9} + 2.78 \times 10^{-8}] \times 0.4$ = 1.17 x 10⁻⁸ mg TCDD Equiv./kg meat

1.4.5. Dose of Dioxin and Furans to Humans Through Meat Consumption From Cattle Raised on Ash-amended Soils.

```
DOSEbeef = Cbeef x BI / BW

where:

Cbeef = 1.17x10<sup>-8</sup> mg TCDD Equiv./kg meat

BI = Beef meat intake = 0.166 kg/day for 19+ years of age for

locally grown and consumed beef meat (SCAQMD, 1988)

BW = 70 kg

Replacing,

DOSEbeef = 1.17x10<sup>-8</sup> x 0.166 / 70

= 2.77x10<sup>-11</sup> mg TCDD Equiv./kg-d
```

David M. Siegel, Ph.D. Page 9 February 21, 1992

Hence the carcinogenic risk associated with beef consumption is:

Risk_{beef} = DOSE_{beef} x Potency Factor for TCDD Equiv. = $2.77 \times 10^{-11} \times 133,000$ = 3.7×10^{-6}

- 1.5. Carcinogenic Risk Through Consumption of Cow's Milk Contaminated with Dioxins and Furans.
- 1.5.1. Concentration of Dioxins and Furans in Milk of Cattle Which Graze on Ash-amended Soils.

Cmilk = [DOSEinh. + DOSEwater + DOSEgrazing + DOSEsoil] x Fi

where:

 $DOSE_{water}$ and $DOSE_{inh.}$ are both negligible; this assumes that water and air are not contaminated with CDD/CDFs.

Fi - Feed-to-milk transfer factor - 4.10×10^{-2} d/kg ((SCAQMD, 1988 CAPCOA, July 1991).

Assuming density - 1.00, this is equivalent to 4×10^{-2} days/kg

Replacing in the above equation,

 $\begin{array}{rcl} \text{DOSE}_{\text{grazing}} &=& 1.56 \times 10^{-9} \text{ mg TCDD Equiv./d} \\ \text{DOSE}_{\text{soil}} &=& 2.78 \times 10^{-8} \text{ mg TCDD Equiv./d} \end{array}$

 $C_{\text{milk}} = [0 + 0 + 1.56 \times 10^{-9} + 2.78 \times 10^{-8} + 0] \times 4.0 \times 10^{-2}$ = 1.17 x 10⁻⁹ mg TCDD Equiv./kg

1.5.2. Dose of Dioxins and Furans to Humans Through Consumption of Milk.

 $DOSE_{milk} = C_{milk} \times Im / BW$

where:

Cmilk - 1.17x10⁻⁹ mg TCDD Equiv./kg
 Im - Human milk consumption rate, 0.33 L/d; this is a value for locally produced and consumed milk products, for 19+ years of age range.
 BW - Average human body weight, 70 kg

Replacing in the above equation,

 $DOSE_{milk} = 1.17 \times 10^{-9} \times 0.33 / 70$ = 5.5 \text{sl0}^{-12} mg TCDD Equiv./kg-d David M. Siegel, Ph.D. Page 10 February 21, 1992

Carcinogenic risk associated with lifelong milk intake is:

RISK_{milk} = DOSE_{milk} x Potency Factor for TCDD Equiv. = $5.5 \times 10^{-12} \times 133,000$ = 7.3×10^{-7}

1.6. Carcinogenic risk through fish consumption.

According to the ENSECO report (July 5, 1990), the concentration of CDD/CDFs in samples of fish from a nearby creek, once transformed to TCDD Equivalents, were 0.07 pg/g (Jar #4), and 0.05 pg/g (Jar #5). This is equivalent to an average concentration of 0.06×10^{-6} ug TCDD/g fish tissue, or 0.06×10^{-9} mg TCDD Equiv./g fish.

Hence, the dose of TCDD Equiv. in humans through fish consumption is:

 $DOSE_{fish} = C_{fish} \times FIR / BW$

where:

 $C_{\text{fish}} = 0.06 \times 10^{-9} \text{ mg TCDD Equiv./g fish}$

 FIR - Fish ingestion rate - 6.5 g/d; this value is recommended by EPA Exposure Factors Handbook, 1989, for average per capita, non-marine, fresh water fish consumption rate.
 BW - 70 kg human

Replacing these values in the above equation,

DOSE_{fish} = $0.06 \times 10^{-9} \times 6.5 / 70$ = 5.6×10^{-12} mg TCDD Equiv./kg-d

The associated carcinogenic risk is:

RISK_{fish} = DOSE_{fish} x Potency Factor = $5.6 \times 10^{-12} \times 133,000$ = 7.4×10^{-7} David M. Siegel, Ph.D. Page 11 February 21, 1992

SUMMARY OF EXPOSURE PATHWAYS:

Exposure pathway Lifetime cancer risk $= 2.2 \times 10^{-8}$ RISK_{dermal} 1.2 Dermal exposure with soil 1.3 Inadvertent soil ingestion $= 3.6 \times 10^{-9}$ RISKingsoil 1.4 Beef consumption -3.7×10^{-6} RISKbaef 1.5 Cow's milk consumption RISKmilk $= 7.3 \times 10^{-7}$ $= 7.4 \times 10^{-7}$ 1.6 Fish consumption RISKcish

ORAL

- 5.2x10⁻⁶

David M. Siegel, Ph.D. Page 12 February 21, 1992

Appendix B

SCENARIO 2.

Exposure and Lifetime Cancer Risk to Individuals First Exposed to Dioxins and Furans from Breast Milk of Mothers who Consume Meat and Milk Containing Dioxins (SCAQMD)

The concentration of CDD/CDFs in maternal milk is:

 $C_{\text{mothermilk}} = E_{\text{mi}} \times t_{1/2} \times f1 \times f3/(f2 \times 0.693)$

where:

•
 Emi - Average daily maternal intake from all routes (See Scenarios 1.2 through 1.6) Dermal + Soil ingestion + Ingestion of Meat + Milk ingestion + Fish consumption 1.66x10⁻¹³ + 2.71x10⁻¹⁴ + 2.77x10⁻¹¹ + 5.5x10⁻¹² + 5.6x10⁻¹²
- 3.9x10 ⁻²¹ mg TCDD Equiv./kg-d
$t_{1/2}$ = Half-life of dioxin in the body = 2,117 days
$f_1 = $ of chemical partitioning into fat = 0.9
$f_2 = $ of mother's total weight that is fat = 0.33
$f_3 = $ of breast milk that is fat = 0.04
Replacing in the equation above,
C _{mothermilk} = 3.9x10 ⁻¹¹ x 2117 x 0.9 x 0.04 / 0.33 x 0.693 = 1.30x10 ⁻⁸ mg TCDD Equiv./kg
The dose of CDD/CDFs received by the infant is:
$DOSE_{infant} = C_{mothermilk} \times DER_m / BW_n$
where:
Cmothermilk= 1.30x10^8 mg TCDD Equiv./kgDERm= Daily Breast Milk Ingestion Rate = 0.9 kg milk/dayBWn= Average Body Weight of infant = 6.5 kg
Replacing in the above equation,
DOSE _{infant} = 1.30x10 ⁻⁸ x 0.9 / 6.5 = 1.8 x 10 ⁻⁹ mg TCDD Equiv./kg-d


David M. Siegel, Ph.D. Page 13 February 21, 1992

> The estimated risk associated with maternal milk intake is: $Risk_{mothermilk} = DOSE_{newborn} \times Potency Factor \times EY / Lifetime$ where:

EY = 1 year of maternal lactation Lifetime = 70 years

Replacing in the above equation,

RISK_{mothermilk} = $1.6 \times 10^{-10} \times 133,000 \times 1 / 70$ = 3.4×10^{-6}



STATE OF CALIFORNIA

CALIFORNIA REGIONAL WATER QUALITY CONTROL BOARD-

440 GUERNEVILLE ROAD SANTA ROSA, CA 95403 (707) 576-2220



PETE WILSON, Governor

G.P Aisin

February 24, 1992

Mr. Larry Lake Georgia-Pacific Corporation 90 W. Redwood Avenue Fort Bragg, CA 95437

Dear Larry:


As we discussed on the phone, Georgia-Pacific submitted an \$800.00 check last July for the permit fee for the Little Valley site. We notified you that the check had been submitted too early, and it was agreed between G-P and our staff at that time that we would hold on to the check until the invoice arrived this year, at which time we would forward the check to the State Board in Sacramento. As you know, you have since received the invoice, but the fee has since been increased to \$900.00. The best way for us to handle this, and the preferred choice of the State Board, would be for us to destroy the earlier check and have you submit a new one for the total amount. Please let me know if this causes you a significant problem.

Sincerely,

MAK.M.

Mark K. Neely Associate Engineering Geologist

MKN:tam/gpfeelt





Georgia-Pacific Corporation 900 S.W. Fifth Avenue

900 S.W. Fifth Avenue Portland, Oregon 97204 Telephone (503) 222-5561 FAX (503) 221-0835

WATER QUALITY

FEB 26 92

25 February 1992

Mr. Frank Reichmuth Senior Water Resource Control Engineer North Coast Regional Water Quality Control Board 1440 Guerneville Road Santa Rosa, CA 95401

RE: <u>Ash Health Risk Assessment</u>

Dear Mr. Reichmuth:

Thank you for discussing the risk analysis conducted on soil amending use of our ash by Dr. David Siegel of the Office of Environmental Health Hazard Assessment (OEHHA). As per your request, we are providing this letter to comment upon whether the assumptions used by Dr. Siegel are adequately health protective.

Upon review of the assumptions used by OEHHA, it is clear to us that the assessment considerably overstates the potential risk. Thus, from a health protective standpoint, we can fully support Dr. Siegel's conclusion that "...there will be a small if any increase [sic] cancer risk from using the ash as a soil amendment" (our emphasis).

Dr. Siegel's assumption of a 10:1 mixing ratio is adequate to protect health. Based upon the actual application rate and depth, an approximate actual mixing rate is closer to 14:1. A review of the assumptions used at other stages in the analysis consistently show that they are extremely health protective and overstate risk (e.g., there are no fish or milk exposure pathways, farmer is not tending crops or plowing, there is no plant uptake, OEHHS did not use I-TEFs/89, etc.). Taken either individually or separately, this all points to the fact that the assessment is extremely protective of health in its assumptions. Thus, we can confirm that the assessment's conclusion that there is minimal or no risk is fully supported.

🗆 BK	CI RK
OFR fr	G 88
	🗆 КО
	تابع
ISW	DWEN
	REPLY
TT ALL STAFF	Z FILE



Mr. Frank Reichmuth February 25, 1992 Page 2

If you should have any further questions, please feel free to call me.

Sincerely,


STEVEN PETRIN Manager Environmental Engineering Western Building Products

cc: Gerald Tice/Atlanta J. Tice/Washington D.C. Larry Lake/Fort Bragg

WATER QUALITY

FEB 26 92

🗖 ВК 🚊	CI RK
DCJ	🗖 LR
	[] 88
	C1 K0
CI'H	[]JS
USW.	🖬
α	DREPLY
	STAFF DIFILE



STATE OF CALIFORNIA

SANTA ROSA, CA 95403 (707) 576-2220

March 4, 1992

NOTICE OF ADOPTION

OF

WASTE DISCHARGE REQUIREMENTS

FOR

GEORGIA-PACIFIC CORPORATION AND JAMES I. AND BARBARA MOGUIRE SOIL AMENDMENT

Mendocino County

Waste Discharge Requirements for the above named discharger were adopted by the California Regional Water Quality Control Board, North Coast Region on February 26, 1992. The Order was adopted with minor changes.

Benjamin D. Kor Executive Officer


cc: SWRCB, Division of Water Quality, Attn: Archie Matthews DFG, Sacramento DFG, Yountville Mendocino County Health Department, Attn: Gerald F. Davis DOHS, EMB, Santa Rosa, Attn: District Representative DWR, Central District, Sacramento, Attn: Robert Matteoli USDI, Fish and Wildlife Service Service, Sacramento Dept. Parks and Recreation, Sacramento, Attn: James M. Doyle Mendocino County Planning Department, Ukiah, Attn: Ray Hall EPA, San Francisco, Water Management Division, Mail Code W-4/5

(mkm92-26)





WILSON,



STATE OF CALIFORNIA

CALIFORNIA REGIONAL WATER QUALITY CONTROL BOARD-NORTH COAST REGION



PETE WILSON, Governor

NTA ROSA, CA 95403 (707) 576-2220

March 4, 1992

James and Barbara McGuire 22501 Bald Hill Road Fort Bragg, CA 95437

Dear Mr. & Mrs. McGuire:

Enclosed is a copy of Waste Discharge Requirements Order No. 92-26 for Georgia-Pacific Corporation and James I. and Barbara McGuire Soil Amendment, as adopted by the Regional Board on February 26, 1992.

As you are aware, the proper ash amending rate has not yet been developed. Until such time as Georgia-Pacific determines the optimum ratio of ash to soil and the Regional Board staff concurs, there shall be no amending of ash at the site and only stockpiling activities can occur. The monitoring and reporting program will be issued after you identify the initial stockpiling and amending sites and Regional Board staff has the opportunity to inspect the site.

If you have any questions, please call Mark Neely at this office.

Sincerely,

Benjamin D. Kor Executive Officer

MKN · tam /a abmat--

SENDER: • Complete iter • Print your name that we can refu • Attach this for back if space do • Write "Return	PS Form 380	verse	of t	his fo	क्रमा इ		t ollow se):	ing :	wish servic	to tes (recei or a	ve tra	
the article number 3. Article Addn James & Berton 22501 Ball Fort Brage	Postmark or Date	TOTAL Postage & Fees	Return Receipt Showing to Whom, Date, and Addressee's Address	Return Receipt Showing to Whom & Date Delivered	Restricted Delivery Fee	Special Delivery Faa	Certified Fee	Postage		Street and No. 22501 Bald Hill	Sent to James & Barbar	No Insurance Co Do not use for H (See Reverse)	5Th 696 d
5. Signature (Add 6. Signature (Agend) PS Form 3811, Came		\$						\$	-	11 Road	ra McGuire	Or Mail Coverage Provided International Mail	- BOS



90 West Redwood Avenue Fort Bragg, California 95437 Telephone (707) 964-5651

WATER QUALITY CONTROL BOARD

MAR 19 92

 BK
 DRK

 DCI
 DRK

 March 10, 1992

 MAR

 DRFR
 DBB

 DRT
 DKD

 DJH
 DJS

 DSW
 DREPLY

 DRLISTAFF
 DFILE

Mr. Mark Neely North Coast Regional Water Quality Control Board 1440 Guerneville Road Santa Rosa, CA. 95403

Dear Mr. Neely:

Enclosed is the <u>February 1992</u> Monitoring Report for Georgia-Pacific Corporation at Fort Bragg (Little Valley), California, as per Monitoring and Reporting Program No. 91-121.

There has been no activity for the month of February at the Little Valley site.

As you are aware due to the resent acquisition of the permit issued by the Board for the McGuire Ranch, we have no current plans to use the Little Valley site for use of storage or amending but, if we resume activity we will continue to use the best management practices as we have in the past. This consists specifically of maintaining a 50 ft. set-back from stream areas and refraining from amending activities on high wind days.

If you have any questions please contact me.

Sincerely,

Larry Lake Environmental Coordinator Fort Bragg Operations

GEORGIA-PACIFIC CORPORATION

90 W. Redwood Avenue Fort Bragg, CA. 95437 (707) 964-5651

Month February 1992

DAY		RAINFALL		PH
1		1.00		
10		1.10	_	
11		1.00	-	- <u></u>
12		1.30	<u> </u>	
13		. 55		······································
14		1.05		<u>-</u>
15		1,00	-	· · · · · · · · · · · · · · · · · · ·
16		. 90	-	<u> </u>
17	·	.15		
18		. 45	-	A
19		. 45	_	
20		1.30	-	
21		. 45	-	
22		. 20	-	
			-	- <u></u>
			-	
				·
		<u> </u>		,,,,,
			• • • •	
		,		·
		·····		<u> </u>
	· · · · ·			•

GEORGIA-PACIFIC LITTLE VALLEY REPORT MONTH OF FEBRUARY 1992

Monitoring and Reporting Order No. 90-154, Soil Amending Project


Week of	Ash Deposited North Area	Rainfall Details
<u> </u>	3	Inches
$\begin{array}{rrrrrrrrrrrrrrrrrrrrrrrrrrrrrrrrrrrr$	0 Yds 0 0 0 0	1.00 00 6.00 3.90 00
	0 3 Yds	10.90 Inches

The total number of treated acres to date = <u>86.02</u> acres.

DATE	2-20-92	2-20-92	2-20-92	2-20-92	2-20-92
TESTS	SAMPLE #5	SAMPLE #6	SAMPLE #7	SAMPLE #8	SAMPLE #9
рH	6.6	6.7	7.0	6.9	6.6
TSS	11 mg/l	13 mg/l	10 mg/1	7 mg/l	28 mg/l
COD	21 mg/1	21 mg/l	21 mg/l	20 mg/l	26 mg/l

Water Monitoring and Tests

Deposition No ash deposited for the month of February 1992.



STATE OF CALIFORNIA

CALIFORNIA REGIONAL WATER QUALITY CONTROL BOARD-ORTH COAST REGION O GUERNEVILLE ROAD SANTA ROSA, CA 95403 (707) 576-2220



March 12, 1992

Mr. Larry Lake Georgia-Pacific Corporation 90 West Redwood Avenue Fort Bragg, CA 95437

Dear Larry:

As we discussed on the telephone this morning, I am returning to you check number 904164, dated July 12,1991, that was sent in error to us for payment of annual fees on the Little Valley Soil Amendment site. We are still processing the paperwork to reclassify the site from Chapter 15 to non-Chapter 15, so you may receive a notice of delinquency from the State Board. If you do, briefly explain the situation in a letter and we will handle the rest.

Sincerely,

Mark K. Neely Associate Engineering Geologist

Enclosure



APR 1 4 92

April 10, 1992

Mr. Mark Neely North Coast Regional Water Quality Control Board 5550 Skylane Boulevard, Suite A Santa Rosa, CA. 95403

 DBK
 D RK

 DCJ
 D LR

 DFR
 D BR

 DRT
 D RK

 DJH
 D JS

 DSW
 D REPLY

 DALL STAFF
 D FILE

Dear Mr. Neely,

Enclosed is the <u>March 1992</u> Monitoring Report for Georgia-Pacific Corporation at Fort Bragg (Little Valley) California, as per our Monitoring and Reporting Program No. 91-121,

There has been no activity for the month of March at the Little Valley site.

When we resume activity we will continue to use the Best Management Practices as we have in the past. This consists specifically of maintaining a 50 ft. set-back from stream areas and refraining from amending activities on high wind days.

If you have any questions, please contact me at 965-5651 Ext. 450

Sincerely,

Larry L. Lake Environmental Coordinator Fort Bragg Operations

GEORGIA-PACIFIC CORPORATION

90 W. Redwood Avenue Fort Bragg, CA. 95437 (707) 964-5651

Month	MARCH 1992			
DAY		RAINFALL		
1		. 45		D DREPLY
2		.25		- DALLSTAFF D FILE
5		. 90		
6	1.	. 20		
14		.70		
15		2.00		· · · · · · · · · · · · · · · · · · ·
16		. 30		<u></u>
24		. 20		
30		. 55		
-			,	
-				
<u></u>				
-			•	
<u> </u>				
	-			
<u></u>		<u>. </u>		<u></u>
<u></u>				

WATER QUALITY CONTROL BOARD

APR 1 4 92

GEORGIA-PACIFIC LITTLE VALLEY REPORT

MONTH OF MARCH 1992

WATER QUALITY CONTROL BOARD

APR 14 92

Week of		Ash Depo North		Rain AIT DB
$\begin{array}{rrrrrrrrrrrrrrrrrrrrrrrrrrrrrrrrrrrr$. •	0 0 0 0	3 Yđs	1. Story meh S 70 OREPLY 2. STOALL STAFF DI FILE . 20 . 55
• •		0		5.55 Inches

The total number of treated acres to date = <u>86.02</u> acres

Water Monitoring and Testing

Tests ran the previous month.

Desposition

No ash deposited for the month of March 1992.



90 West Redwood Avenue Fort Bragg, California 95437 Telephone (707) 964-5651 WATER QUALITY CONTROL BOARD

May 8, 1992

Mr. Mark Neely North Coast Regional Water Quality Control Board 5550 Skylane Boulevard, Suite A Santa Rosa, CA. 95403 MAY 1 4 92

DBX ____ DAX ____ DCJ ___ DLR ____ DFR ___ D88 DRT ___ DK0 <u>K-5</u>/18/92 DJH ____ DJS ____ DSW ___ DJS ____ DSW ___ DREPLY DALL STAFF D FILE

Dear Mr. Neely:

Enclosed is the <u>April 1992</u> Monitoring Report for Georgia-Pacific Corporation at Fort Bragg (Little Valley) California, as per our Monitoring and Reporting Program No. 91-121.

There has been no activity for the month of April at the Little Valley site.

When we resume activity we will continue to use the Best Management Practices as we have in the past. This consists specifically of maintaining a 50 ft. set-back from stream areas and refraining from amending activities on high winds days.

If you have any questions, please contact me at 964-5651.

Sincerely,

Zary L. Late

Larry L. Lake Environmental Coordinator Fort Bragg Operations

GEORGIA-PACIFIC CORPORATION

90 W. Redwood Avenue Fort Bragg, CA. 95437 (707) 964-5651

Month APRIL 1992

DAY	RAINFALL	• · ·	PH
15	.10		
16	.05		
17	1.10		<u> </u>
30	. 45		
<u></u>			- <u>-</u>
	<u></u>		<u> </u>
	<u> </u>		
	i	. •	
	<u> </u>		······
	- <u></u>		
	*********************************	,	
<u></u>		. *	·····
<u></u>		×	
		. •	
			·
<u></u>			
· · · · · · · · ·			
·			· · <u> </u>

GEORGIA-PACIFIC LITTLE VALLEY REPORT

MONTH OF APRIL 1992

Monitoring and Reporting Order No. 90-154, Soil Amending Project

Week of	Ash Deposited North Area	Rainfall Details
$ \begin{array}{rrrrrrrrrrrrrrrrrrrrrrrrrrrrrrrrrrrr$	0 3 0 Yds 0 0	0 Inches 0 1.25 0 .45
	0 3 Yds	1.70 Inches


The	total	number	of	treated	acres	to	date	≈_	86.02	acres
-----	-------	--------	----	---------	-------	----	------	----	-------	-------

Water Monitoring and Testing

Insufficcient water flow to run tests.

Desposition

No ash deposited for the month of April 1992.





Georgia Pacific Corporation 900 S.W. Fifth Avenue

900 S.W. Fifth Avenue Portland, Oregon 97204 Telephone (503) 222-5561 FAX (503) 221-0835 VATER UUALITY CONTROL BOARD

O6K ___

D'H

DSW___

BER FC DBB

ORT ____ OKO

DAIL STAFF DEFILE

11 June 1992

JUN15 92

_ 🗆 າຣ

_ YA<u>MK)</u> _ DREPLY

SWRCB Accounting Office Attn: AFBS P.O. Box 100 Sacramento, CA 95812-0100

RE: <u>Permit Fees for North Coast Board Order 91-121</u>

Dear SWRCB Staff:

Nortion on our part at this time

Attached is a copy of a "Past Due Invoice" that was sent to our corporate headquarters in Atlanta. The invoice indicates that insufficient payment was received for our ash soil amending project in the Fort Bragg area, North Coast Board permit No. 91-121.

This invoice is incorrect. The amending activities were previously and erroneously classified as Chapter 15 (formerly Subchapter 15) activities, but Georgia-Pacific brought this to the attention of Board staff. Staff agreed that Georgia-Pacific's amending activities are exempt from Chapter 15 under the provisions of 23 CCR 2511(f), and they inform us that a "Form X" was submitted to the SWRCB to reclassify the activity as "non-Chapter 15".

Consequently, our previous payment of \$900 for a Non-Chapter 15 discharge is the legally correct submission and is payment in full. Please correct your records in this regards. If you should have any questions, you may contact Mr. Mark Neely at the North Coast Regional Board, (707) 576-2689.

Sincerely,

5ADA. INTE

STEVEN A. PETRIN Manager Environmental Engineering Building Products - Western Region

cc:

Larry Lake - Fort Bragg Gerald Tice - Atlanta Mark Neely - NCRWQCB

GEORGIA PACIFIC ENV ENG

P.02

CECHOLOGY CHANNEL

DATE: 03/25/1992

JUN - 9 1992

ENVIRONKENIAL

STATE OF CAUPORNIA

4042305678

06-10-1992 11:03

STATE WATER RESOURCES CONTROL BOARD PAUL R. SONDERSON BUILDING POI ? STREET P.O. BOK 100 BACRAMENTO, CALIFORNIA PEROL

Pete Wilson, Governor



ANNUAL FEE FOR WASTE DISCHARGER REQUIREMENTS (Required By Section 13260 of the California Water Code)

> PAST DUE INVOICE FIRST NOTICE

- AFES 00709 1 GECRGIA-PACIFIC CORPORATION Tor 133 PEACHTREE STREET, N.E. ATLANTA, GA 50303
- BOARD ORDER NO. 91-121 Re: FOR: GP-ASH SOIL AMENDMENT 90 WEST REDUCOD AVENUE FORT BRAGG, CA 95437

:1885030RHEN FACILITY ID PROGRAM TYPE :50915 DISCHARGE RATING 12 C

The above facility was assessed an Annual Waste Discharger fee on 01/22/1992. Our records indicate that the following invoice has not been paid in full and is past due.

Invoice #r 1885030RMEN9201

Totel Amount Billed:	3000.00
Less Payments Received:	900.00
Amount Past Due:	2100.00

we would appreciate your prompt attention in clearing this delinquent payment. If you have recently paid this invoice, plaase disregard this notice. Please reference the AFBS code and invoice number in all correspondence to ensure groupt and appropriate action.

If you have any questions regarding your bill, please call the Regional Board at (707)576-2220

(Cut on this line and return lower portion with your payment) AFBS CODE: 00709 <--- (PLEASE PRINT THIS NUMBER ON CHECK) INVOICE NUMBER: 1885030RHEN9201 FACILITY: GPHASH SOIL AMENDMENT 90 WEST REDWOOD AVENUE AMOUNT DUE: 2100.00 FORT BRAGG, CA 95437

HAKE CHECK PAYABLE TO: SURCE

AGENCY: GEORGIA-PACIFIC CORPORATION 133 PEACHTREE STREET, N.E. ATLANTA, GA 30303

RETURN TO: SWRCD ACCOUNTING OFFICE ATTN: AF85 P.O. BOX 100 SACRAMENTO. CA 95812-0100

(ADDRESS CORRECTION REQUESTED) FIRST NOTICE PAST DUE INVOICE

JUN 10 '92 8:04

4042305678 PAGE.002

CALIFORNIA REGIONAL WATER QUALITY CONTROL BOARD NORTH COAST REGION

Interoffice Memorandum

TO: FCR


AND STREET, STREET

April 14, 1992

FROM: MKN/MAA

SUBJECT: Delinquent fee for G-P Ft. Bragg Ash (AFBS #00709)

I erroneously classified this discharger as Class III (Sub)Chapter 15, when in fact they are specifically exempt from Chapter 15 per Section 2511(f). In addition, G-P had erroneously submitted a filing fee for WDR's last year (which was not necessary), when they should have waited for the annual fee bill. We agreed that our office would hold on to their check until the annual fee notice came. Once G-P notified me of their misclassification, we agreed that I would return their check, they would make out a new one for the correct (and lower) amount, and I would submit a Form X to Bruce Fujimoto. With the tumult from the move, I did not do this until recently. Form X has been filled out and is awaiting Ben's signature and transmittal. G-P was to have sent the check after the annual fee notice arrived.





90 West Redwood Avenue Fort Bragg, California 95437 WATER DUALDT 964-5651 CONTROL BOARD

JUN 1 8 92

June 15, 1992

Mr. Mark Neely North Coast Regional Water Quality Control Board 5550 Skylane Boulevard, Suite A Santa Rosa, CA. 95403

DRT ___ DKD K-6/24/92 ш.н.___ u.s_ □sw____□_ DREPLY CI ALL STAFF CI FILE

Dear Mr. Neely:

Enclosed is the <u>May 1992</u> Monitoring Report for Georgia-Pacific Corporation at Fort Bragg (Little Valley) California, as per our Monitoring and Reporting Program No 91-121.

There has been no activity for the month of May at the Little Valley site.

When we resume activity we will continue to use the Best Management Practices as we have in the past. This consists specifically of maintaining a 50 ft. set-back from stream areas and refraining from amending activities on high winds days.

If you have any questions, please contact me at 964-5651.

Sincerely,

Larry L. Lake Environmental Coordinator Fort Bragg Operations

GEORGIA-PACIFIC CORPORATION

90 W. Redwood Avenue Fort Bragg, CA. 95437 (707) 964-5651

Month_	<u>MAY</u>		1992

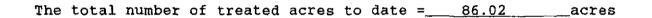
DAY		RAINFALL	PH	
<u></u>		0	_	
			<u></u>	
			·	
			······	
	• •	<u> </u>		
		,,,,		
<u>_,</u>				
			·	
			· · · · · · · · · · · · · · · · · · ·	
· · · · · · · · · · · · · · · · · · ·			·	
			<u></u>	. •
	· · · ·	<u>_</u>	· 	-
			<u> </u>	
			N**	

GEORGIA-PACIFIC LITTLE VALLEY REPORT

MONTH OF MAY 1992

Monitoring and Reporting Order No. 90-154, Soil Amending Project

Week of	Ash Deposited North Area	Rainfall Details
$ \begin{array}{r} 1 - 2 \\ 3 - 9 \\ 10 - 16 \\ 17 - 23 \\ 24 - 31 \end{array} $	0 3 0 Yds 0 0	0 Inches 0 0 0 0
	0 3 Yds	0 Inches




Water Monitoring and Testing

No tests taken in May

Desposition

No ash deposited for the month of May 1992.





90 West Redwood Avenue Fort Bragg, California 95437 Telephone 470 DUAL 1991 CONTROL BOARD

<u>92</u>

July 15, 1992

Mr. Mark Neely North Coast Regional Water Quality Control Board 5550 Skylane Boulevard, Suite A Santa Rosa, CA. 95403 DBK DRK DCJ DIR DFR DBF DRT DBF DRT DJS DSW D DREPLY DALL STAFF DFR F

Dear Mr. Neely:

Enclosed is the <u>June 1992</u> Monitoring Report for Georgia-Pacific Corporation at Fort Bragg (Little Valley) Salifornia, as per our Monitoring and Reporting Program No. 91-121.

There has been no activity for the month of June at the Little Valley site.

When we resume activity we will continue to use the Best Management Practices as we have in the past. This consists specifically of maintaining a 50 ft. set-back from stream areas and refraining from amending activities on high winds days.

If you have any questions, please contact me at 964-5651.

Sincerely,

Larry L. Lake Environmental Coordinator Fort Bragg Operations

GEORGIA-PACIFIC CORPORATION ATER QUALITY CONTROL BOARD

1992

90 W. Redwood Avenue Fort Bragg, CA. 95437 (707) 964-5651

Month JUNE

I NDE SOM

JUL 17 92

MOILTI JUNE	1354	
DAY	RAINFALL	
24	. 35	П RT Ц КО
29	. 25	
30	1.00	DALL STAFF DFILE
	· · · · · · · · · · · · · · · · · · ·	- <u></u>
	· · · · · · · · · · · · · · · · · · ·	- <u></u>
	·	· · · · · · · · · · · · · · · · · · ·
	<u></u>	
		<u></u>
		·
		· · · · · · · · · · · · · · · · · · ·
		·
	······································	
		·
_ · · · ·		
	х.	

GEORGIA-PACIFIC LITTLE VALLEY REPORT MONTH OF JUNE 1992 JUL 17 92 BK ______RK____

Monitoring and Reporting Order No. 90-154, Soil Amending Project ΠKD infalls Ash Deposited Week of North Area tail BEPLY 1 - 6 3 0 Π "Ches I ALL STAFF 7 - 13 0 Yds 14- 20 0 0 21- 27 0 .35 28- 30 0 1.25 1.60 3 Inches 0

Yds

1.00 100000


The total number of treated acres to date = <u>86.02</u> acres

Water Monitoring and Testing

No tests taken in June.

Desposition

No ash deposited for the month of June 1992.





n 90 West Redwood Avenue Fort Bragg, California 95437 WATER UHALITY7) 964-5651 CONTROL BOARD 95GION 1

August 12, 1992

Mr. Mark Neely North Coast Regional Water Quality Control Board 5550 Skylane Boulevard, Suite A Santa Rosa, CA. 95403 DBK ____ D RK ____ DCJ ___ D R ____ DFR ____ D B9 ____ DRT ___ D K0 X ____ DJH ___ DJS ____ DSW ___ D ____ D ALL STAFF D FILE

AUG 1 3 92

Dear Mr. Neely:

Enclosed is the <u>July 1992</u> Monitoring Report for Georgia-Pacific Corporation at Fort Bragg (Little Valley) California, as per our Monitoring and Reporting Program No. 91-121.

There has been no activity for the month of July at the Little Valley site.

When we resume activity we will continue to use the Best Management Practices as we have in the past. This consists specifically of maintaining a 50 ft. set-back from stream areas and refraining from amending activities on high winds days.

If you have any questions, please contact me at 964-5651.

Sincerely,

any

Larry L. Lake Environmental Coordinator Fort Bragg Operations

GEORGIA-PACIFIC CORPORATION

90 W. Redwood Avenue Fort Bragg, CA. 95437 (707) 964-5651

Month July 1992

DAY		RAINFALL	PH
	· · ·	0	- <u></u>
			····-
		······	
<u> </u>			
. 		·	
······			<u></u>
			- <u></u>
		<u> </u>	······
		· · · · · · · · · · · · · · · · · · ·	
<u></u>			
		·	
			 <u> </u>
<u> </u>		<u></u>	<u></u>
		<u> </u>	<u> </u>
			·
<u> </u>			·
·			·····
		······	
			. <u></u>

MONTH OF JULY 1992

Monitoring and Reporting Order No. 90-154, Soil Amending Project

Week of	Ash Deposited North Area		Rainfall Details
$ \begin{array}{r} 1 & -4 \\ 5 & -11 \\ 12 & -18 \\ 19 & -25 \\ 26 & -31 \\ \end{array} $	0 3 0 0 0 0	Yds	0 Inches 0 0 0 0

0 3 Yds

0 Inches

The total number of treated acres to date = <u>86.02</u> acres

Water Monitoring and Testing

Insufficcient water flow to run tests.

Desposition

No ash deposited for the month of July 1992.



Georgia-Pacific Corporation

90 West Redwood Avenue Fort Bragg, California 95437 Telephone (707) 964-5651

ATER QUALITY Telephone (707) 964-5651 CONTROL BOARD

ST21 92

September 16, 1992

Mr. Mark Neely North Coast Regional Water Quality Control Board 5550 Skylane Boulevard, Suite A Santa Rosa, CA. 95403 $\begin{array}{c} \Box BX _ & \Box FX _ \\ \Box CJ _ & & & & & \\ \Box CJ _ & & & & & \\ \Box FR _ & & & & & \\ \Box FR _ & & & & \\ \Box FR _ & & & & \\ \Box KD _ & & & \\ \Box JH _ & & & \\ \Box JS _ & & \\ \Box SW _ & & \\ \Box SW _ & & \\ \Box SW _ & & \\ \Box REPLY \\ \Box ALL STAFF \Box FILE \end{array}$

Dear Mr. Neely:

Enclosed is the <u>August 1992</u> Monitoring Report for Georgia-Pacific Corporation at Fort Bragg (Little Valley) California, as per our Monitoring and Reporting Program No. 91-121.

There has been no activity for the month of August at the Little Valley site.

When we resume activity we will continue to use the Best Management Practices as we have in the past. This consists specifically of maintaining a 50 ft. set-back from stream areas and refraining from amending activities on high winds days.

If you have any questions, please contact me at 964-5651.

Sincerely,

Larry L. Lake Environmental Coordinator Fort Bragg Operations

GEORGIA-PACIFIC CORPORATION

90 W. Redwood Avenue Fort Bragg, CA. 95437 (707) 964-5651

Month<u>August 1992</u>

DAY		RAINFALL		PH
- <u></u> .		0		·
				·
· · · · · · · · · · · · · · · · · · ·				
·· <u>···································</u>				
				·
- <u></u>				
	• · · ·		1. A.	
		<u> </u>		
		· · · · · · · · · · · · · · · · · · ·	· · · ·	
······				
		<u></u>		
		·	•	
<u> </u>	· · · · · · · · · · · · · · · · · · ·			
				· · · · · · · · · · · · · · · · · · ·
		·,		<u> </u>

MONTH OF AUGUST 1992

Monitoring and Reporting Order No. 90-154, Soil Amending Project

Week of	Ash Deposited North Area	Rainfall Details
$ \begin{array}{r} 0 & -1 \\ 2 & -8 \\ 9 & -15 \\ 16 & -22 \\ 23 & -30 \end{array} $	0 3 0 Yds 0 0 0	0 Inches 0 0 0 0 0
· .		

0 3 Yds 0 Inches

The total number of treated acres to date = <u>86.02</u> acres

Water Monitoring and Testing

CATER QUALITY

Insufficcient water flow to run tests.

SII 21 92

□вк	
يني لΩ	<u></u> LR
DFR	TI 88
CI AT	ш КD
п н 🕂	🗆 JS
CI SW	D
0	CREPLY
CI ALL STAFF	FILE

Desposition

No ash deposited for the month of August 1992.



Georgia-Pacific Corporation

90 West Redwood Avenue Fort Bragg, Californía 95437 Telephone (707)⁵964-5651

CONTROL BOARD

0071992

October 15, 1992

Mr. Mark Neely North Coast Regional Water Quality Control Board 5550 Skylane Boulevard, Suite A Santa Rosa, CA. 95403 $\begin{array}{c} \Box BK _ \Box BK _ \\ \Box CJ _ \Box LR _ \\ \Box FR _ \Box BB / \\ \Box RT _ \Box KD _ \\ \Box SW _ \\ \Box SW _ \\ \Box SW _ \\ \Box REPLY \\ \Box ALL STAFF \Box FILE \end{array}$

Dear Mr. Neely:

Enclosed is the <u>September 1992</u> Monitoring Report for Georgia-Pacific Corporation at Fort Bragg (Little Valley) California, as per our Monitoring and Reporting Program No. 91-121.

There has been no activity for the month of September at the Little Valley site.

When we resume activity we will continue to use the Best Management Practices as we have in the past. This consists specifically of maintaining a 50 ft. set-back from stream areas and refraining from amending activities on high winds days.

If you have any questions, please contact me at 964-5651.

Sincerely,

. Latu and.

Larry L. Lake Environmental Coordinator Fort Bragg Operations

GEORGIA-PACIFIC CORPORATION

90 W. Redwood Avenue Fort Bragg, CA. 95437 (707) 964-5651

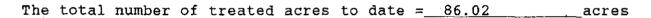
Month September 1992

DAY		RAINFALL		PH
	-	0	•	· · · · · · · · · · · · · · · · · · ·
		ng, ng ang ang ang ang ang ang ang ang ang		90.9.10.10.10.10.10.10.10.10.10.10.10.10.10.
4				999994
12	•	Address of the second	· · · · · · · · · · · · · · · · · · ·	
		y and a second	-	
	" "	taka ayaa ahaa ahaa ahaa ahaa ahaa ahaa a	٣	
and the second sec	• .		-	and a state of the
		<u>`</u>	-	
appage Mederer canadappe e ca observe			-	
and a spinor of the spinor of				······
TRACINI & CONTRACTOR			-	
giggidamanan € (Aning Mahamata bata)	`	αταπό το προγοριατικό το τη	, -	
November 22 Contracting of the Contraction of th		a faire a <u>an an a</u>		
<u>а (Пр. 19 афият и подр. 6). Алабата.</u>		a aga an an		nan da Marina Manana Angara da Manana - Kanana anta Maka e na - 1988 (
ali anna an an ann an ann an ann an ann an		and a second		
All and a start of the second second		Handrevent of providence problemation A Alassan - 1991	A.	
			-	· ·
		• • • • • • • • • • • • • • • • • • •		-
wermaker vor et engemen kink vo				
				1
				•

MONTH OF SEPTEMBER 1992

Monitoring and Reporting Order No. 90-154, Soil Amending Project

Week of	Ash Deposited North Area	Rainfall Details
$ \begin{array}{rrrrrrrrrrrrrrrrrrrrrrrrrrrrrrrrrrrr$	0 3 0 Yds 0 0	0 Inches 0 0 0 0
	0 3 Yds	0 Inches




Water Monitoring and Testing

Insufficcient water flow to run tests.

Desposition

No ash deposited for the month of September 1992.





Georgia-Pacific Corporation 90 West Redwood Avenue

90 West Redwood Avenue Fort Bragg, California 95437 Telebane (707) 064 5651

ATER QUALITY Telephone (707) 964-3631 ONTROL BOARD

N. 71792

November 13, 1992

Mr. Mark Neely North Coast Regional Water Quality Control Board 5550 Skylane Boulevard, Suite A Santa Rosa, CA. 95403 $\Box BK _ \Box RK _ \Box CJ = \Box RK _ \Box CJ = \Box RK _ \Box CJ = \Box RK _ \Box CKB _ \Box CJ = \Box RT _ \Box CKB _ \Box CJ = \Box RT _ \Box CKB _ \Box CJ = \Box RF = \Box RF = \Box RF = DRF =$

Dear Mr. Neely:

Enclosed is the <u>October 1992</u> Monitoring Report for Georgia-Pacific Corporation at Fort Bragg (Little Valley) California, as per our Monitoring and Reporting Program No 91-121

There has been no activity for the month of October at the Little Valley site.

When we resume activity we will continue to use the Best Management Practices as we have in the past. This consists specifically of maintaining a 50 ft. set-back from stream areas and refraining from amending activities on high winds days.

If you have any questions, please contact me at 964-5651.

Sincerely; añ

Larry L. Lake Environmental Coordinator Fort Bragg Operations

GEORGIA-PACIFIC CORPORATION

90 W. Redwood Avenue Fort Bragg, CA. 95437 (707) 964-5651

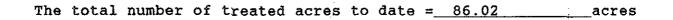
Month October 1992

DAY RAINFALL PH 20 1.05 21 .22 22 .59 ļ

MONTH OF OCTOBER 1992

Monitoring and Reporting Order No. 90-154, Soil Amending Project

Week of	Ash Deposited North Area	Rainfall Details
$ \begin{array}{rrrrrrrrrrrrrrrrrrrrrrrrrrrrrrrrrrrr$	0 3 0 Yds 0 0 0	0 Inches 0 0 1.86 0
:	0 3 Yds	1.86 Inches




1

Water Monitoring and Testing

Insufficcient water flow to run tests.

Desposition

No ash deposited for the month of October 1992.





Georgia-Pacific Corporation 790 West Redwood Avenue Fort Bragg, California 95437 CONTROL BOARD elephone (707) 964-5651 REGION 1

DEC 16 92

December 10, 1992

Mr. Mark Neely North Coast Regional Water Quality Control Board 5550 Skylane Boulevard, Suite A Santa Rosa, CA. 95403 $\Box BK _ \Box RK _ \Box CJ = \Box LR _ \Box LR _ \Box FR (\Box D BB = \Box D BB = \Box D H = \Box JS = \Box JH = \Box JS = \Box JF = \Box JS = \Box J$

Dear Mr. Neely:

Enclosed is the <u>November 1992</u> Monitoring Report for Georgia-Pacific Corporation at Fort Bragg (Little Valley) California, as per our Monitoring and Reporting Program No. 91-121.

There has been no activity for the month of November at the Little Valley site.

When we resume activity we will continue to use the Best Management Practices as we have in the past. This consists specifically of maintaining a 50 ft. set-back from stream areas and refraining from amending activities on high winds days.

If you have any questions, please contact me at 964-5651.

Sincerely,

Larry L. Lake Environmental Coordinator Fort Bragg Operations

GEORGIA-PACIFIC CORPORATION

90 W. Redwood Avenue Fort Bragg, CA. 95437 (707) 964-5651

DAY	•	RAINFALL		PH
1		.15		
2		. 20		
17		. 25		<u> </u>
19		. 20		
21		. 30		
<u></u>				
		i		
·				
			-	
<u> </u>				
; <u></u> ,				
<u></u>				
	· ,			
<u> </u>		·		
				· · · · · · · · · · · · · · · · · · ·
				ii
	· · · · ·			· ·

.

MONTH OF NOVEMBER 1992

Monitoring and Reporting Order No. 90-154, Soil Amending Project

Week of	A	sh Deposi North Ai		Rainf all Details
$ \begin{array}{rrrrrrrrrrrrrrrrrrrrrrrrrrrrrrrrrrrr$		0 0 0 0	3 Yds	.35 Inches 0 .75 0 0
		.0	3 Yds	1.10 Inches



Water Monitoring and Testing

Insufficcient water flow to run tests.

Desposition

No ash deposited for the month of November 1992.





90 West Redwood Avenue Fort Bragg, California 95437 Telephone (707) 964-5651

FEB 5 92

February 3, 1992

Mr. Mark Neely Assoc. Engineering Geologist North Coast Regional Water Quality Control Board 1440 Guerneville Road Santa Rosa, CA. 95403

o XX OLR. EJ/R 088 D KD CAT Ð.H.C **D**JS DSW. DИ DREPLY DALL STAFF DIFILE

Dear Mr. Neely:

As you are aware, our onsite storage of our flyash has created potential problems of ash being carried into the township. During the spring we have prevailing northwest winds that could create a big problem with the local community. Also we are faced with a logistical problem of keeping material clear of the pond in the area that the material is being stored.

Out of necessity we have chosen what we feel is an environmentally safe alternatively offsite location to temporarily store our flyash. This area will only be used to stockpile for the winter months or until the pending permit to the McGuire Ranch property becomes available. This area is well protected from the winds and has no streams in the area that could be affected.

Attached is an area map noting the location of the temporary storage area.

We would appreciate your review of this issue and request that we be allowed to use this area for the above stated purpose.

Sincerely, . Lake ang.

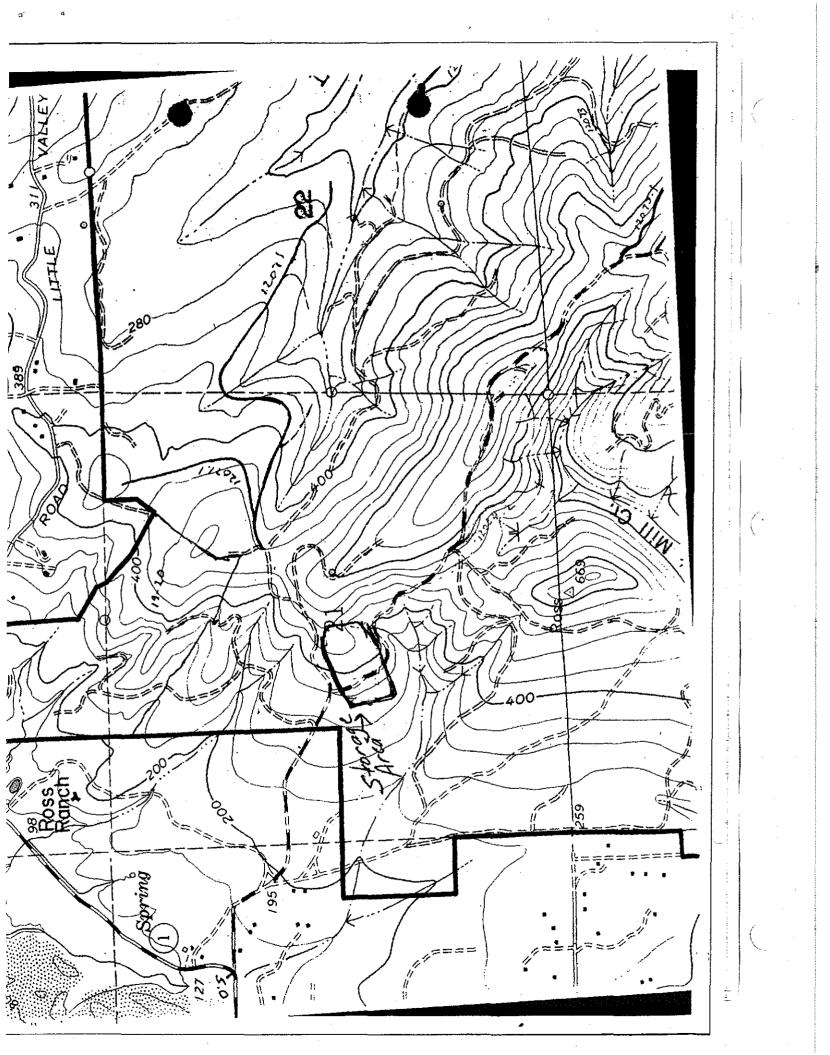
Larry Lake Environmental Coordinator Fort Bragg Operations

CERTIFICATION STATEMENT

I certify that ash stockpiled in the area identified in this application for revision to our permitted storage areas shall be managed in accordance with applicable Best Management Requirements Practices outlined in the Boards Waste Discharge Requirements Order No. 91-121. This specifically includes Findings 2a and Specifications 1,2, and 7 of the Order.

Signature concer himas Title

<u>7_4-97</u> Date





Georgia-Pacific Corporation 90 West Redwood Avenue




ATER QUALITY Fort Bragg, California 95437 Telephone (707) 964-5651 CONTROL BOARD CCION I

1 N 2 0 '93

January 15, 1993

Mr. Mark Neely North Coast Regional Water Quality Control Board 5550 Skylane Boulevard, Suite A Santa Rosa, CA. 95403



Dear Mr. Neely:

Enclosed is the <u>December 1992</u> Monitoring Report for Georgia-Pacific Corporation at Fort Bragg (Little Valley) California, as per our Monitoring and Reporting Program No. 91-121.

There has been no activity for the month of December at the Little Valley site.

When we resume activity we will continue to use the Best Management Practices as we have in the past. This consists specifically of maintaining a 50 ft. set-back from stream areas and refraining from amending activities on high winds days.

If you have any questions, please contact me at 964-5651.

Sincerely, any L. Lake

Larry L. Lake Environmental Coordinator Fort Bragg Operations



Georgia-Pacific Corporation 90 West Redwood Avenue




MATER QUALITY Fort Bragg, California 95437 CONTROL BOARD

_____<u>I'N 2 0 '93</u>

January 15, 1993

Mr. Mark Neely North Coast Regional Water Quality Control Board 5550 Skylane Boulevard, Suite A Santa Rosa, CA. 95403



Dear Mr. Neely:

Enclosed is the <u>December 1992</u> Monitoring Report for Georgia-Pacific Corporation at Fort Bragg (Little Valley) California, as per our Monitoring and Reporting Program No. 91-121.

There has been no activity for the month of December at the Little Valley site.

When we resume activity we will continue to use the Best Management Practices as we have in the past. This consists specifically of maintaining a 50 ft. set-back from stream areas and refraining from amending activities on high winds days.

If you have any questions, please contact me at 964-5651.

Sincerely,

any I.

Larry L. Lake Environmental Coordinator Fort Bragg Operations

GEORGIA-PACIFIC CORPORATION

90 W. Redwood Avenue Fort Bragg, CA. 95437 (707) 964-5651

Month December 1992

DAY		RAINFALL		PH
2		. 45	-	· · ·
3		.10	-	· · · · ·
7		1.00	•	
8		. 25	-	
9		2.05		
10		1.30	. .	
11		. 30	-	
12		. 60	,	······
17		. 20		······································
20		.25	· .	
28		.50		
29	·	. 95	· .	
30		2.20	-	····
31		1.35		
		- <u></u>		· · · · · · · ·
	•	<u> </u>		
,				
<u></u>	·	· · · · · · · · · · · · · · · · · · ·		
		·····		
<u> </u>				· · · · · · · · · · · · · · · · · · ·
				,

GEORGIA-PACIFIC CORPORATION

90 W. Redwood Avenue Fort Bragg, CA. 95437 (707) 964-5651

Month December 1992

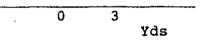
DAY		RAINFALL		PH	
2	-	. 45	-	- <u>.</u>	
3	• •	.10	.	<u> </u>	∲• `` ;
7		1.00	•		↓
8		. 25	~		· · · ·
.9		2.05			
10	· ·	1.30	_ [*]		į
11		. 30			
12		. 60			 -
17		. 20			······································
20		. 25	· · · · ·		
28		. 50			
29		. 95			
30		2.20		i	<u> </u>
31		1.35			L
	-	<u></u>			<u>. </u>
	· ·	<u> </u>			• • • •
· <u>·····</u>					
	· · · · · · · · · · · · · · · · · · ·				
	-				
<u>-</u> -	-	<u></u>		i	
				·	
		· · · · · · · · · · · · · · · · · · ·	·		, , ,

.

MONTH OF DECEMBER 1992

Monitoring and Reporting Order No. 90-154, Soil Amending Project

Week of	Ash Deposited North Area	Rainfall Details
$ \frac{1}{1} - 5 \\ 6 - 12 \\ 13 - 19 $	0 3 0 Yds 0	.55 Inches 5.50 .20
20 - 26 27 - 31	0 0	.25 5.00



11.50 Inches

The total number of treated acres to date = <u>86.02</u> acres

Water Monitoring and Testing

No samples taken the month of December.

Desposition

No ash deposited for the month of December 1992.

MONTH OF DECEMBER 1992

Monitoring and Reporting Order No. 90-154, Soil Amending Project

Week of	Ash Deposited North Area	Rainfall Details
$ \begin{array}{rrrrrrrrrrrrrrrrrrrrrrrrrrrrrrrrrrrr$	0 3 0 Yds 0 0 0	.55 Inches 5.50 .20 .25 5.00
	· ·	

3 Vdc 11.50 Inches

Yds

The	total	number	of	treated	acres	to	date	=_	86.02	 _acres

0

Water Monitoring and Testing

No samples taken the month of December.

Desposition

No ash deposited for the month of December 1992.



Georgia Pacific Corporation 90 West Redwood Avenue

Fort Bragg, California 95437-3471 Telephone (707) 964-5651

WATER QUALITY CONTROL BOARD T UNISSE

FEB1 8'93

DBK _

D'CJ

97%

DJH _

DSW

DRK.

DB

033

DKD.

DJS

21 CI 2/19/97 REPLY CHALLSTAFF D FILE

February 15, 1993

Mr. Mark Neely North Coast Regional Water Quality Control Board 5550 Skylane Boulevard, Suite A Santa Rosa, CA. 95403

Dear Mr. Neely:

Enclosed is the January 1993 Monitoring Report for Georgia-Pacific Corporation at Fort Bragg (Little Valley) California, as per our Monitoring and Reporting Program No. 91-121.

There has been no activity for the month of January at the Little Valley site.

When we resume activity we will continue to use the Best Management Practices as we have in the past. This consists specifically of maintaining a 50 ft. set-back from stream areas and refraining from amending activities on high winds days.

If you have any questions, please contact me at 964-5651.

Sincerely,

ani-

Larry L. Lake Environmental Coordinator Fort Bragg Operations



Georgia Pacific Corporation 90 West Redwood Avenue

Fort Bragg, California 95437-3471 Telephone (707) 964-5651

WATER UUALITY CONTROL BOARD SCON L

FEB1 8'93

DBK _

ISC.

1977

DRT _

口别。

DSW.

DIAL STAFF

DRK.

D18

033.

DKD.

DJS

ØИ CI 2/10/23 REPLY

D FILE

February 15, 1993

Mr. Mark Neely North Coast Regional Water Quality Control Board 5550 Skylane Boulevard, Suite A Santa Rosa, CA. 95403

Dear Mr. Neely:

Enclosed is the January 1993 Monitoring Report for Georgia-Pacific. Corporation at Fort Bragg (Little Valley) California, as per our Monitoring and Reporting Program No. 91-121.

There has been no activity for the month of January at the Little Valley site.

When we resume activity we will continue to use the Best Management Practices as we have in the past. This consists specifically of maintaining a 50 ft. set-back from stream areas and refraining from amending activities on high winds days.

If you have any questions, please contact me at 964-5651.

Sincerely,

any

Larry L. Lake Environmental Coordinator Fort Bragg Operations

MONTH OF JANUARY 1993

Monitoring and Reporting Order No. 90-154, Soil Amending Project

Week of	Ash Deposited North Area	Rainfall Details
$ \begin{array}{rrrrrrrrrrrrrrrrrrrrrrrrrrrrrrrrrrrr$	0 3 0 Yds 0 0 0	.30 Inches 1.95 3.80 4.10 0
	0 3 Yds	10.15 Inches
The total number of treat	ed acres to date = 86.02	acres

Water Monitoring and Testing

Due to no activity for the 1992 year no samples taken.

Deposition

No ash deposited for the month of January 1993.

MONTH OF JANUARY 1993

Monitoring and Reporting Order No. 90-154, Soil Amending Project

Week of	Ash Deposited North Area	Rainfall Details
$ \begin{array}{rrrrrrrrrrrrrrrrrrrrrrrrrrrrrrrrrrrr$	0 3 0 Yds 0 0 0	.30 Inches 1.95 3.80 4.10 0
· · · ·	0 3 Yđs	10.15 Inches

The total number of treated acres to date = 86.02 _____ acres

Water Monitoring and Testing

Due to no activity for the 1992 year no samples taken.

Deposition

No ash deposited for the month of January 1993.



Georgia Pacific Corporation 90 West Redwood Avenue

90 West Redwood Avenue Fort Bragge, Galifornia (95437-3471 Telephone (7867) 8648651 REGION 1

<u>□</u>k.-

回想.....

口段--

D2 _

ТРЖ--________УУЙ - . 🗆 👪

______%

 \Box

March 17, 1993

Mr. Mark Neely North Coast Regional Water Quality Control Board 5550 Skylane Boulevard, Suite A Santa Rosa, CA. 95403

Dear Mr. Neely:

Enclosed is the <u>February 1993</u> Monitoring Report for Georgia-Pacific Corporation at Fort Bragg (McGuire Ranch) California, as per our Monitoring and Reporting Program No. 92-26.

The enclosed McGuire Ranch map shows the 11.0 acres of amended area, the area to be amended next, the winter stockpiling area, and the area that the grab samples of the stormwater runoff will be taken from to be analyzed.

The total volume of ash that is either amended or stockpiled to this date is 20,570 cu./yds.

We will continue use the best management practices as we have in the past. This consists of the drainage controls and management practices outlined in Order No. 92-26 of our Waste Discharge Requirements.

If you have any questions, please contact me at 964-5651.

Sincerely,

Larry L. Lake Environmental Coordinator Fort Bragg Operations

Attachments encl.

cc: S.A. Petrin



Georgia Pacific Corporation 90 West Redwood Avenue

90 West Redwood Avenue Fort Brazen Galifernia (95437-3471 Telephone (767) 964,5651

REGION 1

ma.

口腔....

[]税___

111 死 []]

109 21 e 194

_ [] 87.

口兆

口路

 \sum

Ð

March 17, 1993

Mr. Mark Neely North Coast Regional Water Quality Control Board 5550 Skylane Boulevard, Suite A Santa Rosa, CA. 95403

Dear Mr. Neely:

Enclosed is the <u>February 1993</u> Monitoring Report for Georgia Pacific Corporation at Fort Bragg (McGuire Ranch) California, as per our Monitoring and Reporting Program No. 92-26.

The enclosed McGuire Ranch map shows the 11.0 acres of amended area, the area to be amended next, the winter stockpiling area, and the area that the grab samples of the stormwater runoff will be taken from to be analyzed.

The total volume of ash that is either amended or stockpiled to this date is 20,570 cu./yds.

We will continue use the best management practices as we have in the past. This consists of the drainage controls and management practices outlined in Order No. 92-26 of our Waste Discharge Requirements.

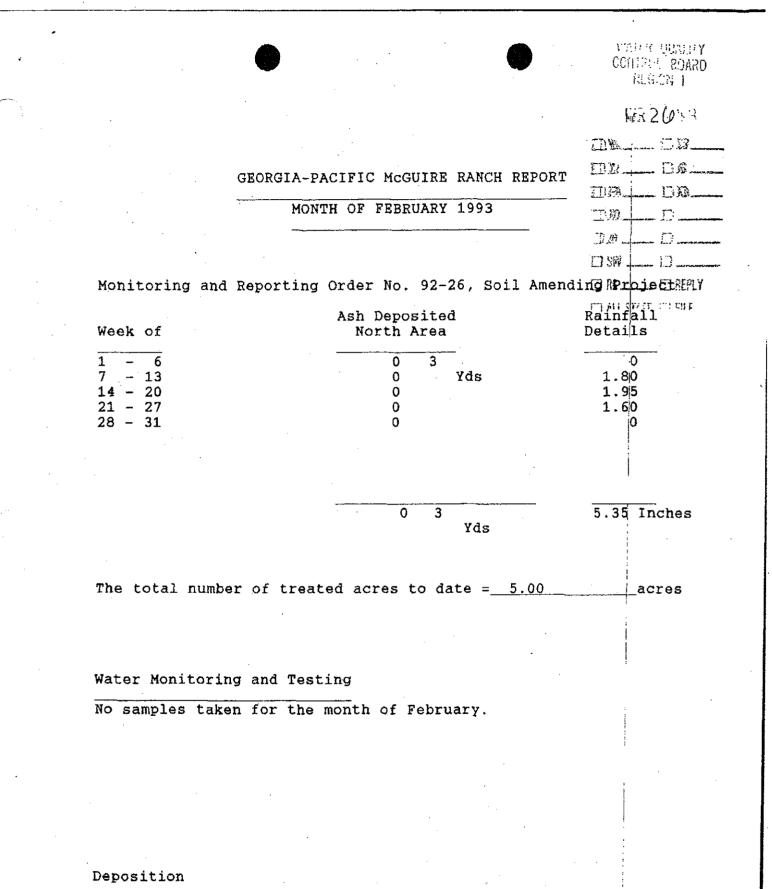
If you have any questions, please contact me at 964-5651.

Sincerely,

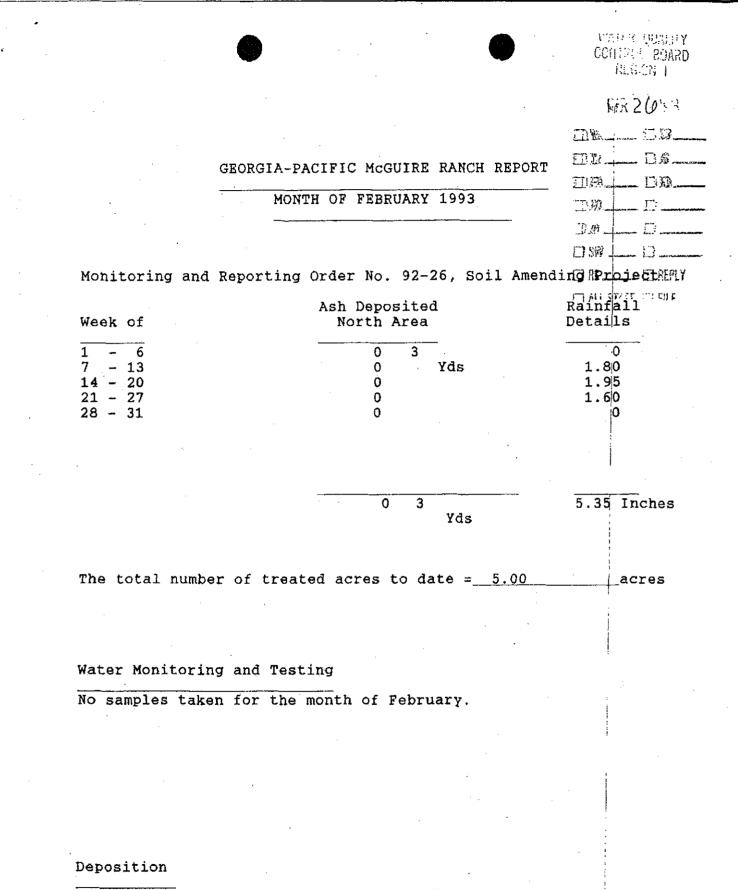
Larry L. Lake Environmental Coordinator Fort Bragg Operations

Attachments encl.

cc: S.A. Petrin



No ash deposited for the month of February 1993.



No ash deposited for the month of February 1993.

·

.

.

. .

. .

90 W. Redwood Avenue Fort Bragg, CA. 95437 (707) 964-5651

Month	FEBRUARY 1993			<i>.</i>	
DAY		RAINFALL		PH	
1		1.05		<u> </u>	
4		. 20	•		<u> </u>
8		. 20			• <u></u>
9		.10			
17		1.00			
18		. 40			
19		. 20		i	
21		. 20			
24		. 90			
		<u></u>	4		
					-
		· · · · · · · · · · · · · · · · · · ·			
·					
	·				
<u> </u>					.
		<u></u>			
		<u> </u>			
		· · · · · · · · · · · · · · · · · · ·			
 1 .		· · · · · · · · · · · · · · · · · · ·			
		<u> </u>		•	

90 W. Redwood Avenue Fort Bragg, CA. 95437 (707) 964-5651

Month	FEBRUARY 1993	`	
DAY		RAINFALL	PH
1		1.05	
4		. 20	
8		.20	
9		.10	
17		1.00	
18		. 40	
19		. 20	·····
21		.20	
24		. 90	
<u></u> .			
	•		
		· · · · · · · · · · · · · · · · · · ·	<u> </u>
		·	
· .			
<u> </u>			
			:
1			

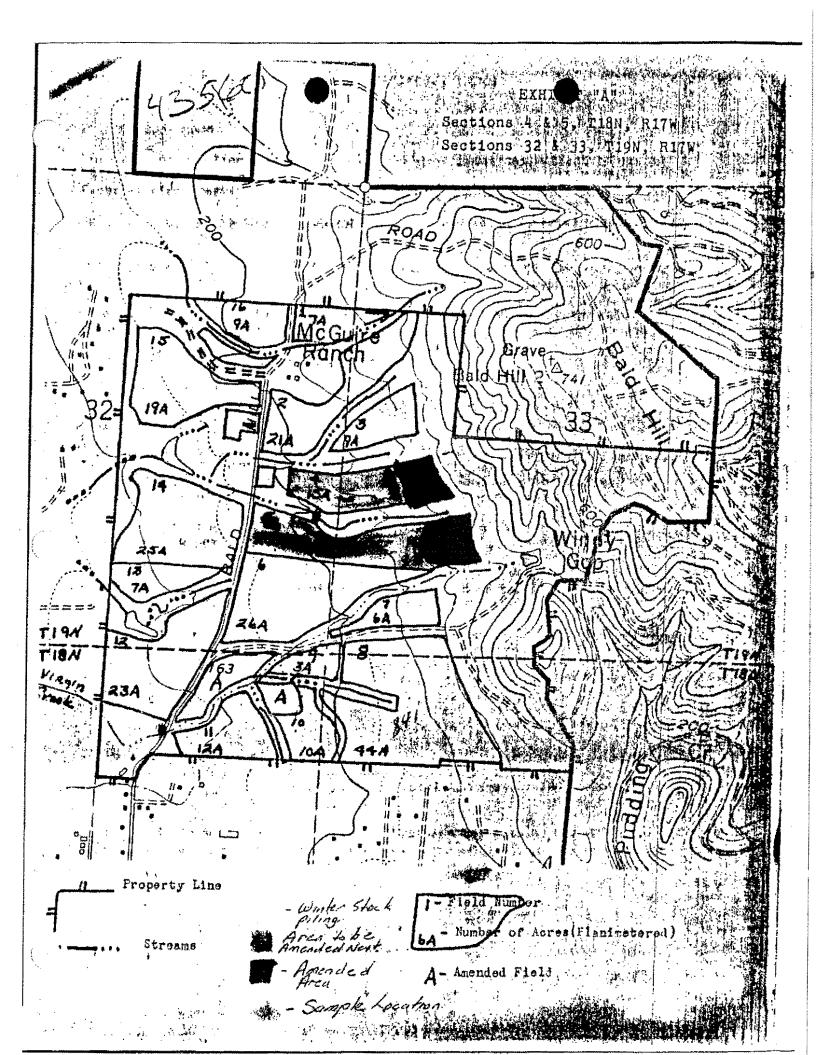
90 W. Redwood Avenue Fort Bragg, CA. 95437 (707) 964-5651

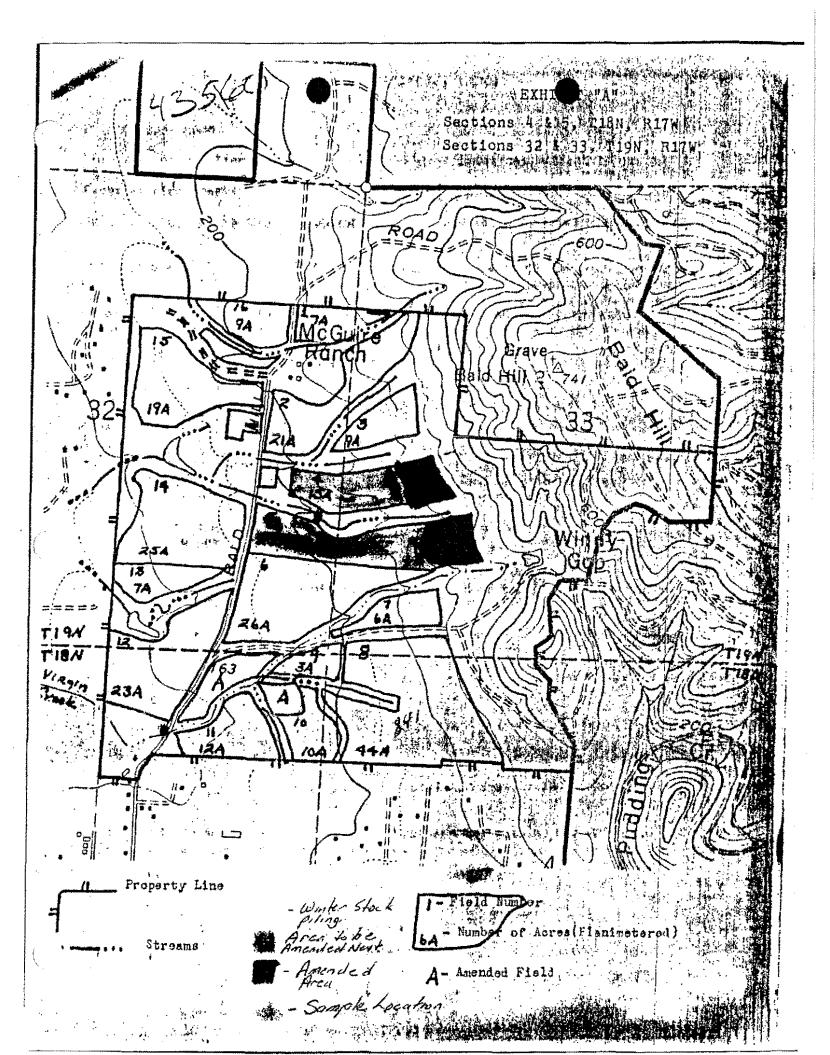
Month FEBRUARY 1993 RAINFALL PH DAY 8 .30 . . 9 .20 11 .90 12 .40 .80 18 19 .25 20 .90 21 .85 22 .75 .


90 W. Redwood Avenue Fort Bragg, CA. 95437 (707) 964-5651

Month FEBRUARY 1993

DAY		RAINFALL		PH
8		. 30	-	
9		. 20	-	
11		. 90	• .	
12		. 40	-	
18		. 80	-	· · · · · · · · · · · · · · · · · · ·
19		. 25		
20		. 90		
21		.85		·
22		. 75		
<u> </u>				
		<u></u>		
	•			
	. •			
······	•	<u></u>		
				<u>_</u>
		<u> </u>		
<u> </u>				
			,	
·				
<u></u>				· · · · · · · · · · · · · · · · · · ·
				,







GP == Prays All Dispon



Fort Bragg, California 95437-3471 Telephone (707) 964-5651 WALER QUE IY CONTROL BOARD REGION 1

March 18, 1993

Mr. Mark Neely North Coast Regional Water Quality Control Board 5550 Skylane Boulevard, Suite A Santa Rosa, CA. 95403

Dear Mr. Neely:

As you are aware, there has been no activity at the Little Valley site since October 1991. Cover crops are established in all soil amendment areas. At this time there is no future plans to use this site for stockpiling or amending of ash. Based on this, we feel there would be no added impact on water quality.

Georgia-Pacific Corporation requests that the Board review and revise the Monitoring and Reporting Program No. 91-121 for the Fort Bragg (Little Valley) site. We request that (1) one annual inspection by G.P. personnel and Board staff personnel be performed with a report of visual finding submitted to the Board, which would include any significant changes at the site.

If in the future Georgia-Pacific Corporation determines that we would want to resume activity at this sight, then a written request would be submitted to the Board prior to any activity at this site.

If you have any questions, please contact me at (707) 964-5651.

Sincerely,

Larry L. Lake

Larry L. Lake Environmental Coordinator Fort Bragg Operations

cc: S.A. Petrin J.L. Barr



GP == Progs Ach Dispon



90 West Redwood Avenue Fort Bragg, California 95437-3471 Telephone (707) 964-5651

> WATER QUE TY CONTROL BOARD REGION 1

MAR 23 '93

习得

THAT CTACE TO FILE

口即

March 18, 1993

Mr. Mark Neely North Coast Regional Water Quality Control Board 5550 Skylane Boulevard, Suite A Santa Rosa, CA. 95403

Dear Mr. Neely:

As you are aware, there has been no activity at the Little Valley site since October 1991. Cover crops are established in all soil amendment areas. At this time there is no future plans to use this site for stockpiling or amending of ash. Based on this, we feel there would be no added impact on water quality.

Georgia-Pacific Corporation requests that the Board review and revise the Monitoring and Reporting Program No. 91-121 for the Fort Bragg (Little Valley) site. We request that (1) one annual inspection by G.P. personnel and Board staff personnel be performed with a report of visual finding submitted to the Board, which would include any significant changes at the site.

If in the future Georgia-Pacific Corporation determines that we would want to resume activity at this sight, then a written request would be submitted to the Board prior to any activity at this site.

If you have any questions, please contact me at (707) 964-5651.

Sincerely,

Lang L. Lake

Larry L. Lake Environmental Coordinator Fort Bragg Operations

cc: S.A. Petrin J.L. Barr



90 West Redwood Avenue Fort Bragn Gebronia 95437-3471 Telepho CUNIROL BOARD REGION 1

APR 13 '93

April 14, 1993

Mr. Mark Neely North Coast Regional Water Quality Control Board 5550 Skylane Boulevard, Suite A Santa Rosa, CA. 95403

 Image: Image:

Dear Mr. Neely:

Enclosed is the <u>March 1993</u> Monitoring Report for Georgia-Pacific Corporation at Fort Bragg (Little Valley) California, as per our Monitoring and Reporting Program No. 91-121.

There has been no activity for the month of March at the Little Valley site.

When we resume activity we will continue to use the Best Management Practices as we have in the past. This consists specifically of maintaining a 50 ft. set-back from stream areas and refraining from amending activities on high winds days.

If you have any questions, please contact me at 964-5651.

Sincerely, any L. Lake

Larry L. Lake Environmental Coordinator Fort Bragg Operations




90 West Redwood Avenue Fort Bragn Gabfornia 95437-3471 Telepho CONTROL BUARD REGION 1



April 14, 1993

Mr. Mark Neely North Coast Regional Water Quality Control Board 5550 Skylane Boulevard, Suite A Santa Rosa, CA. 95403



Dear Mr. Neely:

Enclosed is the <u>March 1993</u> Monitoring Report for Georgia-Pacific Corporation at Fort Bragg (Little Valley) California, as per our Monitoring and Reporting Program No. 91-121.

There has been no activity for the month of March at the Little Valley site.

When we resume activity we will continue to use the Best Management Practices as we have in the past. This consists specifically of maintaining a 50 ft. set-back from stream areas and refraining from amending activities on high winds days.

If you have any questions, please contact me at 964-5651.

Sincerely. ant

Larry L. Lake Environmental Coordinator Fort Bragg Operations

GEORGIA-PACIFIC LITTLE VALLEY REPORT

MONTH OF MARCH 1993

Monitoring and Reporting Order No. 90-154, Soil Amending Project Ash Deposited Rainfall Week of North Area Details 0 3 1 - 6 .60 Inches .45 7 - 13 0 Yds 14 - 200 1.85 1.25 21 - 27 Û 28 - 310 .15 4.30 Inches 0 3 Yds The total number of treated acres to date = 86.02acres Water Monitoring and Testing Due to no activity for the 1992 year no samples taken. WAINK QUALITY CONTROL BOARD **REGION** 1 APR 19 '93 Deposition No ash deposited for the month of March 1993. _ 🗆 REPLY

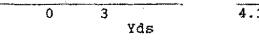
TALL STACE FI FILF

GEORGIA-PACIFIC LITTLE VALLEY REPORT

MONTH OF MARCH 1993

Monitoring and Reporting Order No. 90-154, Soil Amending Project

Week of	Ash Deposited North Area	Rainfall Details
$ \begin{array}{rrrrrrrrrrrrrrrrrrrrrrrrrrrrrrrrrrrr$	0 3 0 Yds 0 0 0	.60 Inches .45 1.85 1.25 .15



4.30 Inches

The total number of treated acres to date = 86.02 acres

Water Monitoring and Testing

Due to no activity for the 1992 year no samples taken.

WATER QUALITY CONTROL BOARD REGKON 1

APR 19 '93
🗆 SW 🔔 🖸 💷
TH ALL STACE THE FILE

Deposition

No ash deposited for the month of March 1993.

90 W. Redwood Avenue Fort Bragg, CA. 95437 (707) 964-5651

Month March 1993 ΡH RAINFALL DAY 2 .40 3 .20 10 .30 Т 13 .15 15 .25 1.05 18 19 .80 23 .20 24 1.05 28 .15 WATER QUALITY CONTROL BOARD REGION 1 APR 19 '93 🗆 RT .___ D. - [] SW ___ Ð. 🖵 🖸 REPLY

T ALL STAFF T FUF

90 W. Redwood Avenue Fort Bragg, CA. 95437 (707) 964-5651

Month<u>March 1993</u>

DAY		RAINFALL		PH
2		. 40		
3		.20	- -	·
10		. 30		
13		.15		
15		. 25		
18		1.05		
19		.80	· .	
23		. 20		
24		1.05		· · · ·
28		.15		
— <u>—</u>				
<u></u>				
···				
<u> </u>		<u> </u>		
<u> </u>	· · ·			CONTROL BOARD
<u> </u>		<u>.</u>		REGION I
				APR 19 '93
				BK D BB
<u></u>		<u>,</u>		
			,	
	-	<u> </u>		
				- [] SW []
		·	• •	ALL STAFE IT FUE
				the same state



90 West Redwood Avenue Fort Bragg, California 95437-3471 Telephone (70 WASER OUALITY CONTROL BOARD REGION 1

April 14, 1993

Mr. Mark Neely North Coast Regional Water Quality Control Board 5550 Skylane Boulevard, Suite A Santa Rosa, CA. 95403

Dear Mr. Neely:



Enclosed is the <u>March 1993</u> Monitoring Report for Georgia-Pacific Corporation at Fort Bragg (McGuire Ranch) California, as per our Monitoring and Reporting Program No. 92-26.

There has been no activity at the McGuire Ranch site for the month of March.

When resume activity at the site we will continue use the best management practices as we have in the past. This consists of the drainage controls and management practices outlined in Order No. 92-26 of our Waste Discharge Requirements.

If you have any questions, please contact me at 964-5651.

Sincerely, any L. Lake

Larry L. Lake Environmental Coordinator Fort Bragg Operations

Attachments encl.

cc: S.A. Petrin



90 West Redwood Avenue Fort Bragg, California 95437-3471 Telephone (707NASER CHALITY CONTROL BOARD REGION 1

April 14, 1993

Mr. Mark Neely North Coast Regional Water Quality Control Board 5550 Skylane Boulevard, Suite A Santa Rosa, CA. 95403

Dear Mr. Neely:

0. 口第. D D 口》 D **T** REPLY m RC . TALL CTACE TT FILE 92020

APR 1.9 193

Enclosed is the <u>March 1993</u> Monitoring Report for Georgia-Pacific Corporation at Fort Bragg (McGuire Ranch) California, as per our Monitoring and Reporting Program No. 92-26.

There has been no activity at the McGuire Ranch site for the month of March.

When resume activity at the site we will continue use the best management practices as we have in the past. This consists of the drainage controls and management practices outlined in Order No. 92-26 of our Waste Discharge Requirements.

If you have any questions, please contact me at 964-5651.

Sincerely, Lang Z. Lah

Larry L. Lake Environmental Coordinator Fort Bragg Operations

Attachments encl.

cc: S.A. Petrin

GEORGIA-PACIFIC MCGUIRE RANCH REPORT

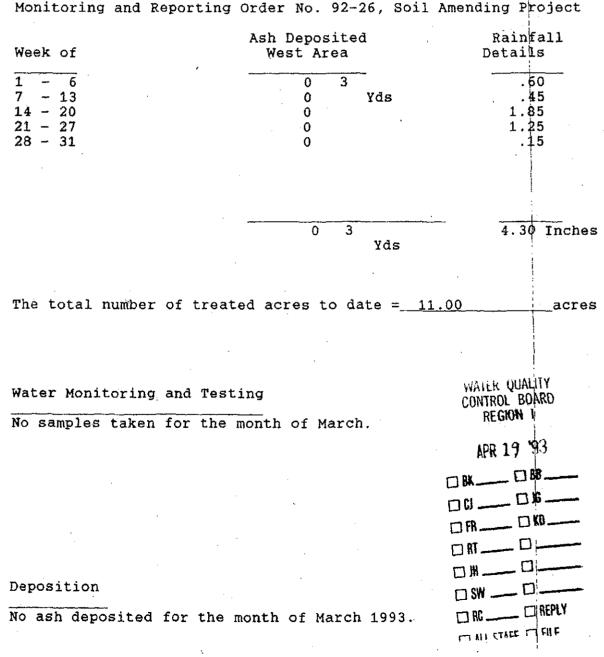
MONTH OF MARCH 1993

Rainfall Ash Deposited Week of West Area Details 0 3 .60 1 6 ----7 - 13 .45 0 Yds 14 - 200 1.85 21 - 27 0 1.25 28 - 31 0 .15 4.30 Inches 0 3 Yds The total number of treated acres to date = 11.00 ___acres WATER QUALITY Water Monitoring and Testing CONTROL BOARD REGION V No samples taken for the month of March. APR 19 \$3 □ BK____ □ BK Deposition No ash deposited for the month of March 1993. FT ALL CTARE THEIF .

Monitoring and Reporting Order No. 92-26, Soil Amending Project

GEORGIA-PACIFIC MCGUIRE RANCH REPORT

MONTH OF MARCH 1993



ł

90 W. Redwood Avenue Fort Bragg, CA. 95437 (707) 964-5651

Month	MARCH 1993	•••		
DAY		RAINFALL		PH
2	•	. 40	-	· ·
3		, 20	-	·
10		. 30	-	······································
13		.15	-	
15		.25	• .	
18		1.05	-	
19		.80		
23		.20		·
24		1.05		
28		.15	· ·	
·		,,		
- <u>-</u>				
		,		······································
· ·		<u></u>	WATER CONTRO	QUALITY L BOARD
			REG	ION F
<u></u>			APR 1	9 '93
· .			D 8K	
		<u></u>	□0	
		<u></u>	□ FR	
			·	. D
			🗆 SW	
			□ RC	

90 W. Redwood Avenue Fort Bragg, CA. 95437 (707) 964-5651

Month_	MARCH 1993		
DAY		RAINFALL	PH
2	•	. 40	· · · · · · · · · · · · · · · · · · ·
3		. 20	·····
10		. 30	
13		.15	
15		. 25	
18		1.05	
19		. 80	
23		. 20	·
24		1.05	
28		.15	· · · · · · · · · · · · · · · · · · ·
<u></u>			
<u> </u>			
		<u> </u>	WATER QUALITY
<u> </u>			WATER QUALITY CONTROL BOARD REGION I
			APR 19 '93
			
			T ALL STATE T FIF



90 West Redwood Avenue Fort Bragg, California 95437-3471 Telephone (707) 964-5651

WATER QUALITY CONTROL BOARD REGION 1

MAY 20 '93

May 17, 1993

Mr. Mark Neely North Coast Regional Water Quality Control Board 5550 Skylane Boulevard, Suite A Santa Rosa, CA. 95403

Dear Mr. Neely:

Enclosed is the <u>April 1993</u> Monitoring Report for Georgia-Pacific Corporation at Fort Bragg (McGuire Ranch) California, as per our Monitoring and Reporting Program No. 92-26

During the month of April there was no amending activities, there was 3,720 cu./yds. of ash stockpiled at the designated winter stockpiling area.


We will continue use the best management practices as we have in the past. This consists of the drainage controls and management practices outlined in Order No. 92-26 of our Waste Discharge Requirements.

If you have any questions, please contact me at 964-5651.

Sincerely,

Larry L. Lake Environmental Coordinator Fort Bragg Operations

cc: S.A. Petrin P.E. Johnson





90 West Redwood Avenue Fort Bragg, California 95437-3471 Telephone (707) 964-5651

WATER QUALITY CONTROL BOARD

MAY 20 '93

May 17, 1993

Mr. Mark Neely North Coast Regional Water Quality Control Board 5550 Skylane Boulevard, Suite A Santa Rosa, CA. 95403 $\square BK \square DRK \square RK \square GKO \square FR \square DKO \square FR \square DFG <math>\checkmark 5 / 4/93$ $\square RT \square DFG <math>\checkmark 5 / 4/93$ $\square JH \square DJS \square \square SW \square \square \square \square SW \square \square \square REPLY$ $\square ALL STAFF \square FILE$ $92 - 02 \ \varphi$

Dear Mr. Neely:

Enclosed is the <u>April 1993</u> Monitoring Report for Georgia-Pacific Corporation at Fort Bragg (McGuire Ranch) California, as per our Monitoring and Reporting Program No. 92-26

During the month of April there was no amending activities, there was 3,720 cu./yds. of ash stockpiled at the designated winter stockpiling area.

We will continue use the best management practices as we have in the past. This consists of the drainage controls and management practices outlined in Order No. 92-26 of our Waste Discharge Requirements.

If you have any questions, please contact me at 964-5651.

Sincerely,

Larry L. Lake Environmental Coordinator Fort Bragg Operations

cc: S.A. Petrin P.E. Johnson

GEORGIA-PACIFIC MCGUIRE RANCH REPORT

MONTH OF APRIL 1993

Monitoring and Reporting Order No. 92-26, Soil Amending Project

Week of	Ash Deposited North Area	Rainfall Details
$ \begin{array}{rrrrrrrrrrrrrrrrrrrrrrrrrrrrrrrrrrrr$	20 3 680 Yds 1000 1280	1.05 .50 1.00 1.30
25 - 30	740	- d

3720	3	
		Vđe

3.85 Inches

16

The total number of treated acres to date = <u>11.00</u> acres

Water Monitoring and Testing

No samples taken for the month of April.

Deposition

No amending activities, only stockpiling for the month of April 1993.

GEORGIA-PACIFIC MCGUIRE RANCH REPORT

MONTH OF APRIL 1993

Monitoring and Reporting Order No. 92-26, Soil Amending Project

Week of	Ash Deposited North Area	Rainfall Details
1 - 3	20 3	1.05
4 - 10	680 Yds	. 50
11 - 17	1000	1.00
18 - 24	1280	1.30
25 - 30	740	d

3720 3

3.85 Inches

Yds

The total number of treated acres to date = <u>11.00</u> acres

Water Monitoring and Testing

No samples taken for the month of April.

Deposition

No amending activities, only stockpiling for the month of April 1993.

ъ




90 West Redwood Avenue Fort Bragg, California 95437-3471 Telephone (707) 964-5651

WATER QUALIN CONTROL BOARE BEGION 1

34 17 72

June 14, 1993

Mr. Mark Neely North Coast Regional Water Quality Control Board 5550 Skylane Boulevard, Suite A Santa Rosa, CA. 95403



Dear Mr. Neely:

Enclosed is the <u>May 1993</u> Monitoring Report for Georgia-Pacific Corporation at Fort Bragg (Little Valley) California, as per our Monitoring and Reporting Program No. 91-121.

There has been no activity for the month of March at the Little Valley site.

When we resume activity we will continue to use the Best Management Practices as we have in the past. This consists specifically of maintaining a 50 ft. set-back from stream areas and refraining from amending activities on high winds days.

If you have any questions, please contact me at 964-5651.

Sincerely,

any L. Lake

Larry L. Lake Environmental Coordinator Fort Bragg Operations



90 West Redwood Avenue Fort Bragg, California 95437-3471 Telephone (707) 964-5651

VYATER QUALIN CONTROL BOARE REGION 1

JUN 17 72

June 14, 1993

Mr. Mark Neely North Coast Regional Water Quality Control Board 5550 Skylane Boulevard, Suite A Santa Rosa, CA. 95403 $\begin{array}{c} \square BK _ \square GRX _ \square \\ \square GJ _ \square LR _ \square \\ \square FR _ \square PG _ G | 18/93 \\ \square JH _ \square JS \\ \square SW _ \square \\ \square SW _ \square \\ \square REPLY \\ \square ALL STAFF \square FILE \\ 91-121 \end{array}$

Dear Mr. Neely:

Enclosed is the <u>May 1993</u> Monitoring Report for Georgia-Pacific Corporation at Fort Bragg (Little Valley) California, as per our Monitoring and Reporting Program No. 91-121.

There has been no activity for the month of March at the Little Valley site.

When we resume activity we will continue to use the Best Management Practices as we have in the past. This consists specifically of maintaining a 50 ft. set-back from stream areas and refraining from amending activities on high winds days.

If you have any questions, please contact me at 964-5651.

Sincerely,

any L. Lake

Larry L. Lake Environmental Coordinator Fort Bragg Operations

GEORGIA-PACIFIC LITTLE VALLEY REPORT

MONTH OF MAY 1993

Monitoring and Reporting Order No. 90-154, Soil Amending Project

Week of	Ash Deposi North Ar		Rainfall Details
$ \begin{array}{r} 0 & - & 1 \\ 2 & - & 8 \\ 9 & - & 15 \\ 16 & - & 22 \\ 23 & - & 29 \\ 30 & - & 31 \end{array} $	0 0 0 0 0	3 Yds	0 Inches .70 .60 .60 3.40 1.60
· •	0	3 Yds	6.90 Inches

The total number of treated acres to date = <u>86.02</u> _____acres

Water Monitoring and Testing

Due to no activity for the 1992 year no samples taken.

Deposition

No ash deposited for the month of May 1993.

GEORGIA-PACIFIC LITTLE VALLEY REPORT

MONTH OF MAY 1993

Monitoring and Reporting Order No. 90-154, Soil Amending Project

Week of	Ash Deposited North Area	Rainfall Details
$ \begin{array}{r} 0 & - & 1 \\ 2 & - & 8 \\ 9 & - & 15 \\ 16 & - & 22 \\ 23 & - & 29 \\ 30 & - & 31 \end{array} $	0 3 0 Yds 0 0 0 0	0 Inches .70 .60 .60 3.40 1.60
	03 Yds	6.90 Inches

The total number of treated acres to date = <u>86.02</u> _____acres

Water Monitoring and Testing

Due to no activity for the 1992 year no samples taken.

Deposition

No ash deposited for the month of May 1993.

90 W. Redwood Avenue Fort Bragg, CA. 95437 (707) 964-5651

Month<u>May 1993</u>

DAY	RAINFALL		PH
3	. 50		
4	. 20		<u> </u>
11	. 30		·
14	. 30		· .
19	. 20		
20	.20		
21	 . 20		k
25	. 30		
26	1.80		·
27	. 90		·
29	. 40		
30	.60		
31	1.00		. i
<u> </u>	·		
		,	
	_ 		<u>_</u>
<u></u>	·		
··	<u> </u>		
			<u> </u>
<u> </u>	<u> </u>		******
	<u> </u>		
		•	·

שמ

90 W. Redwood Avenue Fort Bragg, CA. 95437 (707) 964-5651

Month May 1993 PH DAY RAINFALL 3 .50 4 .20 11 .30 14 .30 19 .20 20 .20 21 .20 25 .30 26 1.80 27 .90 29 .40 30 .60 31 1.00 c



90 West Redwood Avenue Fort Bragg, California 95437-3471 Telephone (707) 964 5651

WATEH WALLITS WATEH WALLITS CONTROL BOARD REGION 4

June 14, 1993

Mr. Mark Neely North Coast Regional Water Quality Control Board 5550 Skylane Boulevard, Suite A Santa Rosa, CA. 95403



Dear Mr. Neely:

Enclosed is the <u>May 1993</u> Monitoring Report for Georgia-Pacific Corporation at Fort Bragg (McGuire Ranch) California, as per our Monitoring and Reporting Program No. 92-26

During the month of May there was no amending activities, there was 3,586 cu./yds. of ash stockpiled at the designated winter stockpiling area.

We will continue use the best management practices as we have in the past. This consists of the drainage controls and management practices outlined in Order No. 92-26 of our Waste Discharge Requirements.

If you have any questions, please contact me at 964-5651.

Sincerely,

arm_

Larry L. Lake Environmental Coordinator Fort Bragg Operations



90 West Redwood Avenue Fort Bragg, California 95437-3471

Telephone (707) 964-5651 WATER LUALITY CONTROL BOARD REGION 1

June 14, 1993

Mr. Mark Neely North Coast Regional Water Quality Control Board 5550 Skylane Boulevard, Suite A Santa Rosa, CA. 95403 $\begin{array}{c} \square BK _ \square RK _ \square CJ _ \square LR _ \square \\ \square GJ _ \square LR _ \square \\ \square FR _ \square PG \hline Coll3[9.5] \\ \square JH _ \square JS \hline \square \\ \square SW _ \square \\ \square _ \square \\ \square REPLY \\ \square ALL STAFF \square FILE \\ \hline 9 2 - 02.6 \end{array}$

Dear Mr. Neely:

Enclosed is the <u>May 1993</u> Monitoring Report for Georgia-Pacific Corporation at Fort Bragg (McGuire Ranch) California, as per our Monitoring and Reporting Program No. 92-26

During the month of May there was no amending activities, there was 3,586 cu./yds. of ash stockpiled at the designated winter stockpiling area.

We will continue use the best management practices as we have in the past. This consists of the drainage controls and management practices outlined in Order No. 92-26 of our Waste Discharge Requirements.

If you have any questions, please contact me at 964-5651.

Sincerely,

am

Larry L. Lake Environmental Coordinator Fort Bragg Operations

GEORGIA-PACIFIC MCGUIRE RANCH REPORT

MONTH OF MAY 1993

Monitoring and Reporting Order No. 92-26, Soil Amending Project

Week of	Ash Deposited North Area	Rainfall Details
$ \begin{array}{rrrrrrrrrrrrrrrrrrrrrrrrrrrrrrrrrrrr$	0 3 2600 Yds 986 0 0 0	0 .70 .60 .60 3.40 1.60
•	3586 3 ¥ds	6.90 Inches

The total number of treated acres to date = <u>11.00</u> _____acres

Water Monitoring and Testing

No samples taken for the month of May.

Deposition

No amending activities, only stockpiling for the month of May 1993.

GEORGIA-PACIFIC MCGUIRE RANCH REPORT

MONTH OF MAY 1993

Monitoring and Reporting Order No. 92-26, Soil Amending Project

Week of	Ash Deposited North Area		Rainfall Details
$ \begin{array}{r} 0 & - & 1 \\ 2 & - & 8 \\ 9 & - & 15 \\ 16 & - & 22 \\ 23 & - & 29 \\ 30 & - & 31 \end{array} $	0 3 2600 986 0 0 0	Yđs	0 .70 .60 .60 3.40 1.60
	3586 3	Yds	6.90 Inches

The total number of treated acres to date = 11.00 acres

Water Monitoring and Testing

No samples taken for the month of May.

Deposition

No amending activities, only stockpiling for the month of May 1993.

90 W. Redwood Avenue Fort Bragg, CA. 95437 (707) 964-5651

Month May 1993

PH DAY RAINFALL 3 .50 .20 4 11 .30 14 .30 19 .20 20 . 20 21 .20 21 .20 .30 25 26 1.80 27 .90 29 .40 .60 30 31 1.00 .

90 W. Redwood Avenue Fort Bragg, CA. 95437 (707) 964-5651

Month May 1993

DAY		RAINFALL		PH
3		. 50	-	
4		.20		<u> </u>
11		. 30	_ .	··
14		. 30		
19		. 20		
20		. 20	_	· · · · · · · · · · · · · · · · · · ·
21		. 20	—	
21		.20		
25		.30	-	
26		1.80	-	
27		. 90	-	
29		. 40	~	
30		. 60	-	·
31	· · ·	1.00	_	- <u></u> i
			-	
<u>-</u>	· · ·		- ,	· · · ·
<u></u>			-	
		· <u>·</u> ·····	-	
			• ~	
		- <u></u>	~	·
				, . , , ,




90 West Redwood Avenue Fort Bragg, California 95437-3471 Telephone Work Do Latel II y CONTROL BOARD REGION 1

JUL 20 '93

July 12, 1993

Mr. Mark Neely North Coast Regional Water Quality Control Board 5550 Skylane Boulevard, Suite A Santa Rosa, CA. 95403



Dear Mr. Neely:

Enclosed is the <u>June 1993</u> Monitoring Report for Georgia-Pacific Corporation at Fort Bragg (Little Valley) California, as per our Monitoring and Reporting Program No. 91-121.

There has been no activity for the month of June at the Little Valley site.

When we resume activity we will continue to use the Best Management Practices as we have in the past. This consists specifically of maintaining a 50 ft. set-back from stream areas and refraining from amending activities on high winds days.

If you have any questions, please contact me at 964-5651.

Sincerely, amp.

Larry L. Lake Environmental Coordinator Fort Bragg Operations



90 West Redwood Avenue Fort Bragg, California 95437-3471 Telephone 2015 Postulat II y CONTROL BOARD REGION 1

3 1 20 '93

July 12, 1993

Mr. Mark Neely North Coast Regional Water Quality Control Board 5550 Skylane Boulevard, Suite A Santa Rosa, CA. 95403 $\begin{array}{c} \square BK \\ \square CJ \\ \square CJ \\ \square FR \\ \square D KD \\ \square FR \\ \square D FG \\ \square FT \\ \square D FG \\ \square JS \\ \square SW \\ \square \\ \square SW \\ \square \\ \square REPLY \\ \square ALL STAFF \\ \square FILE \\ 9 1 - 12 \\ \end{array}$

Dear Mr. Neely:

Enclosed is the <u>June 1993</u> Monitoring Report for Georgia-Pacific Corporation at Fort Bragg (Little Valley) California, as per our Monitoring and Reporting Program No. 91-121.

There has been no activity for the month of June at the Little Valley site.

When we resume activity we will continue to use the Best Management Practices as we have in the past. This consists specifically of maintaining a 50 ft. set-back from stream areas and refraining from amending activities on high winds days.

If you have any questions, please contact me at 964-5651.

Sincerely. am

Larry L. Lake Environmental Coordinator Fort Bragg Operations

GEORGIA-PACIFIC LITTLE VALLEY REPORT

MONTH OF JUNE 1993

Monitoring and Reporting Order No. 90-154, Soil Amending Project

Week of	Ash Deposited North Area	Rainfall Details
1 - 5	0 3	0 Inches
6 - 12	0 Yds	0
13 - 19	0	0
20 - 26	0	0
27 - 30	0	0
		1 a

0 3 Yds Inches

The total number of treated acres to date = 86.02 acres

Water Monitoring and Testing

Due to no activity for the 1992 year no samples taken.

Deposition


No ash deposited for the month of June 1993.

GEORGIA-PACIFIC LITTLE VALLEY REPORT

MONTH OF JUNE 1993

Monitoring and Reporting Order No. 90-154, Soil Amending Project

Week of	Ash Deposited North Area	Rainfall Details
$\frac{1}{1} - 5$	0 3	0 Inches
6 - 12	0 Yds	0
13 - 19	0	Ó.
20 - 26	0	Ó.
27 - 30	0	Ó



0 Inches

The total number of treated acres to date = <u>86.02</u> acres

Water Monitoring and Testing

Due to no activity for the 1992 year no samples taken.

Deposition

No ash deposited for the month of June 1993.

90 W. Redwood Avenue Fort Bragg, CA. 95437 (707) 964-5651

Month June 1993

90 W. Redwood Avenue Fort Bragg, CA. 95437 (707) 964-5651

Month June 1993

· · ·

90 W. Redwood Avenue Fort Bragg, CA. 95437 (707) 964-5651

Month June 1993

90 W. Redwood Avenue Fort Bragg, CA. 95437 (707) 964-5651

Month June 1993

)




90 West Redwood Avenue Fort Bragg, California 95437-3471 TelewATEROOUALPPY1 CONTROL BOARD BFRION 1

11 26 93

July 15, 1993

Mr. Mark Neely North Coast Regional Water Quality Control Board 5550 Skylane Boulevard, Suite A Santa Rosa, CA. 95403



Dear Mr. Neely:

Enclosed is the <u>June 1993</u> Monitoring Report for Georgia-Pacific Corporation at Fort Bragg (McGuire Ranch) California, as per our Monitoring and Reporting Program No. 92-26.

There has been no activity for the month of June at the McGuire Ranch site.

When we begin activity we will use the drainage controls and management practices outlined in Order No. 92-26 of our Waste Discharge Requirements

If you have any questions, please contact me at 964-5651.

Sincerely,

any L. Lake

Larry L. Lake Environmental Coordinator Fort Bragg Operations




90 West Redwood Avenue Fort Bragg, California 95437-3471 Telewarppo OUSAL PP91 CONTROL BOARD BEGION 1

NH 26 93

July 15, 1993

Mr. Mark Neely North Coast Regional Water Quality Control Board 5550 Skylane Boulevard, Suite A Santa Rosa, CA. 95403



Dear Mr. Neely:

Enclosed is the <u>June 1993</u> Monitoring Report for Georgia-Pacific Corporation at Fort Bragg (McGuire Ranch) California, as per our Monitoring and Reporting Program No. 92-26.

There has been no activity for the month of June at the McGuire Ranch site.

When we begin activity we will use the drainage controls and management practices outlined in Order No. 92-26 of our Waste Discharge Requirements

If you have any questions, please contact me at 964-5651.

Sincerely,

any L. Lake

Larry L. Lake Environmental Coordinator Fort Bragg Operations

GEORGIA-PACIFIC LITTLE VALLEY REPORT

MONTH OF JUNE 1993

Monitoring and Reporting Order No. 90-154, Soil Amending Project

Week of	Ash Deposited North Area	Rainfall Details
$ \begin{array}{rrrrrrrrrrrrrrrrrrrrrrrrrrrrrrrrrrrr$	125 3 240 180 220 160	Yds 0 0 0 0 0

925 3 0 Inches Yds

The total number of treated acres to date = <u>11.00</u> _____acres

Water Monitoring and Testing

Insufficcient water flow to run tests.

Desposition

No ash deposited for the month of June 1993.

GEORGIA-PACIFIC LITTLE VALLEY REPORT

MONTH OF JUNE 1993

Monitoring and Reporting Order No. 90-154, Soil Amending Project

Week of	Ash Depos North A			Rainfall Details
$ \begin{array}{rrrrrrrrrrrrrrrrrrrrrrrrrrrrrrrrrrrr$	125 240 180 220 160	3	Yds	0 Inches 0 0 0 0

925	3		0	Inches
		Yds	í	

The total number of treated acres to date = <u>11.00</u> _____acres

Water Monitoring and Testing

Insufficcient water flow to run tests.

Desposition

No ash deposited for the month of June 1993.


90 W. Redwood Avenue Fort Bragg, CA. 95437 (707) 964-5651

Month________ 1993 DAY RAINFALL PH .

90 W. Redwood Avenue Fort Bragg, CA. 95437 (707) 964-5651

			,
DAY		RAINFALL	PH
<u> </u>			
- <u></u>			
·		·	
·	-		
··			· · · · · · · · · · · · · · · · · · ·
		<u></u>	<u></u>
			<u> </u>
			······
	·		

1



.

.



90 West Redwood Avenue Fort Bragg, California 95437-3471 Telephone (707) 964-5651 WAILH UUAL CONTROL BOSI BECCO

NG 17 93

August 12, 1993

Mr. Mark Neely North Coast Regional Water Quality Control Board 5550 Skylane Boulevard, Suite A Santa Rosa, CA. 95403

□BK ____ □BK. _ 🗆 LR _ ORE OR. 18/93 USW____D_MK REPLY Π. ALL STAFF D FILF

Dear Mr. Neely:

Enclosed is the <u>July 1993</u> Monitoring Report for Georgia-Pacific Corporation at Fort Bragg (Little Valley) California, as per our Monitoring and Reporting Program No. 91-121.

91-121

There has been no activity for the month of July at the Little Valley site.

When we resume activity we will continue to use the Best Management Practices as we have in the past. This consists specifically of maintaining a 50 ft. set-back from stream areas and refraining from amending activities on high winds days.

If you have any questions, please contact me at 964-5651.

Sincerely, Kamp L. Lahe

Larry L. Lake Environmental Coordinator Fort Bragg Operations



90 West Redwood Avenue Fort Bragg, California 95437-3471 Telephone (707) 964-5651 WAILH UUKL CONTROL BOST BECAC

106 17

□BK ____ □ BK .

August 12, 1993

Mr. Mark Neely North Coast Regional Water Quality Control Board 5550 Skylane Boulevard, Suite A Santa Rosa, CA. 95403

 $\begin{array}{c} \Box FR \not E \ \Box K0 \\ \Box RT \\ \Box PG \sqrt{3}/13/93 \\ \Box JH \\ \Box JH \\ \Box SW \\ \Box MEN \\ \Box REPLY \\ \Box ALL STAFF \\ \Box FILF \\ \end{array}$

. 🗆 LR -

Dear Mr. Neely:

Enclosed is the <u>July 1993</u> Monitoring Report for Georgia-Pacific Corporation at Fort Bragg (Little Valley) California, as per our Monitoring and Reporting Program No. 91-121.

There has been no activity for the month of July at the Little Valley site.

When we resume activity we will continue to use the Best Management Practices as we have in the past. This consists specifically of maintaining a 50 ft. set-back from stream areas and refraining from amending activities on high winds days.

If you have any questions, please contact me at 964-5651.

Sincerely,

Larry L. Lahe

Larry L. Lake Environmental Coordinator Fort Bragg Operations

cc: S.A. Petrin P.E. Johnson

GEORGIA-PACIFIC LITTLE VALLEY REPORT

MONTH OF JULY 1993

Monitoring and Reporting Order No. 90-154, Soil Amending Project

Week of	Ash Deposited North Area	Rainfall Details
$ \begin{array}{r} 1 & - & 3 \\ 4 & - & 10 \\ 11 & - & 17 \\ 18 & - & 24 \\ 25 & - & 31 \end{array} $	0 3 0 Yds 0 0 0	0 Inches 0 0 0 0

Yds

0 Inches

3

The	total	number	of	treated	acres	to	date	= 86.02	acres
-----	-------	--------	----	---------	-------	----	------	---------	-------

0

Water Monitoring and Testing

Due to no activity for the 1993 year no samples taken.

Deposition

No ash deposited for the month of July 1993.

GEORGIA-PACIFIC LITTLE VALLEY REPORT

MONTH OF JULY 1993

Monitoring and Reporting Order No. 90-154, Soil Amending Project

Week of	Ash Depos North A	ited rea	Rainfall Details
$ \begin{array}{r} 1 & - & 3 \\ 4 & - & 10 \\ 11 & - & 17 \\ 18 & - & 24 \\ 25 & - & 31 \end{array} $	0 0 0 0 0	3 Yds	0 Inches 0 0 0 0
			0 Inches
	0	3	

Yds

The total number of treated acres to date = <u>86.02</u>_acres

Water Monitoring and Testing

Due to no activity for the 1993 year no samples taken.

Deposition

No ash deposited for the month of July 1993.




WAIEN UMEL CONTROL BOAF BFC10 BFC10 West Redwood Avenue Fort Bragg, California 95437-3471 VVAIEN UMEL CONTROL BOAF BFC10

HIC 17'03

August 13, 1993

Mr. Mark Neely North Coast Regional Water Quality Control Board 5550 Skylane Boulevard, Suite A Santa Rosa, CA. 95403



Dear Mr. Neely:

Enclosed is the <u>July 1993</u> Monitoring Report for Georgia-Pacific Corporation at Fort Bragg (McGuire Ranch) California, as per our Monitoring and Reporting Program No. 92-26.

There has been no amending activities for the month of July at the McGuire Ranch site.

When we begin activity we will use the drainage controls and management practices outlined in Order No. 92-26 of our Waste Discharge Requirements

If you have any questions, please contact me at 964-5651.

Sincerely,

Long L. Lake

Larry L. Lake Environmental Coordinator Fort Bragg Operations

cc: S.A. Petrin P.E. Johnson




PORTION 90 West Redwood Avenue Fort Bragg, California 95437-3471 WAICH UVALL CONTROL BOAF BECIC

<u>uic 17'03</u>

August 13, 1993

Mr. Mark Neely North Coast Regional Water Quality Control Board 5550 Skylane Boulevard, Suite A Santa Rosa, CA. 95403



Dear Mr. Neely:

Enclosed is the <u>July 1993</u> Monitoring Report for Georgia-Pacific Corporation at Fort Bragg (McGuire Ranch) California, as per our Monitoring and Reporting Program No. 92-26.

There has been no amending activities for the month of July at the McGuire Ranch site.

When we begin activity we will use the drainage controls and management practices outlined in Order No. 92-26 of our Waste Discharge Requirements

If you have any questions, please contact me at 964-5651.

Sincerely,

Long L. Lake

Larry L. Lake Environmental Coordinator Fort Bragg Operations

cc: S.A. Petrin P.E. Johnson

GEORGIA-PACIFIC MCGUIRE RANCH REPORT.

MONTH OF JULY 1993

Monitoring and Reporting Order No. 90-154, Soil Amending Project

Week of	Ash Deposited North Area	1	Rainfall Details		
$ \begin{array}{rrrrrrrrrrrrrrrrrrrrrrrrrrrrrrrrrrrr$	0 3 175 180 160 180	Yds	0 Inches 0 0 0 0		

 695	3		0	Inches
		Yds		

The total number of treated acres to date = <u>11.00</u> acres

Water Monitoring and Testing

Insufficcient water flow to run tests.

Desposition

Ash deposited for storage only, no amending for the month of July 1993.

GEORGIA-PACIFIC MCGUIRE RANCH REPORT.

MONTH OF JULY 1993

Monitoring and Reporting Order No. 90-154, Soil Amending Project

Week of	Ash Deposited North Area	Rainfall Details
$ \begin{array}{rrrrrrrrrrrrrrrrrrrrrrrrrrrrrrrrrrrr$	0 3 175 Yds 180 160 180	0 Inches 0 0 0 0 0

			· · _		
695	3		_	0	Inches
		Yds		:	

		_	_							;	
The	+ - + - 1	numhar	of	troatod	arrac	+0	data	=	11.00	1	arroe
	cocur	number	01	creacea	act co		aaco		<u> </u>		

Water Monitoring and Testing

Insufficcient water flow to run tests.

Desposition

Ash deposited for storage only, no amending for the month of July 1993.

GEORGIA-PACIFIC CORPORATION

90 W. Redwood Avenue Fort Bragg, CA. 95437 (707) 964-5651

Month JULY 1993 DAY RAINFALL PH ----4

GEORGIA-PACIFIC CORPORATION

90 W. Redwood Avenue Fort Bragg, CA. 95437 (707) 964-5651

Month JULY 1993

					-	
DAY			RAINFALL		РН	
- <u></u> .			<u></u>	•	us. <u> </u>	
						ľ
						:
						1
			·	· · ·		
. <u> </u>			***			
· <u>····</u> ·······························				• •		:
				· .		
					<u> </u>	 +
			····		<u> </u>	
····-			<u> </u>			-
		•				Ť
				•	<u></u>	1
			د د			-4
		٠			<u> </u>	┶
						 :
······			·····			+
	· _		,		<u> </u>	
	• •					-+
						+

. .

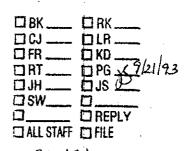


90 West Redwood Avenue Fort Bragg, California 95437-3471 Telephone (797) 964-5651 WATEN UUALITY CONTROL BOARD REGION 1

TO: 0 C 132

September 15, 1993

Mr. Mark Neely North Coast Regional Water Quality Control Board 5550 Skylane Boulevard, Suite A Santa Rosa, CA. 95403



Dear Mr. Neely:

91-121

Enclosed is the <u>August 1993</u> Monitoring Report for Georgia-Pacific Corporation at Fort Bragg (Little Valley) California, as per our Monitoring and Reporting Program No. 91-121.

There has been no activity for the month of August at the Little Valley site.

When we resume activity we will continue to use the Best Management Practices as we have in the past. This consists specifically of maintaining a 50 ft. set-back from stream areas and refraining from amending activities on high winds days.

If you have any questions, please contact me at 964-5651.

Sincerely,

any

Larry L. Lake Environmental Coordinator Fort Bragg Operations



Fort Bragg, California 95437-3471 Telephone (707) 964 5651 CONTROL BOARD REGION 1



_ 🗖 KD _ DRT____ DPG (9/21/93

шлн____ шлs <u>и</u>

□ SW____ □.

September 15, 1993

Mr. Mark Neely North Coast Regional Water Quality Control Board 5550 Skylane Boulevard, Suite A Santa Rosa, CA. 95403

Dear Mr. Neely:

□ ALL STAFF □ FILE 91-121

Enclosed is the August 1993 Monitoring Report for Georgia-Pacific Corporation at Fort Bragg (Little Valley) California, as per our Monitoring and Reporting Program No. 91-121.

There has been no activity for the month of August at the Little Valley site.

When we resume activity we will continue to use the Best Management Practices as we have in the past. This consists specifically of maintaining a 50 ft. set-back from stream areas and refraining from amending activities on high winds days.

If you have any questions, please contact me at 964-5651.

Sincerely,

any

Larry L. Lake Environmental Coordinator Fort Bragg Operations

GEORGIA-PACIFIC LITTLE VALLEY REPORT

MONTH OF AUGUST 1993

Monitoring and Reporting Order No. 90-154, Soil Amending Project

Week of	Ash Deposit North Are	Ash Deposited North Area		
$ \begin{array}{rrrrrrrrrrrrrrrrrrrrrrrrrrrrrrrrrrrr$	0 0 0 0	3 Yds	0 Inches 0 0 0 0	
	0	3	0 Inches	

Yds

Inches D

The total number of treated acres to date = 86.02 acres

Water Monitoring and Testing

Due to no activity for the 1993 year no samples taken.

Deposition

No ash deposited for the month of August 1993.

GEORGIA-PACIFIC LITTLE VALLEY REPORT

MONTH OF AUGUST 1993

Monitoring and Reporting Order No. 90-154, Soil Amending Project

Week of	Ash Deposited North Area	Rainfall Details		
$ \begin{array}{rrrrrrrrrrrrrrrrrrrrrrrrrrrrrrrrrrrr$	0 3 0 Yds 0 0 0	0 Inches 0 0 0 0 0		
	0 3 Yds	0 Inches		

The total number of treated acres to date = <u>86.02</u> acres

Water Monitoring and Testing

Due to no activity for the 1993 year no samples taken.

Deposition

No ash deposited for the month of August 1993.

GEORGIA-PACIFIC CORPORATION

90 W. Redwood Avenue Fort Bragg, CA. 95437 (707) 964-5651

Month August 1993

DAY		RAINFALL		PH) · · · · · · · · · · · · · · · · · · ·
		0			<u> </u>
, 		0	· .		<u></u>
·		0			
		0		<u> </u>	<u></u>
,, ````		0			· ·
	·	0		 .	:
		0	•	<u> </u>	,
<u></u>		0		<u> </u>	
		0	. • •		⊷
		0			4
		0			<u> </u>
•••••••••••		0			+
		0	, ,	<u></u>	- <u> </u>
<u></u>					•
		· · · · · · · · · · · · · · · · · · ·			·
		<u></u>	· · ·		<u>.</u>
-		······		·	1
<u> </u>		·;			· ·
			•	<u> </u>	
		· <u> </u>			1
<u> </u>			-		ļ +
·				. •	ì

GEORGIA-PACIFIC CORPORATION

90 W. Redwood Avenue Fort Bragg, CA. 95437 (707) 964-5651

Month August 1993

DAY	· . · ·			PH
·····		0	-	
		0	-	
		0	-	
••••		0	-	<u></u>
		0	- ···	
	• •	0		
		0	:	;
······		0		<u> </u>
······		0		<u> </u>
		0		•••
<u>-</u>		0		· _
		0		
<u>_</u>		0		
		·		· · · · · · · · · · · · · · · · · · ·
		·		·
			·	· ·
		·		
<u> </u>				
				·····
<u></u>	κ.		-	· · · · · · · · · · · · · · · · · · ·
		· · · · · · · · · · · · · · · · · · ·		ļ
				-

,



Georgia Pacific Corporation A0 Wyst Redwood Avenue CONTROL BOXR Pragg, California 95437-3471 REGION REGION

SEP 20 '93

September 15, 1993

Mr. Mark Neely North Coast Regional Water Quality Control Board 5550 Skylane Boulevard, Suite A Santa Rosa, CA. 95403 $\begin{array}{c} \Box BK _ & \Box RK _ \\ \Box CJ _ & \Box LA _ \\ \Box FR _ & \Box KO _ \\ \Box RT _ & \Box PG \boxed 7/21 | 9.3 \\ \Box JH _ & \Box JS _ \\ \Box SW _ & \Box \\ \Box _ & \Box REPLY \\ \Box ALL STAFF \Box FLF \end{array}$

92-020

Dear Mr. Neely:

Enclosed is the <u>August 1993</u> Monitoring Report for Georgia-Facific Corporation at Fort Bragg (McGuire Ranch) California, as per our Monitoring and Reporting Program No. 92-26.

Amending activities have taken place for the month of August at the McGuire Ranch site. The total amended area for the month of August consisted of Approx. 25 acres.

We are using the drainage controls and management practices outlined in Order No. 92-26 of our Waste Discharge Requirements, which consists of retention of a minimum 50 foot buffer between incororation activities and any watercourse.

If you have any questions, please contact me at 964-5651.

Sincerely,

any L. Lake

Larry L. Lake Environmental Coordinator Fort Bragg Operations




Georgia Pacific Corporation A0 Wyst Redwood Avenue CONTROL BOAR Bragg, California 95437-3471 REGION Telephone (707) 964-5651

SEP 20 '93

September 15, 1993

Mr. Mark Neely North Coast Regional Water Quality Control Board 5550 Skylane Boulevard, Suite A Santa Rosa, CA. 95403



92-026

Dear Mr. Neely:

Enclosed is the <u>August 1993</u> Monitoring Report for Georgia-Facific Corporation at Fort Bragg (McGuire Ranch) California, as per our Monitoring and Reporting Program No. 92-26.

Amending activities have taken place for the month of August at the McGuire Ranch site. The total amended area for the month of August consisted of Approx. 25 acres.

We are using the drainage controls and management practices outlined in Order No. 92-26 of our Waste Discharge Requirements, which consists of retention of a minimum 50 foot buffer between incororation activities and any watercourse.

If you have any questions, please contact me at 964-5651.

Sincerely,

any L. Lake

Larry L. Lake Environmental Coordinator Fort Bragg Operations

GEORGIA-PACIFIC MCGUIRE RANCH REPORT

MONTH OF AUGUST 1993

Monitoring and Reporting Order No. 90-154, Soil Amending Project

Week of	Ash Deposited North Area	Rainfall Details
$\frac{1}{1}$ - 7	175 3	0 Inches
8 - 14	175 Yds	. 01
15 - 21	180	0
22 - 28	160	0
29 - 31	100	0

790	3	
		Yds

0 Inches

		A CONTRACT OF		
The total numb	or of troated	aaraa to dat	e = <u> 36.00 </u>	20200
ING LOLAI HUMD	er or treated	acres to uat	e - 30.00	acres

Water Monitoring and Testing

Insufficcient water flow to run tests.

Desposition

There has been approx. 25 acres amended for the month of August 1993. The attached map diagrams the area of amendment.

GEORGIA-PACIFIC MCGUIRE RANCH REPORT

MONTH OF AUGUST 1993

Monitoring and Reporting Order No. 90-154, Soil Amending Project

Week of	Ash Depos North A	•.	Rainfall Details	
1 - 7	175	3		0 Inches
8 - 14	175		Yds	0
15 - 21	180			, O
22 - 28	160			0
29 - 31	100			0

790	3	
		Yds

0 Inches

The	total	number	of	treated	acres	to	date	=_	36.00	acr	es

Water Monitoring and Testing

Insufficcient water flow to run tests.

Desposition

There has been approx. 25 acres amended for the month of August 1993. The attached map diagrams the area of amendment.

GEORGIA-PACIFIC CORPORATION

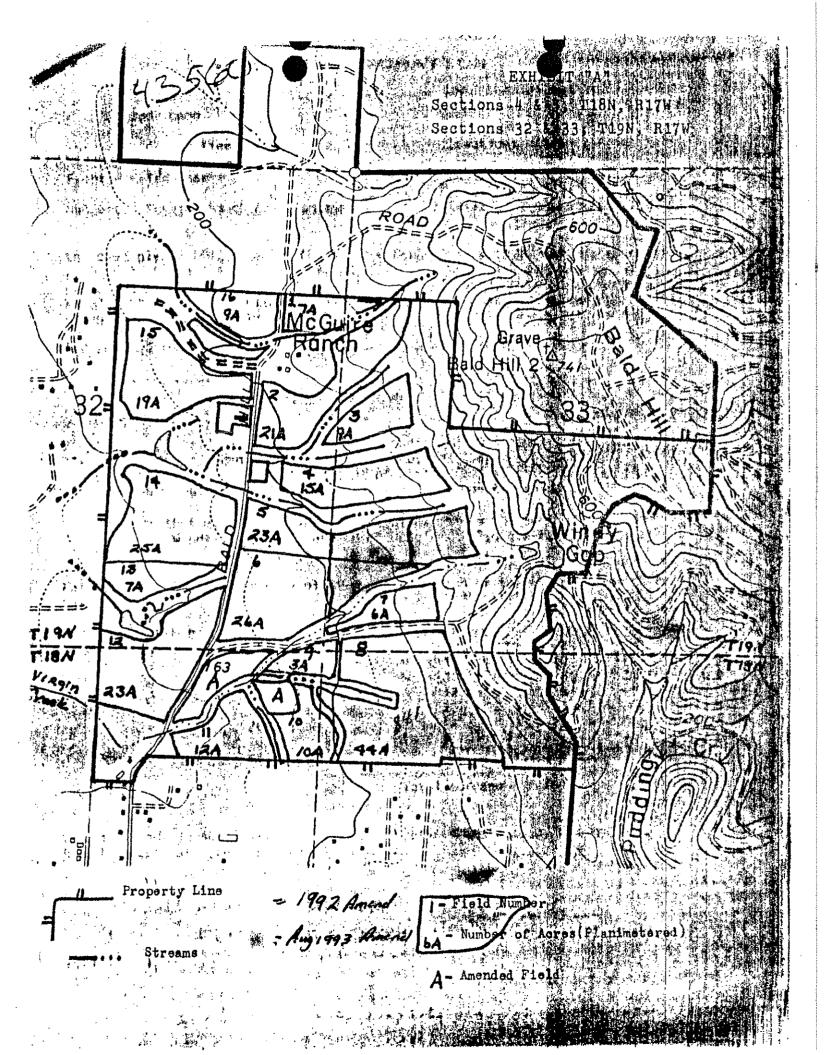
90 W. Redwood Avenue Fort Bragg, CA. 95437 (707) 964-5651

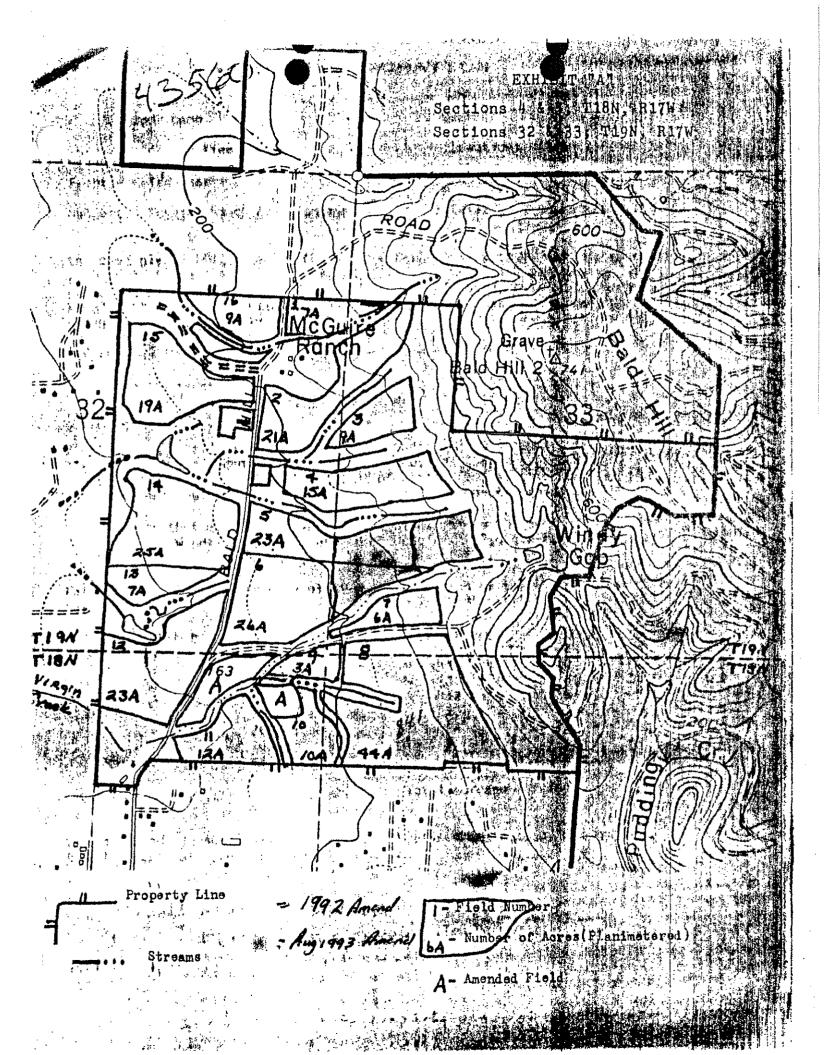
Month AUGUST 1993 DAY RAINFALL \mathbf{PH} . •

GEORGIA-PACIFIC CORPORATION

90 W. Redwood Avenue Fort Bragg, CA. 95437 (707) 964-5651

Month AUGUST 1993 DAY RAINFALL ΡH







90 West Redwood Avenue Fort Bragg, California 95437-3471 Telephone (707) 964-5651

October 15, 1993

Mark Neely North Coast Regional Water Quality Control Board 5550 Skylane Boulevard, Suite A Santa Rosa, CA. 95403

Dear Mr. Neely:

Enclosed is the monthly monitoring report for September 1993, as per NPDES Order No. 89-66 for Georgia-Pacific at Fort Bragg, California. As you will note there were cyanide levels exceeding the 50 ppb instantaneous level for two of the four samples taken at the effluent discharge for the month of September, those were sample dates 9/21 & 9/28/93. As you are aware we are investigating the causes and the correction to this issue of elevated cyanide in our discharge.

If you have any questions, please contact me at 964-5651 Ext. 450.

Sincerely, any L. Loke

Larry L. Lake Environmental Coordinator Fort Bragg Operations



90 West Redwood Avenue Fort Bragg, California 95437-3471 Telephone (707) 964-5651

October 15, 1993

Mark Neely North Coast Regional Water Quality Control Board 5550 Skylane Boulevard, Suite A Santa Rosa, CA. 95403

Dear Mr. Neely:

Enclosed is the monthly monitoring report for September 1993, as per NPDES Order No. 89-66 for Georgia-Pacific at Fort Bragg, California. As you will note there were cyanide levels exceeding the 50 ppb instantaneous level for two of the four samples taken at the effluent discharge for the month of September, those were sample dates 9/21 & 9/28/93. As you are aware we are investigating the causes and the correction to this issue of elevated cyanide in our discharge.

If you have any questions, please contact me at 964-5651 Ext. 450.

Sincerely, Langh. Like

Larry L. Lake Environmental Coordinator Fort Bragg Operations

FLOW REPORT GEORGIA-PACIFIC FORT BRAGG LUMBERMILL

FOR MONTH OF September 1993

DEBARKER SUPPLY (MGD)

DISCHARGE

(MGD)

1	N/A	N/A
2	N/A	N/A
3	N/A	N/A
4	N/A	N/A
5	N/A	N/A
6	, N/A	N/A
7	.918	.116
8	.918	.116
9	.918	.116
10	.918	.116
	.459	N/A
12	.459	N/A
	.918	.116
4	.918	.116
5	.459	.116
6 .	.918	.116
7	.918	.116
8	.459	N/A
9	.459	N/A
0	.918	.116
1.	.918	.116
2	.918	.116
3	.918	.116
4	.918	.116
5	.459	N/A
6	459	N/A
7	.918	.116
8	.918	.116
9	.918	.116
D .	.918	.116
1		· · · · · · · · · · · · · · · · · · ·

FLOW REPORT GEORGIA-PACIFIC FORT BRAGG LUMBERMILL

FOR MONTH OF September 1993

.

DEBARKER SUPPLY (MGD)

DISCHARGE (MGD)

1	N/A	N/A
2	N/A	N/A
3	N/A	N/A
4	N/A	N/A
5	N/A	N/A
6	N/A	N/A
7	.918	.116
8	.918	.116
9	.918	.116
10	.918	.116
11	.459	N/A
12	.459	N/A
13	.918	.116
14	.918	116
15	.459	.116
16	.918	.116
17	.918	.116
18	.459	N/A
19	.459	N/A
20	.918	.116
21	.918	.116
22	.918	.116
23	.918	.116
24	.918	.116
25	.459	N/A
26	.459	N/A
27	.918	.116
28	.918	.116
29	918	.116
30	.918	
31		



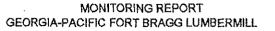
MONITORING REPORT GEORGIA-PACIFIC FORT BRAGG LUMBERMILL

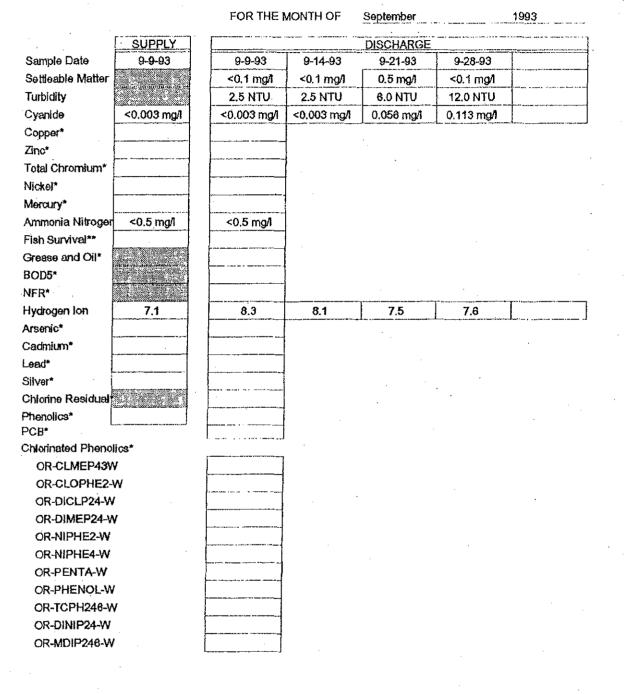
		FOR THE	MONTH OF	September		1993
	SUPPLY			DISCHARGE		
Sample Date	9-9-93	9-9-93	9-14-93	9-21-93	9-28-93	
Settleable Matter		<0.1 mg/l	<0.1 mg/l	0.5 mg/l	<0.1 mg/1	
Turbidity	2 4	2.5 NTU	2.5 NTU	6.0 NTU	12.0 NTU	
Cyanide	<0.003 mg/l	<0.003 mg/l	<0.003 mg/l	0.056 mg/l	0.113 mg/l	
Copper*						
Zinc*	·······	······	1	•		
Total Chromium*				2		
Nickel*			1			
Mercury*		<u>~</u>				
Ammonia Nitroger	<0.5 mg/l	<0,5 mg/l				
Fish Survival**						
Grease and Oil*						
BOD5*	at water with the second sec					
NFR*					,	
Hydrogen Ion	7.1	8.3	8.1	7.5	7.6	T
Arsenic*				,,, ,,	L	بالمحاجب والمحاجب والمحاجب والمحاجب
Cadmium*						
Lead*						
Silver*	·					
Chlorine Residual						
Phenolics*						
PCB*					1	
Chlorinated Phenol	lics*	(-			
OR-CLMEP43W	V					
OR-CLOPHE2-	W					
OR-DICLP24-W	t					
OR-DIMEP24-W	V		-			
OR-NIPHE2-W						
OR-NIPHE4-W						
OR-PENTA-W						
OR-PHENOL-W	1					
OR-TCPH246-W	v					
OR-DINIP24-W		· · · · · · · · · · · · · · · · · · ·				
OR-MDIP246-W	ŧ.,					

Lumbermill production for preceding six months*

*to be reported only in February and August **To be reported in January, April, July and October







Lumbermill production for preceding six months*

*to be reported only in February and August **To be reported in January, April, July and October



Georgia Pacific Corporation 90 West Redwood Avenue

90 West Redwood Avenue Fort Bragg, California 95437-3471 Telephone (707) 964-5651

October 15, 1993.

Mr. Mark Neely North Coast Regional Water Quality Control Board 5550 Skylane Boulevard, Suite A Santa Rosa, CA. 95403

Dear Mr. Neely:

Enclosed is the <u>September 1993</u> Monitoring Report for Georgia-Pacific Corporation at Fort Bragg (Little Valley) California, as per our Monitoring and Reporting Program No. 91-121.

There has been no activity for the month of September at the Little Valley site.

When we resume activity we will continue to use the Best Management Practices as we have in the past. This consists specifically of maintaining a 50 ft. set-back from stream areas and refraining from amending activities on high winds days.

If you have any questions, please contact me at 964-5651.

Larry L. Lake Environmental Coordinator Fort Bragg Operations



Georgia Pacific Corporation 90 West Redwood Avenue

90 West Redwood Avenue Fort Bragg, California 95437-3471 Telephone (707) 964-5651

October 15, 1993.

Mr. Mark Neely North Coast Regional Water Quality Control Board 5550 Skylane Boulevard, Suite A Santa Rosa, CA. 95403

Dear Mr. Neely:

Enclosed is the <u>September 1993</u> Monitoring Report for Georgia-Pacific Corporation at Fort Bragg (Little Valley) California, as per our Monitoring and Reporting Program No. 91-121.

There has been no activity for the month of September at the Little Valley site.

When we resume activity we will continue to use the Best Management Practices as we have in the past. This consists specifically of maintaining a 50 ft. set-back from stream areas and refraining from amending activities on high winds days.

If you have any questions, please contact me at 964-5651.

TA A A

Larry L. Lake Environmental Coordinator Fort Bragg Operations

GEORGIA-PACIFIC LITTLE VALLEY REPORT

MONTH OF SEPTEMBER 1993

Monitoring and Reporting Order No. 90-154, Soil Amending Project

Week of	Ash Depos North A		Rainfall Details
$ \begin{array}{rrrrrrrrrrrrrrrrrrrrrrrrrrrrrrrrrrrr$	0 0 0 0 0	3 Yds	0 Inches 0 0 0 0 0

3 Yds 0 Inches

The total number of treated acres to date = 86.02 _____acres

0

Water Monitoring and Testing

Due to no activity for the 1993 year no samples taken.

Deposition

No ash deposited for the month of September 1993.

GEORGIA-PACIFIC LITTLE VALLEY REPORT

MONTH OF SEPTEMBER 1993

Monitoring and Reporting Order No. 90-154, Soil Amending Project

Week of	Ash Deposited North Area	Rainfall Details
$ \begin{array}{rrrrrrrrrrrrrrrrrrrrrrrrrrrrrrrrrrrr$	0 3 0 Yds 0 0 0	0 Inches 0 0 0 0 0
	0 3	0 Inches

Yds

0 inches

The total number of treated acres to date = 86.02 _____acres

Water Monitoring and Testing

Due to no activity for the 1993 year no samples taken.

Deposition

No ash deposited for the month of September 1993.

90 W. Redwood Avenue Fort Bragg, CA. 95437 (707) 964-5651

Month September 1993

DAY	RAINFALL	РН
<u></u> :	0	······
<u></u>	0	- <u></u>
	0	
· · ·	0	
	0	·
	0	
	0	
	0	
	0	
	0	
	0	·
	0	
	0	- <u></u>
	· · · · · · · · · · · · · · · · · · ·	
	······	
·		
		<u> </u>

90 W. Redwood Avenue Fort Bragg, CA. 95437 (707) 964-5651

Month September 1993

DAY	RAINFALL	PH
	0	······
· · · · ·	0	
·	0	
	0	
·	0	
	0	
	0	······································
	0	
	0	
	0	
	0	<u> </u>
	0	
	0	
······		·

		····
	• 	
		·····

.



Georgia Pacific Corporation 90 West Redwood Avenue Fort Bragg, California 95437-3471 CONTROPHONE (707) 964-5651 REGION

OCT 1 4 '93

October 15, 1993

Mr. Mark Neely North Coast Regional Water Quality Control Board 5550 Skylane Boulevard, Suite A Santa Rosa, CA. 95403



Dear Mr. Neely:

Enclosed is the <u>September 1993</u> Monitoring Report for Georgia-Pacific Corporation at Fort Bragg (McGuire Ranch) California, as per our Monitoring and Reporting Program No. 92-26.

Amending activities have taken place for the month of September at the McGuire Ranch site. The total amended area for the month of August consisted of Approx. 10 acres.

We are using the drainage controls and management practices outlined in Order No. 92-26 of our Waste Discharge Requirements, which consists of retention of a minimum 50 foot buffer between incororation activities and any watercourse.

If you have any questions, please contact me at 964-5651.

Labe ang

Larry L. Lake Environmental Coordinator Fort Bragg Operations



Georgia Pacific Corporation 90 West Redwood Avenue Fort Bragg, California 95437-3471 CONTROPHERE (707) 964-5651 REGIC***

OCT 1 4 '93

October 15, 1993

Mr. Mark Neely North Coast Regional Water Quality Control Board 5550 Skylane Boulevard, Suite A Santa Rosa, CA. 95403



Dear Mr. Neely:

Enclosed is the <u>September 1993</u> Monitoring Report for Georgia-Pacific Corporation at Fort Bragg (McGuire Ranch) California, as per our Monitoring and Reporting Program No. 92-26.

Amending activities have taken place for the month of September at the McGuire Ranch site. The total amended area for the month of August consisted of Approx. 10 acres.

We are using the drainage controls and management practices outlined in Order No. 92-26 of our Waste Discharge Requirements, which consists of retention of a minimum 50 foot buffer between incororation activities and any watercourse.

If you have any questions, please contact me at 964-5651.

ang Lake

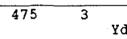
Larry L. Lake Environmental Coordinator Fort Bragg Operations

GEORGIA-PACIFIC MCGUIRE RANCH REPORT

MONTH OF SEPTEMBER 1993

Monitoring and Reporting Order No. 90-154, Soil Amending Project

Week of	Ash Depo North			Rainfall Details
$ \begin{array}{r} 1 & -4 \\ 5 & -11 \\ 12 & -18 \end{array} $	105 125 100	3	Yds	0 Inches 0 0
12 - 18 19 - 25 26 - 30	100			0



0 Inches

Yds

The total number of treated acres to date = _46.00_ acres

Water Monitoring and Testing

Insufficcient water flow to run tests.

Desposition


There has been approx. 10 acres amended for the month of September 1993. The attached map diagrams the area of amendment.

GEORGIA-PACIFIC MCGUIRE RANCH REPORT

MONTH OF SEPTEMBER 1993

Monitoring and Reporting Order No. 90-154, Soil Amending Project

Week of	Ash Deposi North Ar		Rainfall Details
$ \begin{array}{rrrrrrrrrrrrrrrrrrrrrrrrrrrrrrrrrrrr$	105 125 100 100 45	3 Yds	0 Inches 0 0 0 0



0 Inches

The total number of treated acres to date = 46.00 _____acres

Water Monitoring and Testing

Insufficcient water flow to run tests.

Desposition

There has been approx. 10 acres amended for the month of September 1993. The attached map diagrams the area of amendment.



90 W. Redwood Avenue Fort Bragg, CA. 95437 (707) 964-5651

Month SEPTEMBER 1993

DAY PH RAINFALL -----____

90 W. Redwood Avenue Fort Bragg, CA. 95437 (707) 964-5651

Month SEPTEMBER 1993

DAY		RAINFALL		PH
· · · · · · · · · · · · · · · · · · ·				
		·		
			• •	<u>.</u>
. <u></u>			• •	<u></u>
				· · · · · · · · · · · · · · · · · · ·
<u></u>				<u></u>
	· · · · ·			<u>, , , , , , , , , , , , , , , , , </u>
<u> </u>				
	•			
·····	•			
				······
		•		

.



Georgia-Pacific Corporation

ration 90 West Redwood Avenue Fort Bragg, California 95437-3471 WATER Usephone (704) 964-5651 CONTROL BOARD BFELON 1

NOVIE 53

November 11, 1993

Mr. Mark Neely North Coast Regional Water Quality Control Board 5550 Skylane Boulevard, Suite A Santa Rosa, CA. 95403



Dear Mr. Neely:

Enclosed is the <u>October 1993</u> Monitoring Report for Georgia-Pacific Corporation at Fort Bragg (Little Valley) California, as per our Monitoring and Reporting Program No. 91-121.

There has been no activity for the month of October at the Little Valley site.

When we resume activity we will continue to use the Best Management Practices as we have in the past. This consists specifically of maintaining a 50 ft. set-back from stream areas and refraining from amending activities on high winds days.

If you have any questions, please contact me at 964-5651.

. Lake M

Larry L. Lake Environmental Coordinator Fort Bragg Operations




Georgia Pacific Corporation

ration 90 West Redwood Avenue Fort Bragg, California 95437-3471 WATER Unephone (704) 984-5651 CONTROL BOARD REGION 1

NOV16 53

November 11, 1993

Mr. Mark Neely North Coast Regional Water Quality Control Board 5550 Skylane Boulevard, Suite A Santa Rosa, CA. 95403



Dear Mr. Neely:

Enclosed is the <u>October 1993</u> Monitoring Report for Georgia-Pacific Corporation at Fort Bragg (Little Valley) California, as per our Monitoring and Reporting Program No. 91-121.

There has been no activity for the month of October at the Little Valley site.

When we resume activity we will continue to use the Best Management Practices as we have in the past. This consists specifically of maintaining a 50 ft. set-back from stream areas and refraining from amending activities on high winds days.

If you have any questions, please contact me at 964-5651.

Sincerely,

. Lake ами

Larry L. Lake Environmental Coordinator Fort Bragg Operations

GEORGIA-PACIFIC LITTLE VALLEY REPORT

MONTH OF OCTOBER 1993

Monitoring and Reporting Order No. 90-154, Soil Amending Project

Week of	Ash Deposited North Area	Rainfall Details
$ \begin{array}{rrrrrrrrrrrrrrrrrrrrrrrrrrrrrrrrrrrr$	0 3 0 Yds 0 0 0 0	0 Inches 0 .40 0 0 0
	0 3 Yds	.40 Inches

The total number of treated acres to date = 86.02 _____ acres

Water Monitoring and Testing

Due to no activity for the 1993 year no samples taken.

Deposition

No ash deposited for the month of October 1993.

GEORGIA-PACIFIC LITTLE VALLEY REPORT

MONTH OF OCTOBER 1993

Monitoring and Reporting Order No. 90-154, Soil Amending Project

Week of	Ash Deposited North Area	Rainfall Details
$ \begin{array}{rrrrrrrrrrrrrrrrrrrrrrrrrrrrrrrrrrrr$	0 3 0 Yds 0 0 0	0 Inches 0 .40 0 0 0

0

3

Yds

.40 Inches

The total number of treated acres to date = <u>86.02</u> acres

Water Monitoring and Testing

Due to no activity for the 1993 year no samples taken.

Deposition

No ash deposited for the month of October 1993.

90 W. Redwood Avenue Fort Bragg, CA. 95437 (707) 964-5651

Month October 1993

D117	***		РН
DAY	RAINFALL	-	
14	. 40	-	
• · · · ·	0		-
	0	-	
	0	•	_ <u></u> ,
	0		
	0	-	,
	Q		
	0		
	0		·
	0		
<u>.</u>	0		<u> </u>
	0		
	0		· · · · · · · · · · · · · · · · · · ·
			- <u></u>
		•	- +
	<u> </u>		<u>.</u>
u			

90 W. Redwood Avenue Fort Bragg, CA. 95437 (707) 964-5651

Δh is a second seco	
	,



Georgia Pacific Corporation

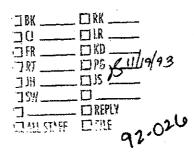
90 West Redwood Avenue Fort Bragg, California 95437-3471 Telephone (704) 964-5651

CONTROL BOARD

NOV17 '93

November 12, 1993

Mr. Mark Neely North Coast Regional Water Quality Control Board 5550 Skylane Boulevard, Suite A Santa Rosa, CA. 95403



Dear Mr. Neely:

Enclosed is the <u>October 1993</u> Monitoring Report for Georgia-Pacific Corporation at Fort Bragg (McGuire Ranch) California, as per our Monitoring and Reporting Program No. 92-26.

Amending activities have taken place for the month of October at the McGuire Ranch site. The total amended area for the month of October consisted of Approx. 10.0 acres.

We are using the drainage controls and management practices outlined in Order No. 92-26 of our Waste Discharge Requirements, which consists of retention of a minimum 50 foot buffer between incorporation activities and any watercourse.

If you have any questions, please contact me at 964-5651.

habe any

Larry L. Lake Environmental Coordinator Fort Bragg Operations



Georgia Pacific Corporation

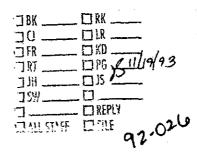
90 West Redwood Avenue Fort Bragg, California 95437-3471 Telephone (704) 964-5651

CONTROL BOARD

10117 '93

November 12, 1993

Mr. Mark Neely North Coast Regional Water Quality Control Board 5550 Skylane Boulevard, Suite A Santa Rosa, CA. 95403



Dear Mr. Neely:

Enclosed is the <u>October 1993</u> Monitoring Report for Georgia-Pacific Corporation at Fort Bragg (McGuire Ranch) California, as per our Monitoring and Reporting Program No. 92-26.

Amending activities have taken place for the month of October at the McGuire Ranch site. The total amended area for the month of October consisted of Approx. 10.0 acres.

We are using the drainage controls and management practices outlined in Order No. 92-26 of our Waste Discharge Requirements, which consists of retention of a minimum 50 foot buffer between incorporation activities and any watercourse.

If you have any questions, please contact me at 964-5651.

Lake

Larry L. Lake Environmental Coordinator Fort Bragg Operations

GEORGIA-PACIFIC MCGUIRE RANCH REPORT

MONTH OF OCTOBER 1993

Monitoring and Reporting Order No. 90-154, Soil Amending Project

Week of	Ash Deposited North Area		Rainfall Details
$ \begin{array}{r} 1 & -2 \\ 3 & -9 \\ 10 & -16 \\ 17 & -23 \\ 24 & -30 \\ 31- \end{array} $	100 3 420 400 460 420 60	Yds	0 Inches 0 0 .40 0

1,850	3	. 40
	Yds	

Inches

The total number of treated acres to date = 56.00 acres

Water Monitoring and Testing

Insufficient water flow to run tests.

Deposition

There has been approx. 10.0 acres amended for the month of October 1993.

GEORGIA-PACIFIC MCGUIRE RANCH REPORT

MONTH OF OCTOBER 1993

Monitoring and Reporting Order No. 90-154, Soil Amending Project

Week of	Ash Deposited North Area	Rainfall Details		
$ \begin{array}{r} 1 & -2 \\ 3 & -9 \\ 10 & -16 \\ 17 & -23 \\ 24 & -30 \\ 31- \end{array} $	$ \begin{array}{cccccccccccccccccccccccccccccccccccc$	¥đв	0 Inches 0 0 . 40 0	

1,850	3	.40 Inches
T,000	2	* to though
	Yds	i

The	total	number	of	treated	acres	to	date	=	56.00	acres

Water Monitoring and Testing

Insufficient water flow to run tests.

Deposition

There has been approx. 10.0 acres amended for the month of October 1993.

onth	OCTOBER 1993			
DAY		RAINFALL		PH
14		.40		
		······		
• <u> </u>		<u></u>	· · ·	
		<u></u>		
		·		
·····				
		<u></u>		<u> </u>
				<u></u>
				· · ·
			· · ·	
,				<u></u>
			-	<u> </u>
			-	
			-	

Month <u>OCTC</u>) BER 1993				
DAY		RAINFALL		PH	
14		. 40			-
		·			-+
			-		+ :
·		<u> </u>			
		<u></u>			+
<u> </u>			. '		
					1
				· · · · · ·	1 1 1
<u></u>		<u></u>		<u></u>	
		·			1
				-=	4 1 1 1
, ,	· .				
					-
				··	; ; ;
		<u></u>			; ; ; ;
					• • • • •
					1 !

.



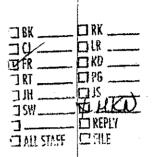
Georgia Pacific Corporation

90 West Redwood Avenue Fort Bregg, California 95437-3471 Telephow Rott 9644654 LITY CONTROL BOARD REGION 1

DEC 2 1 '93 -

December 15, 1993

Mr. Mark Neely North Coast Regional Water Quality Control Board 5550 Skylane Boulevard, Suite A Santa Rosa, CA. 95403



Dear Mr. Neely:

Enclosed is the <u>November 1993</u> Monitoring Report for Georgia-Pacific Corporation at Fort Bragg (Little Valley) California, as per our Monitoring and Reporting Program No. 91-121.

There has been no activity for the month of November at the Little Valley site.

When we resume activity we will continue to use the Best Management Practices as we have in the past. This consists specifically of maintaining a 50 ft. set-back from stream areas and refraining from amending activities on high winds days.

If you have any questions, please contact me at 964-5651.

Sincerely,

an

Larry L. Lake Environmental Coordinator Fort Bragg Operations



Georgia Pacific Corporation

90 West Redwood Avenue Fort Bragg, California 95437-3471 Telephowy Rot Boasbacht Y CONTROL BOARD REGION 1

DEC 2 1 '93

December 15, 1993

Mr. Mark Neely North Coast Regional Water Quality Control Board 5550 Skylane Boulevard, Suite A Santa Rosa, CA. 95403

⊐ BK	
ĪRT	
ןון ב זגע גענ	FILKO
	C FILE

Dear Mr. Neely:

Enclosed is the <u>November 1993</u> Monitoring Report for Georgia-Pacific Corporation at Fort Bragg (Little Valley) California, as per our Monitoring and Reporting Program No. 91-121.

There has been no activity for the month of November at the Little Valley site.

When we resume activity we will continue to use the Best Management Practices as we have in the past. This consists specifically of maintaining a 50 ft. set-back from stream areas and refraining from amending activities on high winds days.

If you have any questions, please contact me at 964-5651.

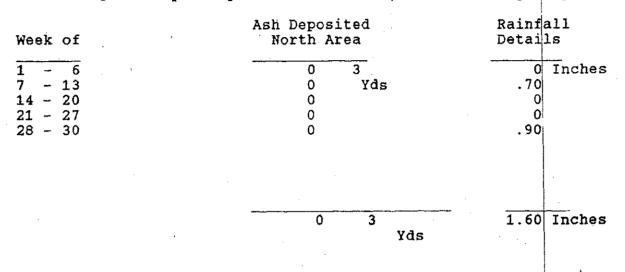
Sincerely,

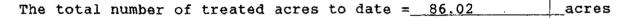
Larry L. Lake Environmental Coordinator Fort Bragg Operations

GEORGIA-PACIFIC LITTLE VALLEY REPORT

MONTH OF NOVEMBER 1993

Monitoring and Reporting Order No. 90-154, Soil Amending Project





Water Monitoring and Testing

Due to no activity for the 1993 year no samples taken.


Deposition

No ash deposited for the month of November 1993.

GEORGIA-PACIFIC LITTLE VALLEY REPORT

MONTH OF NOVEMBER 1993

Monitoring and Reporting Order No. 90-154, Soil Amending Project



The total number of treated acres to date = <u>86.02</u> _____acres

Water Monitoring and Testing

Due to no activity for the 1993 year no samples taken.

Deposition

No ash deposited for the month of November 1993.

fonth_	November 1993		
DAY		RAINFALL	PH
11		. 70	
29		. 50	
30		. 40	·
···_··································			
		· ·	
			·
<u> </u>			
	· · ·		······
-		<u> </u>	······
·			·
·		<u> </u>	
<u></u>			
		<u></u>	
			· · ·
		<u> </u>	au t 1920 - 17,1920 - 17,1920 - 1,<u>−444</u>

fonth	November 1993		
DAY		RAINFALL	PH
11		. 70	
29		. 50	
30		. 40	<u>_</u>
		· · ·	
		·	
<u> </u>			
			· · · · · · · · · · · · · · · · · · ·
	•		<u> </u>
-			<u></u>
			*
			·
		·	
•			-
		<u> </u>	
		·	
······································			

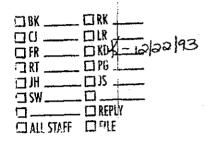


90 West Redwood Avenue Fort Bragg, California 95437-3471 Telephone (704) 964 FF51 CONTROL BOARD REGION 1

DEC 21 '93

December 15, 1993

Mr. Mark Neely North Coast Regional Water Quality Control Board 5550 Skylane Boulevard, Suite A Santa Rosa, CA. 95403



Dear Mr. Neely:

Enclosed is the <u>November 1993</u> Monitoring Report for Georgia-Pacific Corporation at Fort Bragg (McGuire Raach) California, as per our Monitoring and Reporting Program Nov. 92-26.)

There has been no amending activities for the month of November at the McGuire Ranch site.

We are using the drainage controls and management practices outlined in Order No. 92-26 of our Waste Discharge Requirements, which consists of retention of a minimum 50 foot buffer between incorporation activities and any watercourse.

If you have any questions, please contact me at 964-5651.

Sincerely,

am

Larrý L. Lake Environmental Coordinator Fort Bragg Operations

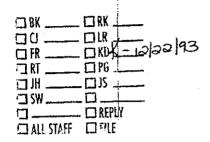


90 West Redwood Avenue Fort Bragg, California 95437-3471 Telephone, (704) 964-9651 CONTROL BOARD REGION 1

DEC 2 1 '93

December 15, 1993

Mr. Mark Neely North Coast Regional Water Quality Control Board 5550 Skylane Boulevard, Suite A Santa Rosa, CA. 95403



Dear Mr. Neely:

Enclosed is the <u>November 1993</u> Monitoring Report for Georgia-Pacific Corporation at Fort Bragg (McGuire Ranch) California, as per our Monitoring and Reporting Program Nov. 92-26.)

There has been no amending activities for the month of November at the McGuire Ranch site.

We are using the drainage controls and management practices outlined in Order No. 92-26 of our Waste Discharge Requirements, which consists of retention of a minimum 50 foot buffer between incorporation activities and any watercourse.

If you have any questions, please contact me at 964-5651.

Sincerely,

and

Larrý L. Lake Environmental Coordinator Fort Bragg Operations

MONTH OF NOVEMBER 1993

Monitoring and	l Reporting	Order No.	90-154	, Soil	Amending Project
Week of		Ash Depos North A			Rainfall Details
$ \begin{array}{rrrrrrrrrrrrrrrrrrrrrrrrrrrrrrrrrrrr$		390 445 450 500 200	3	Yds	0 Inches .70 0 .90
		2485	3	Yds	1.60 Inches

The total number of treated acres to date = <u>56.00</u> acres

Water Monitoring and Testing

No samples collected for the month of November. Insufficient flows.

Deposition

There has been no amending activities for the month of November. Winter stockpiling has begun and the ash is stockpiled in area #5, which is the same area as the 92/93 winter area.

MONTH OF NOVEMBER 1993

Monitoring	and Reporting	g Order No. 90	-154, Soil A	mending Project
Week of		Ash Deposit North Are		Rainfall Details
$ \begin{array}{r} 1 & - & 6 \\ 7 & - & 13 \\ 14 & - & 10 \\ 21 & - & 27 \\ 28 & - & 30 \end{array} $		390 3 445 450 500 200	Yds	0 Inches .70 0 .90
		2485	3 Yds	1.60 Inches

The total number of treated acres to date = <u>56.00</u> acres

Water Monitoring and Testing

No samples collected for the month of November. Insufficient flows.

Deposition

There has been no amending activities for the month of November. Winter stockpiling has begun and the ash is stockpiled in area #5, which is the same area as the 92/93 winter area.



Georgia Pacific Corporation Ver West Request Avegue

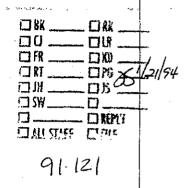
V90-West-Redwood Avenue Fold Bragg, California 95437-3471 Velophena (700) 964-5481

BEUIUN 4

JAH 20184

January 15, 19984

Mr. Mark Neely North Coast Regional Water Quality Control Board 5550 Skylane Boulevard, Suite A Santa Rosa, CA. 95403



Dear Mr. Neely:

Enclosed is the <u>December 1993</u> Monitoring Report for Georgia-Facific Corporation at Fort Bragg (Little Valley) California, as per our Monitoring and Reporting Program No. 91-121.

There has been no activity for the month of December at the Little Valley site.

When we resume activity we will continue to use the Best Management Practices as we have in the past. This consists specifically of maintaining a 50 ft. set-back from stream areas and refraining from amending activities on high winds days.

If you have any questions, please contact me at 964-5651.

Sincerely,

Larry^LL. Lake Environmental Coordinator Fort Bragg Operations

90 W. Redwood Avenue Fort Bragg, CA. 95437 (707) 964-5651

Month December 1993

DAY	RAINFALL	• •	PH
4	.10		
7	. 35		
8	1.40		
9	. 20		·
10	.15		
11	.25	·	-
12	1.30		
14	1.35		
15	. 25		
31	.15		·
	0		
	0		
<u></u>	0		<u></u>
			·····
			· · · · · · · · · · · ·
	<u> </u>	·	
	<u> </u>		
	· · ·	· .	·····
	<u> </u>		
······································			

GEORGIA-PACIFIC LITTLE VALLEY REPORT

MONTH OF DECEMBER 1993

Monitoring and Reporting Order No. 90-154, Soil Amending Project


Week of	Ash Depos North A		Rainfall Details
$ \begin{array}{rrrrrrrrrrrrrrrrrrrrrrrrrrrrrrrrrrrr$	0 0 0 0 0	3 Yds	.10 Inches 2.35 2.90 0 .15
· · · · · · · · · · · · · · · · · · ·	0	3 Yås	5.50 Inches
The total number of	f treated acres t	o date = <u>86.02</u>	acres

Water Monitoring and Testing

Due to no activity for the 1993 year no samples taken.

Deposition

No ash deposited for the month of December 1993.



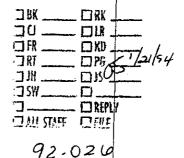


90 West Redwood Avenue For Beato, Celifornia 954373471 Telephone (707) 9645651 CONTROL BOARD BECION 1

JA120 94

January 15, 19934

Mr. Mark Neely North Coast Regional Water Quality Control Board 5550 Skylane Boulevard, Suite A Santa Rosa, CA. 95403



Dear Mr. Neely:

Enclosed is the <u>December 1993</u> Monitoring Report for Georgia-Pacific Corporation at Fort Bragg (McGuire Ranch) California, as per our Monitoring and Reporting Program No. 92-26.

There has been no amending activities for the month of December at the McGuire Ranch site.

We are using the drainage controls and management practices outlined in Order No. 92-26 of our Waste Discharge Requirements, which consists of retention of a minimum 50 foot buffer between incorporation activities and any watercourse.

If you have any questions, please contact me at 964-5651.

Sincerely,

Larry L. Lake Environmental Coordinator Fort Bragg Operations

MONTH OF DECEMBER 1993

Monitoring and Reporting Order No. 90-154, Soil Amending Project

Week of	Ash Deposited North Area	Rainfall Details
$ \begin{array}{r} 1 & -4 \\ 5 & -11 \\ 12 & -18 \\ 19 & -25 \\ 26 & -31 \end{array} $	300 3 250 Yds 490 470 360	.10 Inches 2.35 2.90 0 .15
	1870 3 Yds	5.50 Inches

The total number of treated acres to date = 56.00 _____acres

Water Monitoring and Testing

No samples collected for the month of December.


Deposition

There has been no amending activities for the month of December. Winter stockpiling is continuing with the ash being stockpiled in area #5, which is the same area as the 92/93 winter area.

90 W. Redwood Avenue Fort Bragg, CA. 95437 (707) 964-5651

Month December 1993

DAY		RAINFALL	•	PH
				••••
4		.10		
7	·	. 35		
8		1.40		
9		. 20		
10	. · · ·	.15		
11		. 25		
12		1.30		ļ
14		1.35		· · · ·
15		. 25		
31		.15		· · · · · ·
		·		
		<u></u>		
				<i>,</i>
			1	
				2
	,	<u></u>		<u>_</u>
<u> </u>			·	
			t.	·






90 West Redwood Avenue Fort Bragg, California 95437-3471 Telephone (707) 964-5651

> WATER QUALITY CONTROL BOARD

February 15, 1994

Mr. Mark Neely North Coast Regional Water Quality Control Board 5550 Skylane Boulevard, Suite A Santa Rosa, CA. 95403



Dear Mr. Neely:

Enclosed is the <u>January 1994</u> Monitoring Report for Georgia-Pacific Corporation at Fort Bragg (McGuire Ranch) California, as per our Monitoring and Reporting Program No. 92-26.

There has been no amending activities for the month of January at the McGuire Ranch site.

We are using the drainage controls and management practices outlined in Order No. 92-26 of our Waste Discharge Requirements, which consists of retention of a minimum 50 foot buffer between incororation activities and any watercourse.

If you have any questions, please contact me at 964-5651.

Sincerely. am OM

Larry L. Lake Environmental Coordinator Fort Bragg Operations

MONTH OF JANUARY 1994

Monitoring and Reporting Order No. 90-154, Soil Amending Project

Week of		Ash Deposited North Area			Rainfall Details	
$ \begin{array}{rrrrrrrrrrrrrrrrrrrrrrrrrrrrrrrrrrrr$	v	0 420 130 310 360 20	3	Yds	.40 Inches .70 .30 1.95 3.15 0	

1240 3 Yds 6.50 Inches

The total number of treated acres to date = 56.00 _____acres

Water Monitoring and Testing

No samples collected for the month of January.

Desposition

There has been no amending activities for the month of January. Winter stockpiling has begun and the ash is stockpiled in area #5, which is the same area as the 92/93 winter area.

90 W. Redwood Avenue Fort Bragg, CA. 95437 (707) 964-5651

Month January 1994 \mathbf{PH} DAY RAINFALL .40 1 5 .70 .30 9 21 .45 22 1.50 23 .80 24 1.00 25 .85 26 .10 27 .40 ٠

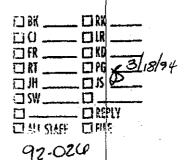


90 West Redwood Avenue Fort Bragg, California 95437-3471 Telephone (zint) \$205551 | Y CONTROL BOARD REGION 1

MAR 17 '94

March 15, 1994

Mr. Mark Neely North Coast Regional Water Quality Control Board 5550 Skylane Boulevard, Suite A Santa Rosa, CA. 95403



Dear Mr. Neely:

Enclosed is the <u>February 1994</u> Monitoring Report for Georgia-Pacific Corporation at Fort Bragg (McGuire Ranch) California, as per our Monitoring and Reporting Program No. 92-26.

There has been no amending activities for the month of February at the McGuire Ranch site.

We are using the drainage controls and management practices outlined in Order No. 92-26 of our Waste Discharge Requirements, which consists of retention of a minimum 50 foot buffer between incorporation activities and any watercourse.

If you have any questions, please contact me at 964-5651.

Sincerely,

any L. Lake

Larry L. Lake Environmental Coordinator Fort Bragg Operations

MONTH OF FEBRUARY 1994

Monitoring and Reporting Order No. 90-154, Soil Amending Project

Week of	Ash Deposited North Area		Rainfall Details	
$ \begin{array}{rrrrrrrrrrrrrrrrrrrrrrrrrrrrrrrrrrrr$	300 390 390 340 90	3 Yds	0 Inches 1.90 5.70 .85 .45	

1510 3 Yds 8.90 Inches

The total number of treated acres to date = <u>56.00</u> acres

Water Monitoring and Testing

No samples collected for the month of February.


Deposition

There has been no amending activities for the month of February. Winter stockpiling continues with the ash being stockpiled in area #5, which is the same area as the 92/93 winter area.

90 W. Redwood Avenue Fort Bragg, CA. 95437 (707) 964-5651

Month February 1994

DAY	RAINFALL		PH
6	.60		
7	1.30	·	<u>.</u>
13	. 30	,	
16	.35		
17	2.75		
18	2.00		
19	. 30		
20	. 50		
21	. 35		
27	. 20		
28	. 25		
	·		
	······		<u></u>
	······		
	······································		
			- <u></u>
	, 		<u> </u>
-			-
	· · · · · · · · · · · · · · · · · · ·		





90 West Redwood Avenue Fort Bragg, California 95437-3471 Tempheter 20084-5551 CONTROL BOARD REGION 1

AR 19 '94 ...

April 15, 1994

Mr. Mark Neely North Coast Regional Water Quality Control Board 5550 Skylane Boulevard, Suite A Santa Rosa, CA. 95403



Dear Mr. Neely:

Enclosed is the <u>March 1994</u> Monitoring Report for Georgia-Pacific Corporation at Fort Bragg (McGuire Ranch) California, as per our Monitoring and Reporting Program No. 92-26.

There has been no amending activities for the month of March at the McGuire Ranch site.

We are using the drainage controls and management practices outlined in Order No. 92-26 of our Waste Discharge Requirements, which consists of retention of a minimum 50 foot buffer between incorporation activities and any watercourse.

If you have any questions, please contact me at 964-5651.

Sincerely,

any L. Lake

Larry L. Lake Environmental Coordinator Fort Bragg Operations

MONTH OF MARCH 1994

Monitoring and Reporting Order No. 90-154, Soil Amending Project

Week of	Ash Deposited North Area		Rainfall Details	
$ \begin{array}{r} 1 & -5 \\ 6 & -12 \\ 13 & -19 \\ 20 & -26 \\ 27 & -31 \end{array} $	90 221 60 200 440	3	Yds	.20 Inches 0 .40 1.05 0

		The second s		
1011	3 -	1.65	Inches	
•	Yds			

The to	al number	of	treated	acres	to	date	= 56	.00	acres
--------	-----------	----	---------	-------	----	------	------	-----	-------

Water Monitoring and Testing

No samples collected for the month of March.


Deposition

There has been no amending activities for the month of March. Winter stockpiling continues with the ash being stockpiled in area #5, which is the same area as the 92/93 winter area.

90 W. Redwood Avenue Fort Bragg, CA. 95437 (707) 964-5651

Month<u>March 1994</u>

DAY		RAINFALL	•	PH	
5	· .	. 20			
16		. 30			
19		.10			
22		. 30			
23	•	. 25		- <u></u>	
24		. 50			
<u>.</u>				<u> </u>	
<u></u>		<u></u>			
<u></u> _					
		<u></u>		······································	
<u> </u>					•
				<u> </u>	
		<u></u>			
<u> </u>					
<u></u>					
<u></u>				·	
<u></u>			1	<u></u>	
· · · · · · · · · · · · · · · · · · ·		- <u></u>		· · · · · · · · · · · · · · · · · · ·	
				·	





90 West Redwood Avenue Font Braggy Beliania (343783477Y Telephone OWTROL BOARD REGION 1

") BK ___

ាប.

🗀 FR

コル.

:⊐s₩_

Ο.

HEV 17 '94

□RK

⊟KD.

D IS Ø

Ω.

DMI STAFF DELLE

92.026

- 🗖 REPLY

DPG 15

May 13, 1994

Mr. Mark Neely North Coast Regional Water Quality Control Board 5550 Skylane Boulevard, Suite A Santa Rosa, CA. 95403

Dear Mr. Neely:

Enclosed is the <u>April 1994</u> Monitoring Report for Georgia-Pacific Corporation at Fort Bragg (McGuire Ranch) California, as per our Monitoring and Reporting Program No. 92-26.

There has been no amending activities for the month of April at the McGuire Ranch site.

We are using the drainage controls and management practices outlined in Order No. 92-26 of our Waste Discharge Requirements, which consists of retention of a minimum 50 foot buffer between incorporation activities and any watercourse.

If you have any questions, please contact me at 964-5651.

Sincerely,

any L. Lake

Larry L. Lake Environmental Coordinator Fort Bragg Operations

cc: T.G. Ray

MONTH OF APRIL 1994

Monitoring and Reporting Order No. 90-154, Soil Amending Project

Week of	Ash Deposited North Area		Rainfall Details
$ \begin{array}{rrrrrrrrrrrrrrrrrrrrrrrrrrrrrrrrrrrr$	80 3 270 150 160 380	Yds	0 Inches .50 0 0 2.25
	1040 3		2.75 Inches

Yds

The total number of treated acres to date = <u>56.00</u>____acres

Water Monitoring and Testing

No samples collected for the month of April.


Deposition

There has been no amending activities for the month of April. Winter stockpiling continues with the ash being stockpiled in area #5, which is the same area as the 92/93 winter area.

90 W. Redwood Avenue Fort Bragg, CA. 95437 (707) 964-5651

Month April 1994

DAY	RAINFALL		PH
8	.40		
9	.10		
24	1.75		
25	. 50		
		,	
	·		
<u> </u>	· · · · · · · · · · · · · · · · · · ·		
	- <u></u>		
_ 			
<u> </u>	- <u></u>		
<u></u>	·		
	<u></u>		
	- <u></u>		
<u></u>			
	- <u></u>		
<u></u>	· · · · · · · · · · · · · · · · · · ·		
	· · · · · · · · · · · · · · · · · · ·		
	•		
<u> </u>	· · · · · · · · · · · · · · · · · · ·		
	·	· ·	·
			ļ



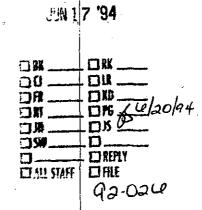


90 West Redwood Avenue Fort Bragg, California 95437-3471 Telephone **1000 1994 5431** HLL I Y

CONTROL BOARD REGION 1

June 15, 1994

Mr. Mark Neely North Coast Regional Water Quality Control Board 5550 Skylane Boulevard, Suite A Santa Rosa, CA. 95403



Dear Mr. Neely:

Enclosed is the <u>May 1994</u> Monitoring Report for Georgia-Pacific Corporation at Fort Bragg (McGuire Ranch) California, as per our Monitoring and Reporting Program No. 92-26.

There has been no amending activities for the month of May at the McGuire Ranch site. Amending activities will continue in June, weather permitting.

We are using the drainage controls and management practices outlined in Order No. 92-26 of our Waste Discharge Requirements, which consists of retention of a minimum 50 foot buffer between incorporation activities and any watercourse.

If you have any questions, please contact me at 964-5651.

Sincerely,

any L. Lah

Larry L. Lake Environmental Coordinator Fort Bragg Operations

cc: T.G. Ray

MONTH OF MAY 1994

Monitoring and Reporting Order No. 90-154, Soil Amending Project

Week of	Ash Deposited North Area		Rainfall Details
$ \begin{array}{rrrrrrrrrrrrrrrrrrrrrrrrrrrrrrrrrrrr$	0 300 180 430 0	Yds	1.0 Inches 0 .60 0
	910 3		1.60 Inches

Yds

. ou inches

The	total	number	of	treated	acres	to	date	=_	56.00	acres
-----	-------	--------	----	---------	-------	----	------	----	-------	-------

Water Monitoring and Testing

No samples collected for the month of May.

Deposition


There has been no amending activities for the month of May. Winter stockpiling continues with the ash being stockpiled in area #5, which is the same area as the 92/93 winter area.

90 W. Redwood Avenue Fort Bragg, CA. 95437 (707) 964-5651

Month<u>May 1994</u>

DAY		RAINFALL		рн
5		1.0		·
15		. 25		· · · · · · · · · · · · · · · · · · ·
16		.35		

		· ·		
······		······································		
		<u> </u>		
		<u> </u>	н. - С	
······································				
<u> </u>				· · · · · · · · · · · · · · · · · · ·
<u></u>				
·				
				·····
-* *		<u></u>		
	•			





Georgia Pacific Corporation

90 West Redwood Avenue Fort Bragg, Celifornia 654379471 Telephohe (707) 964-565 CONTROL BOARD REGION 1

则 15 94

□111 -□10 -

口刻____

DIR.

ЦЮ.

DPG-L

口以供

Q2 02 0

_ there

71

July 13, 1994

Mr. Mark Neely North Coast Regional Water Quality Control Board 5550 Skylane Boulevard, Suite A Santa Rosa, CA. 95403

Dear Mr. Neely:

Enclosed is the <u>June 1994</u> Monitoring Report for Georgia-Pacific Corporation at Fort Bragg (McGuire Ranch) California, as per our Monitoring and Reporting Program No. 92-26.

There has been no amending activities for the month of June at the McGuire Ranch site. Amending activities will continue in July, weather permitting.

We are using the drainage controls and management practices outlined in Order No. 92-26 of our Waste Discharge Requirements, which consists of retention of a minimum 50 foot buffer between incorporation activities and any watercourse.

If you have any questions, please contact me at 964-5651.

Sincerely,

an

Larry L. Lake Environmental Coordinator Fort Bragg Operations

GEORGIA-PACIFIC MCGUIRE RANCH REPORT

MONTH OF JUNE 1994

Monitoring and Reporting Order No. 90-154, Soil Amending Project

Week of	Ash Depc North			Rainfall Details	
$ \begin{array}{rrrrrrrrrrrrrrrrrrrrrrrrrrrrrrrrrrrr$	120 0 260 480 180		Yds		
	1060	3	Yds	.20 Inches	
The total number of treate	ed acres	to date	=56.00	acres	
Water Monitoring and Testi	ing				

No samples collected for the month of June.


Deposition

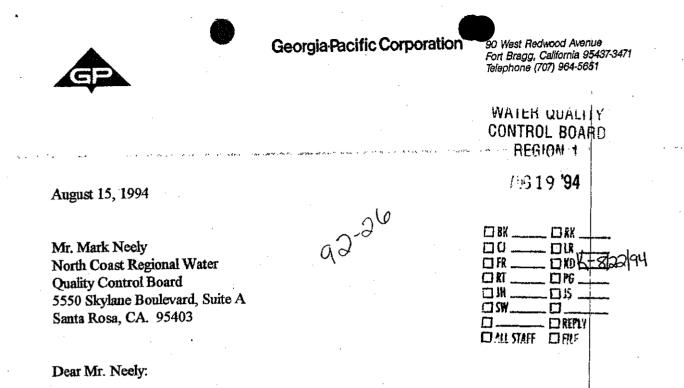
There has been no amending activities for the month of June. Winter stockpiling continues with the ash being stockpiled in area #5, which is the same area as the 92/93 winter area.

90 W. Redwood Avenue Fort Bragg, CA. 95437 (707) 964-5651

Month June 1994

DAY		RAINFALL		PH
6	· .	.20	-	· · ·
<u></u>		·	-	······································
			-	· · · · · · · · · · · · · · · · · · ·
·		<u></u>	•	
. <u></u>				·
			, · · ·	
			· ·	
<u> </u>				
				<u></u>
· · · · · · · · · · · ·				





Enclosed is the July 1994 Monitoring Report for Georgia-Pacific Corporation at Fort Bragg (McGuire Ranch) California, as per our Monitoring and Reporting Program No. 92-26.

Amending activities have began for 1994 in the month of July. The total acreage amended for July is approximately 20 acres.

We are using the drainage controls and management practices outlined in Order No. 92-26 of our Waste Discharge Requirements, which consists of retention of a minimum 50 foot buffer between incorporation activities and any watercourse.

If you have any questions, please contact me at 961-3350.

Sincerely,

Larry L. Lake Environmental Coordinator Fort Bragg Operations cc: T.G. Ray

GEORGIA-PACIFIC MCGUIRE RANCH REPORT

MONTH OF JULY 1994

Monitoring and Reporting Order No. 90-154, Soil Amending Project

Week of	Ash Deposited	Rainfall
1 - 2	40	0 Inches
3 -9	110 Yds	0
10 - 16	210	0
17 - 23	200	0
24-31	230	0
		s.
	790 3	0 Inches
	Vde	

Y ds

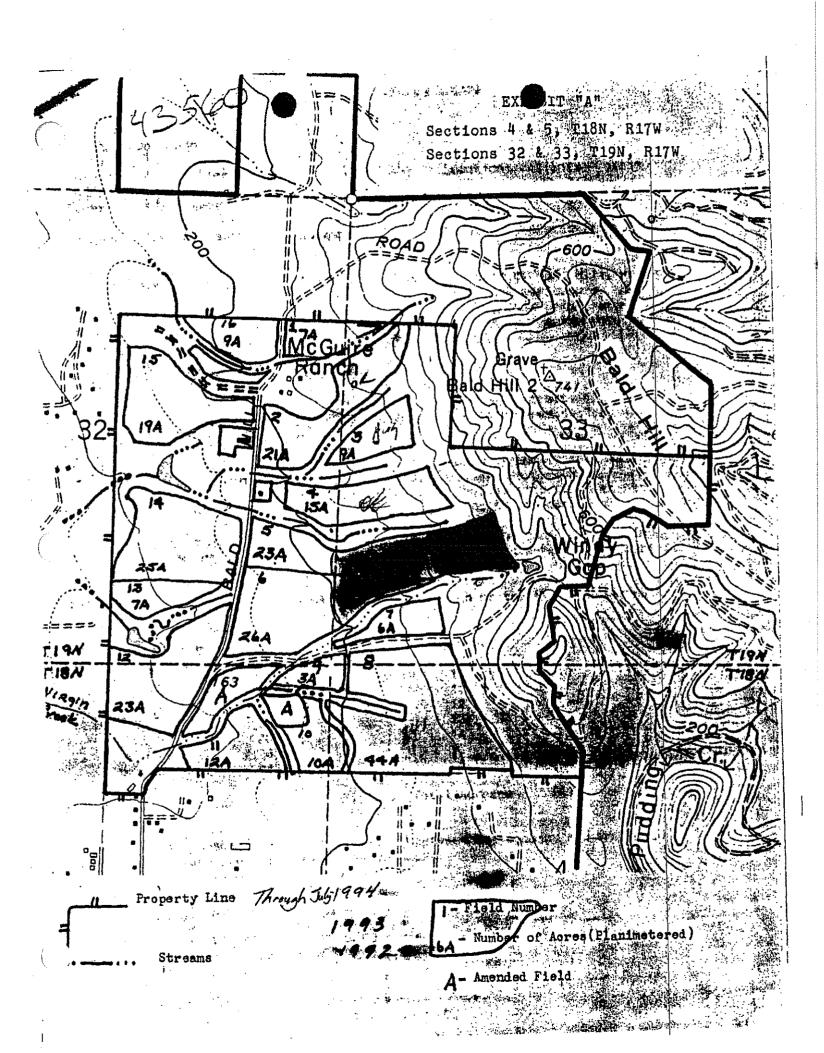
The total number of treated acres to date = <u>76.00</u> acres

Water Monitoring and Testing

No samples collected for the month of July.

Deposition

Amending activities have begun in July for 1994. The total acreage amended in the month of July is approximetaly 20 acres.



90 W. Redwood Avenue Fort Bragg, CA. 95437 (707) 964-5651

Month July 1994

DAY

<u>RAINFALL</u>

1. 2. 3. 4. 5. 6. 7. 8. **9**. 10. 11. 12. 13. 14. 15. 16. 17. 18. 19. 20. 21. 22. 23. 24. 25. 26. 27. 28. 29. 30. 31.



Georgia Pacific Corporation

90 West Redwood Avenue Fort Bragg, California 95437-3471 Telephone (707) 964-5651

> > SEP 16 '94

September 15, 1994

Mr. Mark Neely North Coast Regional Water Quality Control Board 5550 Skylane Boulevard, Suite A Santa Rosa, CA. 95403

. OX ាប់. Пķ] FR The 19/19/94 **JRT ј**Ж 口伤 15W. U. 口給出 1.11 (145) _____ c∎ ¢ 92-026

Dear Mr. Neely:

Enclosed is the <u>August1994</u> Monitoring Report for Georgia-Pacific Corporation at Fort Bragg (McGuire Ranch) California, as per our Monitoring and Reporting Program No. 92-26.

Amending activities are continuing for the month of August, 1994. The total acreage amended for August is approximately 2 acres.

We are using the drainage controls and management practices outlined in Order No. 92-26 of our Waste Discharge Requirements, which consists of retention of a minimum 50 foot buffer between incorporation activities and any watercourse.

If you have any questions, please contact me at 961-3350.

Sincerely,

Larry L. Lake Environmental Coordinator Fort Bragg Operations

GEORGIA-PACIFIC MCGUIRE RANCH REPORT

MONTH OF AUGUST 1994

Monitoring and Reporting Order No. 90-154, Soil Amending Project

Week of	Ash Deposited North Area	Rainfall <u>Details</u>
1 - 6	200	0 Inches
7 - 13	100 Yds	0
14 - 20	110	0
21 - 27	30	0
28 - 31	0	0

440 3 Yds 0 Inches

The total number of treated acres to date = 78.00 acres

Water Monitoring and Testing

No samples collected for the month of August.

Deposition

Amending activities are continuing for August 1994, with total acreage amended in the month of August at approximetaly 2 acres.

90 W. Redwood Avenue Fort Bragg, CA. 95437 (707) 964-5651

Month August 1994

DAY_	RAINFALL
1.	N/A
2.	N/A
3	N/A
4.	N/A
5	N/A
6.	N/A
7	N/A
8	N/A
9	N/A
10.	N/A
<u>11.</u> `	N/A
12.	<u>N/A</u>
13	N/A
14.	N/A
15.	N/A
16	N/A.
17	N/A
18.	N/A
19.	N/A
20.	N/A
21.	<u>N/A</u>
22.	N/A
23.	N/A
24	N/A
25.	<u>N/A</u>
26,	N/A
27,	N/A
28.	N/A
29.	<u>N/A</u>
30.	N/A
31.	<u>N/A</u>

GEORGIA-PACIFIC McGUIRE RANCH REPORT

MONTH OF OCTOBER 1994

Monitoring and Reporting Order No. 90-154, Soil Amending Project

	Ash Deposited	Rainfall
Week of	North Area	Details
-1		0 Inches
2 - 8	260 Yds.	0
9 - 15	120	0
16 - 22	180	0
23 - 29	100	.30
30 - 31	50	0
	710 3	.30 Inches
	Yds.	.50 menes
	I dS.	

The total number of treated acres to date = $_{78.00}$ acres

Water Monitoring and Testing

No samples collected for the month of October.

Deposition

There has been no amending activities for the month of October at the McGuire Ranch Site.

90 W. Redwood Avenue Fort Bragg, CA 95437 (707) 964-5651

Rainfall for the Month of October 1994

DAY	-	RAINFALL
1,		<u>N/A</u>
2.		<u>N/A</u>
3,	-	<u>N/A</u>
4.		<u>N/A</u>
5.		<u>N/A</u>
6.		<u>N/A</u>
7.		<u>N/A</u>
8.	· · · · ·	<u>N/A</u>
9.	-	N/A
10,		N/A
11.		<u>N/A</u>
12.		N/A
13.		. <u>N/A</u>
14,		<u>N/A</u>
<u>15.</u>		<u>N/A</u>
<u> </u>		<u>N/A</u>
17.		N/À
18,	×	<u>N/A</u>
<u>19.</u>		<u>N/A</u>
20		<u>N/A</u>
21,		N/A
22		<u>N/A</u>
23.		<u>N/A</u>
24,		<u>N/A</u>
25,		<u>N/A</u>
26.		<u>N/A</u>
27.	. *	<u> </u>
28.		.30
29,	·	<u>N/A</u>
30.		<u>N/A</u>
31.	-	<u>N/A</u>

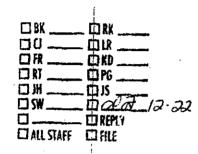


Georgia Pacific Corporation

90 West Redwood Avenue Fort Bragg, California 95437-3471 Telephone (707) 964-5651

CONTROL BOARD

DEC 15 '94



December 14, 1994

Mr. Mark Neely North Coast Regional Water Quality Control Board 5550 Skylane Boulevard, Suite A Santa Rosa, CA 95403

Dear Mr. Neely:

Enclosed is the <u>November 1994</u> Monitoring Report for Georgia-Pacific Corporation at Fort Bragg (McGuire Ranch) California, as per our Monitoring and Reporting Program No. 92-26.

There has been no amending activities for the month of November at the McGuire Ranch Site.

We are using the drainage controls and management practices outlined in Order NO. 92-26 of our Waste Discharge Requirements, which consists of retention of a minimum 50 foot buffer between incorporation activities and any watercourse.

If you have any questions, please contact me at 961-3350.

Sincerely,

ala 0 M

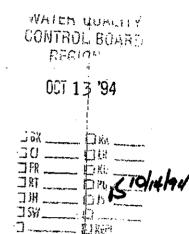
Larry L. Lake Environmental Coordinator Fort Bragg Operations

LLL/Iw



Georgia Pacific Corporation

90 West Redwood Avenue Fort Bragg, California 95437-3471 Telephone (707) 964-5651



October 12, 1994

Mr. Mark Neely North Coast Regional Water Quality Control Board 5550 Skylane Boulevard, Suite A Santa Rosa, CA 95403

92-024

口出版

Dear Mr. Neely:

Enclosed is the <u>September 1994</u> Monitoring Report for Georgia-Pacific Corporation at Fort Bragg (McGuire Ranch) California, as per our Monitoring and Reporting Program No. 92-26.

The area has been incorporated and planted with grass seed in the month of September 1994. No further amending activities will be conducted for 1994. No vehicles or equipment will pass over the amended area until a cover crop is established.

We are using the drainage controls and management practices outlined in Order NO. 92-26 of our Waste Discharge Requirements, which consists of retention of a minimum 50 foot buffer between incorporation activities and any watercourse.

If you have any questions, please contact me at 961-3350.

Sincerely,

Lang L. Lahr

Larry L. Lake Environmental Coordinator Fort Bragg Operations

LLL/lw

GEORGIA-PACIFIC McGUIRE RANCH REPORT

MONTH OF SEPTEMBER 1994

Monitoring and Reporting Order No. 90-154, Soil Amending Project

	Ash Deposited	Rainfall
Week of	North Area	<u>Details</u>
1 - 3	. 40	0 Inches
4 - 10	90 Yds.	0
11 - 17	70	• 0
18 - 24	7	0
25 - 30		
	207 3	0 Inches
	Yds.	

The total number of treated acres to date = $_{78.00}$ _acres

Water Monitoring and Testing

No samples collected for the month of September.

Deposition

The area has been incorporated and planted with grass seed in the month of September 1994. No further amending activities will be conducted for 1994. No vehicles or equipment will pass over the amended area until a cover crop is established.

90 W, Redwood Avenue Fort Bragg, CA 95437 (707) 964-5651

Rainfall for the Month of September 1994

DAY		RAINFALL
1.		<u>N/A</u>
2.		<u>N/A</u>
3.		<u> </u>
4.		<u>N/A</u>
5.		N/A
6.		<u>N/A</u>
7.		N/A
8.		N/A
9.		<u>N/A</u>
10.		<u>N/A</u>
11.		N/A
12.		<u>N/A</u>
13		<u>N/A</u>
14.	-	N/A
15.		N/A
16		<u>N/A</u>
17.		<u>N/A</u>
18.		<u>N/A</u>
19		N/A
20.	ч.	N/A
21		<u>N/A</u>
22		<u>N/A</u>
23		<u>N/A</u>
24		<u>N/A′</u>
25.		<u>N/A</u>
26.		<u>N/A</u>
27		<u>N/A</u>
28	,	<u>N/A</u>
29.		<u>N/A</u>
30.		<u>N/A</u>
31.		N/A

<u> </u>
1.
2.
3.
4
5.
6.
7
8.
9.
10
11.
12.
13
14
15.
16
17
<u> </u>
19.
20.
21.
22.
23.
24
25.
26.
27
28
29
30,

GEORGIA-PACIFIC McGUIRE RANCH REPORT

MONTH OF NOVEMBER 1994

Monitoring and Reporting Order No. 90-154, Soil Amending Project

	Ash Deposited	Rainfall
Week of	North Area	Details
1 - 5	150	1.25 Inches
6 - 12	200 Yds.	.70
13 - 19	60	1.25
20 - 26	180	1.70
27 - 30		.20
	·	
	590 s	5.10 Inches
	Yds.	

The total number of treated acres to date = $\underline{78.00}$ acres

Water Monitoring and Testing

No samples collected for the month of November.

Deposition

There has been no amending activities for the month of November at the McGuire Ranch Site.





90 W. Redwood Avenue Fort Bragg, CA 95437 (707) 964-5651

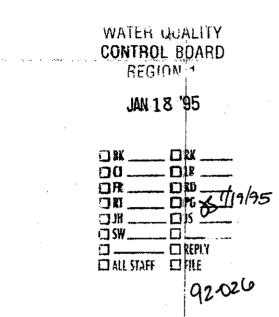
Rainfall for the Month of November 1994

DAY		RAINFALL
1.	- :	N/A
2,		.25
3.		<u>N/A</u>
4,		<u>N/A</u>
5.		1.0
6.		.30
7.		<u>N/A</u>
8		<u>N/A</u>
9.		<u>N/A</u>
10		40
11.		<u> </u>
12		<u> </u>
13.		<u>N/A</u>
14		<u> </u>
<u> </u>	·	.65
16		.20
17		.40
18		<u>N/A</u>
19		<u>N/A</u>
20		<u> </u>
21		<u> </u>
22.		<u>N/A</u>
23.		<u>N/A</u>
24		<u>N/A</u>
25		1.20
<u>26.</u>		.50
27.		.20
28		<u>N/A</u>
29		<u>N/A</u>
		<u>N/A</u>
31	· · · ·	



Georgia Pacific Corporation

90 West Redwood Avenue Fort Bragg, California 95437-3471 Telephone (707) 964-5651



January 13, 1995

Mr. Mark Neely North Coast Regional Water Quality Control Board 5550 Skylane Boulevard, Suite A Santa Rosa, CA 95403

Dear Mr. Neely:

Enclosed is the <u>December 1994</u> Monitoring Report for Georgia-Pacific Corporation at Fort Bragg (McGuire Ranch) California, as per our Monitoring and Reporting Program No. 92-26.

There has been no amending activities for the month of December at the McGuire Ranch Site.

We are using the drainage controls and management practices outlined in Order NO. 92-26 of our Waste Discharge Requirements, which consists of retention of a minimum 50 foot buffer between incorporation activities and any watercourse.

If you have any questions, please contact me at 961-3350.

Sincerely,

any

Larry L. Lake Environmental Coordinator Fort Bragg Operations

LLL/lw

GEORGIA-PACIFIC McGUIRE RANCH REPORT

MONTH OF DECEMBER 1994

Monitoring and Reporting Order No. 90-154, Soil Amending Project

	Ash Deposited	Rainfall Details
Week of	North Area	
1 - 3	310	.20 Inches
4 - 10	250 Yds.	.95
11 - 17	230	3.45
18 - 24	220	.25
25 - 31	50	1.00
	1,060 3	5.85 Inches
	Yds.	1

The total number of treated acres to date = $\underline{78.00}$ acres

Water Monitoring and Testing

No samples collected for the month of December.


Deposition

There has been no amending activities for the month of December at the McGuire Ranch Site.

90 W. Redwood Avenue Fort Bragg, CA 95437 (707) 964-5651

Rainfall for the Month of December 1994

DAY	RAINFALL
<u> </u>	<u>N/A</u>
2.	N/A
3	.20
4	.60
5	.20
6	<u>N/A</u>
7	N/A
8	.15
9	<u>N/A</u>
10.	N/A
11.	.70
12.	1.55
13	.20
14	.50
15.	.25
16	.25
17	<u>N/A</u>
18	.15
19	<u>N/A</u>
20	<u>N/A</u>
21	<u>N/A</u>
22,	<u>N/A</u>
23	<u>N/A</u>
24	.10
25	<u>N/A</u>
26.	<u>N/A</u>
27	<u>N/A</u>
28	1.00
29	<u>N/A</u>
30	<u>N/A</u>
31	<u>N/A</u>



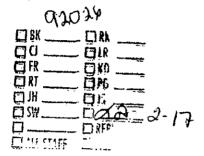


Georgia Pacific Corporation Georgia-Pacific West, Inc. A wholly owned subsidiary

90 West Redwood Avenue Fort Bragg, California 95437-3471 Telephone (707) 964-5651

> WATER QUILLER CONTROL BOARD

> > FEB16 '95



February 13, 1995

Mr. Mark Neely North Coast Regional Water Quality Control Board 5550 Skylane Boulevard, Suite A Santa Rosa, CA 95403

Dear Mr. Neely:

Enclosed is the <u>January 1995</u> Monitoring Report for Georgia-Pacific West, Inc. at Fort Bragg (McGuire Ranch) California, as per our Monitoring and Reporting Program No. 92-26.

There has been no amending activities for the month of January at the McGuire Ranch Site.

We are using the drainage controls and management practices outlined in Order NO. 92-26 of our Waste Discharge Requirements, which consists of retention of a minimum 50 foot buffer between incorporation activities and any watercourse.

If you have any questions, please contact me at 961-3350.

Sincerely,

Larry L. Lake

Larry L. Lake Environmental Coordinator Fort Bragg Operations

GEORGIA-PACIFIC McGUIRE RANCH REPORT

MONTH OF JANUARY 1995

Monitoring and Reporting Order No. 90-154, Soil Amending Project

	Ash Deposited	Rainfall
Week of	North Area	Details
1 - 7	130	3.30 Inches
8 - 14	120 Yds.	10.10
15 - 21	40	1.10
22 - 28	90	3.55
29 - 31	70	1.80
	450 3	19.85 Inches
	Yds.	

The total number of treated acres to date = $\underline{78.00}$ acres

Water Monitoring and Testing

No samples collected for the month of January.

Deposition

There has been no amending activities for the month of January at the McGuire Ranch Site.

GEORGIA-PACIFIC WEST, INC. 90 W. Redwood Avenue Fort Bragg, CA 95437 (707) 964-5651

Rainfall for the Month of January 1995

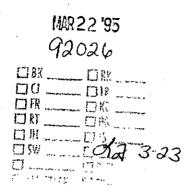
DAY		RAINFALL
1.	·	20
2.		.50
3.		N/A
4.		.50
5		.70
6.		<u>N/A</u>
7	·	1.40
8.		1.50
9.		3.65
10.		.65
11.		.50
12		1.00
13.		1.25
14.		1.55
15.		.45
16		<u>N/A</u>
17		<u>N/A</u>
		N/A
<u> 19: </u>		N/A
20.		.65
21.		N/A
22.		1.10
23.		<u>N/A</u>
24.	· · · ·	<u>N/A</u>
25.		.45
26.		<u>N/A</u>
27.		1.50
28.		.50
29.		N/A
30.		1.50
31		.30
		····



Georgia Pacific Corporation

Georgia-Pacific West, Inc. A wholly owned subsidiary 90 West Redwood Avenue Fort Bragg, California 95437-3471 Telephone (707) 964-5651

> CONTROL LOAN BEGINN



MARCH February-16, 1995

Mr. Mark Neely North Coast Regional Water Quality Control Board 5550 Skylane Boulevard, Suite A Santa Rosa, CA 95403

Dear Mr. Neely:

Enclosed is the <u>February 1995</u> Monitoring Report for Georgia-Pacific West, Inc. at Fort Bragg (McGuire Ranch) California, as per our Monitoring and Reporting Program No. 92-26.

There has been no amending activities for the month of February at the McGuire Ranch Site.

We are using the drainage controls and management practices outlined in Order NO. 92-26 of our Waste Discharge Requirements, which consists of retention of a minimum 50 foot buffer between incorporation activities and any watercourse.

If you have any questions, please contact me at 961-3350.

Sincerely,

Larry L. Lake

Larry L. Lake Environmental Coordinator Fort Bragg Operations

GEORGIA-PACIFIC McGUIRE RANCH REPORT

MONTH OF JANUARY 1995

Monitoring and Reporting Order No. 90-154, Soil Amending Project

	Ash Depo	sited	Rainfall
Week of	North Area		Details
1 - 4	0		1.75 Inches
5 - 11	230	Yds.	.35
12 - 18	100		.40
19 - 25	90		. 0
26 - 28	40		0
	460	3	2.50 Inches
		Yds.	

The total number of treated acres to date = $_{78.00}$ acres

Water Monitoring and Testing

No samples collected for the month of February.


Deposition

There has been no amending activities for the month of February at the McGuire Ranch Site.

GEORGIA-PACIFIC WEST, INC. 90 W. Redwood Avenue Fort Bragg, CA 95437 (707) 964-5651

Rainfall for the Month of February 1995

DAY		RAINFALL
1.		1.75
2.		N/A
3.		N/A
4		<u> </u>
5		<u>N/A</u>
<u> </u>		N/A
7		<u>N/A</u>
8.		<u>N/A</u>
9.		N/A
10		N/A
11,		.35
12.		N/A
13.	· .	.20
14		<u> </u>
<u> </u>		<u>N/A</u>
16.		<u>N/A</u>
17		N/A
18.	-	.20
<u> 19. </u>		<u>N/A</u>
20.		<u>N/A</u>
21		<u>N/A</u>
22.		<u>N/A</u>
23.		<u>N/A</u>
24		<u>N/A</u>
25		<u>N/A</u>
26		<u>N/A</u>
27		<u>N/A</u>
28.		<u>N/A</u>
29		<u>N/A</u>
<u> </u>		
31.		





Georgia-Pacific West, Inc. A wholly owned subsidiary 90 West Redwood Avenue Fort Bragg, California 95437-3471 Telephone (707) 964-5651

WAIEH GURLITA CONTROL P

April 16, 1995

Mr. Mark Neely North Coast Regional Water Quality Control Board 5550 Skylane Boulevard, Suite A Santa Rosa, CA 95403

Dear Mr. Neely:

Enclosed is the <u>March 1995</u> Monitoring Report for Georgia-Pacific West, Inc. at Fort Bragg (McGuire Ranch) California, as per our Monitoring and Reporting Program No. 92-26.

There has been no amending activities for the month of March at the McGuire Ranch Site.

We are using the drainage controls and management practices outlined in Order NO. 92-26 of our Waste Discharge Requirements, which consists of retention of a minimum 50 foot buffer between incorporation activities and any watercourse.

If you have any questions, please contact me at 961-3350.

Sincerely,

any L. Lake

Larry L. Lake Environmental Coordinator Fort Bragg Operations

cc: T.G. Ray

GEORGIA-PACIFIC McGUIRE RANCH REPORT

MONTH OF MARCH 1995

Monitoring and Reporting Order No. 90-154, Soil Amending Project

	Ash Deposited	Rainfall
Week of	North Area	Details
1 - 4	0	.95 Inches
5 - 11	30 Yds.	4.40
12 - 18	0	5.15
19 - 25	0	4.95
26 - 31	0	0
	30 3 Yds.	15.40 Inches

The total number of treated acres to date = $_{78.00}$ acres

Water Monitoring and Testing

No samples collected for the month of March.

Deposition

There has been no amending activities for the month of March at the McGuire Ranch Site.

GEORGIA-PACIFIC WEST, INC. 90 W. Redwood Avenue

90 W. Redwood Avenue Fort Bragg, CA 95437 (707) 964-5651

Rainfall for the Month of March 1995

DAY		RAINFALL
1.		<u>N/A</u>
2.		.40
3.	·	.55
4		<u>N/A</u>
		<u>N/A</u>
б		<u>N/A</u>
7.		<u>N/A</u>
8,		.40
9.		3.40
10.		.60
11		<u>N/A</u>
12.		<u>N/A</u>
13.		2,40
14		1.25
<u>15.</u>		1.50
<u> </u>		<u>N/A</u>
17.		<u>N/A</u>
18.		<u>N/A</u>
19.		<u>N/A</u>
20.		3.00
<u>21.</u>		.45
<u>22.</u>		.90
23		<u>N/A</u>
24		.60
25.		<u>N/A</u>
26.		<u>N/A</u>
27		<u>N/A</u>
<u>28.</u>		<u>N/A</u>
29.		<u>N/A</u>
30,		<u>N/A</u>
31.		<u>N/A</u>




Georgia Pacific Corporation-Georgia-Pacific West, Inc.

A wholly owned subsidiary

90 West Redwood Avenue Fort Bragg, California 95437-3471 Telephone (707) 964-5651

> WATER OUALI. CONTROL BOARD



May 15, 1995

Mr. Mark Neely North Coast Regional Water Quality Control Board 5550 Skylane Boulevard, Suite A Santa Rosa, CA 95403

Dear Mr. Neely:

Enclosed is the <u>April 1995</u> Monitoring Report for Georgia-Pacific West, Inc. at Fort Bragg (McGuire Ranch) California, as per our Monitoring and Reporting Program No. 92-26.

There has been no amending activities for the month of February at the McGuire Ranch Site.

We are using the drainage controls and management practices outlined in Order NO. 92-26 of our Waste Discharge Requirements, which consists of retention of a minimum 50 foot buffer between incorporation activities and any watercourse.

If you have any questions, please contact me at 961-3350.

Sincerely,

Lake and

Larry L. Lake Environmental Coordinator Fort Bragg Operations

cc: T.G. Ray

GEORGIA-PACIFIC McGUIRE RANCH REPORT

MONTH OF APRIL 1995

Monitoring and Reporting Order No. 90-154, Soil Amending Project

	Ash Deposited	Rainfall
Week of	North Area	Details
0 - 1	0	0 Inches
2 - 8	0 Yds.	0
9 - 15	0	0
16 - 22	50	· 0
23 - 30	260	0
	310 3	0 Inches
	Yds.	

The total number of treated acres to date = $\underline{78.00}$ acres

Water Monitoring and Testing

No samples collected for the month of April.

Deposition


There has been no amending activities for the month of April at the McGuire Ranch Site. Due to personnel changes there was no rainfall data collected for the month of April.

GEORGIA-PACIFIC WEST, INC. 90 W. Redwood Avenue

Fort Bragg, CA 95437 (707) 964-5651

Rainfall for the Month of April 1995


1. N/A 2. N/A 3. N/A 4. N/A 5. N/A 6. N/A 7. N/A 8. N/A 9. N/A 10. N/A 11. N/A 12. N/A 13. N/A 14. N/A 15. N/A 16. N/A 17. N/A 20. N/A 21. N/A 22. N/A 23. N/A 24. N/A 25. N/A 26. N/A 27. N/A 29. N/A 30. N/A	DAY		RAINFALL
$\begin{array}{c ccccccccccccccccccccccccccccccccccc$	1.		N/A
3 N/A 4 N/A 5 N/A 6 N/A 7 N/A 8 N/A 9 N/A 10 N/A 11 N/A 12 N/A 13 N/A 14 N/A 15 N/A 16 N/A 17 N/A 18 N/A 20 N/A 21 N/A 22 N/A 23 N/A 24 N/A 25 N/A 26 N/A 27 N/A 28 N/A 30 $$	2.		<u>N/A</u>
$ \begin{array}{c ccccccccccccccccccccccccccccccccccc$	3.		
$\begin{array}{c ccccccccccccccccccccccccccccccccccc$	4		N/A
$\begin{array}{c ccccccccccccccccccccccccccccccccccc$	5		<u>N/A</u>
8. N/A 10. N/A 11. N/A 12. N/A 13. N/A 14. N/A 15. N/A 16. N/A 17. N/A 18. N/A 19. N/A 20. N/A 21. N/A 22. N/A 23. N/A 24. N/A 25. N/A 26. N/A 27. N/A 28. N/A 29. N/A	<u> </u>		<u>N/A</u>
$\begin{array}{c c c c c c c c c c c c c c c c c c c $	<u> </u>		<u>N/A</u>
$\begin{array}{c c c c c c c c c c c c c c c c c c c $	8		<u>N/A</u>
$\begin{array}{c c c c c c c c c c c c c c c c c c c $	9.		<u>N/A</u>
$\begin{array}{c c c c c c c c c c c c c c c c c c c $	10.		<u>N/A</u>
$\begin{array}{c c c c c c c c c c c c c c c c c c c $	<u> </u>		<u>N/A</u>
$\begin{array}{c c c c c c c c c c c c c c c c c c c $	12.		<u>N/A</u>
$\begin{array}{c c c c c c c c c c c c c c c c c c c $			
$ \begin{array}{c c c c c c c c c c c c c c c c c c c $			
$ \begin{array}{c ccccccccccccccccccccccccccccccccccc$			
$\begin{array}{c c c c c c c c c c c c c c c c c c c $			
$ \begin{array}{c ccccccccccccccccccccccccccccccccccc$			
$ \begin{array}{c ccccccccccccccccccccccccccccccccccc$			
21. N/A 22. N/A 23. N/A 24. N/A 25. N/A 26. N/A 27. N/A 28. N/A 29. N/A 30.			
22. N/A 23. N/A 24. N/A 25. N/A 26. N/A 27. N/A 28. N/A 29. N/A 30.		•*	
23. N/A 24. N/A 25. N/A 26. N/A 27. N/A 28. N/A 29. N/A 30.			
24. N/A 25. N/A 26. N/A 27. N/A 28. N/A 29. N/A 30.			
25. N/A 26. N/A 27. N/A 28. N/A 29. N/A 30.			
26. N/A 27. N/A 28. N/A 29. N/A 30.			
27. N/A 28. N/A 29. N/A 30.			
28. N/A 29. N/A 30.			
<u> </u>			
30.			
			<u>N/A</u>
<u> </u>			
	31		





Georgia-Pacific West, Inc. A wholly owned subsidiary 90 West Redwood Avenue Fort Bragg, California 95437-3471 Telephone (707) 964-5651

> WATER 1911 CONTROL : REG



June 9, 1995

Mr. Mark Neely North Coast Regional Water Quality Control Board 5550 Skylane Boulevard, Suite A Santa Rosa, CA 95403

Dear Mr. Neely:

Enclosed is the <u>May 1995</u> Monitoring Report for Georgia-Pacific West, Inc. at Fort Bragg (McGuire Ranch) California, as per our Monitoring and Reporting Program No. 92-26.

There has been no amending activities for the month of May at the McGuire Ranch Site.

We are using the drainage controls and management practices outlined in Order NO. 92-26 of our Waste Discharge Requirements, which consists of retention of a minimum 50 foot buffer between incorporation activities and any watercourse.

If you have any questions, please contact me at 961-3350.

Sincerely,

Tany L. 1

Larry L. Lake Environmental Coordinator Fort Bragg Operations

cc: T.G. Ray

GEORGIA-PACIFIC McGUIRE RANCH REPORT

MONTH OF MAY 1995

Monitoring and Reporting Order No. 90-154, Soil Amending Project

Week of	Ash Deposited North Area	Rainfall Details
1 - 6	360	0 Inches
7 - 13	240 Yds.	0
14 - 20	0	0
21 - 27	330	0
28 - 31	80	0
	1010 3 Yds.	0 Inches

The total number of treated acres to date = $\underline{78.00}$ acres

Water Monitoring and Testing

No samples collected for the month of May.

Deposition

There has been no amending activities for the month of May at the McGuire Ranch Site.

GEORGIA-PACIFIC WEST, INC. 90 W. Redwood Avenue Fort Bragg, CA 95437 (707) 964-5651

Rainfall for the Month of May 1995

DAY		RAINFALL
1.		N/A
2		N/A
3.		N/A
4.		N/A
5.		N/A
6.		<u>N/A</u>
7.		<u>N/A</u>
8.		<u>N/A</u>
9.		<u>N/A</u>
10.	*	N/A
11.		<u>N/A</u>
12.	· ·	<u>N/A</u>
13.		<u>N/A</u>
14		<u>N/A</u>
15.		<u>N/A</u>
<u> </u>		<u>N/A</u>
<u> </u>		<u>N/A</u>
<u> 18. </u>		<u>N/A</u>
19		<u>N/A</u>
20		<u>N/A</u>
21.		<u>N/A</u>
22.	•	<u>N/A</u>
23		<u>N/A</u>
24		<u>N/A</u>
25		<u>N/A</u>
26		<u>N/A</u>
27		<u>N/A</u>
28		<u>N/A</u>
29.		<u>N/A</u>
<u> </u>		<u>N/A</u>
31		<u>N/A</u>



Georgia-Pacific West, Inc. A wholly owned subsidiary 90 West Redwood Avenue Fort Bragg, California 95437-3471 . Telephone (707) 964-5651

WA EN CONTEC REE

JUL 2

DRT DI X 7/24/95

 \Box in

9 m.

"'s W___ []

92-020

July 17, 1995

Mr. Mark Neely North Coast Regional Water Quality Control Board 5550 Skylane Boulevard, Suite A Santa Rosa, CA 95403

Dear Mr. Neely:

Enclosed is the <u>June 1995</u> Monitoring Report for Georgia-Pacific West, Inc. at Fort Bragg (McGuire Ranch) California, as per our Monitoring and Reporting Program No. 92-26.

There has been no amending activities for the month of June at the McGuire Ranch Site.

We are using the drainage controls and management practices outlined in Order NO. 92-26 of our Waste Discharge Requirements, which consists of retention of a minimum 50 foot buffer between incorporation activities and any watercourse.

If you have any questions, please contact me at 961-3350.

Sincerely,

Lang L. Lake

Larry L. Lake Environmental Coordinator Fort Bragg Operations

cc: T.G. Ray

GEORGIA-PACIFIC McGUIRE RANCH REPORT

MONTH OF JUNE 1995

Monitoring and Reporting Order No. 90-154, Soil Amending Project

	Ash Deposited	Rainfall
Week of	North Area	Details
1 - 3	60	0 Inches
4 - 10	160 Yds.	0
11 - 17	. 600	1.0
18 - 24	440	0
25 - 30	400	0
	1660 3	1.0 Inches
	Yds.	

The total number of treated acres to date = $_{78.00}$ acres

Water Monitoring and Testing

No samples collected for the month of June.

Deposition

There has been no amending activities for the month of June at the McGuire Ranch Site.

GEORGIA-PACIFIC WEST, INC. 90 W. Redwood Avenue Fort Bragg, CA 95437 (707) 964-5651

Rainfall for the Month of June 1995

1. N/A 2. N/A 3. N/A 4. N/A 5. N/A 6. N/A 7. N/A 8. N/A 9. N/A 10. N/A 12. N/A 13. N/A 14. 1.0 15. N/A 16. N/A 17. N/A 20. N/A 21. N/A 22. N/A 23. N/A 24. N/A 25. N/A 26. N/A 27. N/A 30. N/A 31. N/A	DAY	_	RAINFALL
$\begin{array}{c ccccccccccccccccccccccccccccccccccc$	1		N/A
$\begin{array}{c ccccccccccccccccccccccccccccccccccc$	2.	_	<u>N/A</u>
5. N/A $6.$ N/A $7.$ N/A $8.$ N/A $9.$ N/A $10.$ N/A $11.$ N/A $12.$ N/A $13.$ N/A $14.$ 1.0 $15.$ N/A $16.$ N/A $17.$ N/A $18.$ N/A $20.$ N/A $21.$ N/A $22.$ N/A $23.$ N/A $24.$ N/A $25.$ N/A $26.$ N/A $27.$ N/A $28.$ N/A $29.$ N/A			<u>N/A</u>
$\begin{array}{c ccccccccccccccccccccccccccccccccccc$	4.	_	<u>N/A</u>
$\begin{array}{c ccccccccccccccccccccccccccccccccccc$	5.		<u>N/A</u>
8. N/A 10. N/A 11. N/A 12. N/A 13. N/A 14. 1.0 15. N/A 16. N/A 17. N/A 18. N/A 19. N/A 21. N/A 22. N/A 23. N/A 24. N/A 25. N/A 26. N/A 27. N/A 28. N/A 30. N/A	6,	~	<u>N/A</u>
$\begin{array}{c c c c c c c c c c c c c c c c c c c $	7.		<u>N/A</u>
$\begin{array}{c c c c c c c c c c c c c c c c c c c $	8.		N/A
$\begin{array}{c c c c c c c c c c c c c c c c c c c $	9		
$\begin{array}{c c c c c c c c c c c c c c c c c c c $	10	•	<u> </u>
$\begin{array}{c c c c c c c c c c c c c c c c c c c $	11.		
$\begin{array}{c c c c c c c c c c c c c c c c c c c $	12		<u> </u>
$\begin{array}{c c c c c c c c c c c c c c c c c c c $	13		N/A
$\begin{array}{c c c c c c c c c c c c c c c c c c c $	14		1.0
$\begin{array}{c c c c c c c c c c c c c c c c c c c $	15.		N/A
$\begin{array}{c c c c c c c c c c c c c c c c c c c $	16		<u>N/A</u>
$ \begin{array}{c ccccccccccccccccccccccccccccccccccc$	17		<u>N/A</u>
$ \begin{array}{c ccccccccccccccccccccccccccccccccccc$			<u>N/A</u>
21. N/A 22. N/A 23. N/A 24. N/A 25. N/A 26. N/A 27. N/A 28. N/A 29. N/A 30. N/A	<u> 19. </u>		<u>N/A</u>
22. N/A 23. N/A 24. N/A 25. N/A 26. N/A 27. N/A 28. N/A 29. N/A 30. N/A	20		<u>N/A</u>
23. N/A 24. N/A 25. N/A 26. N/A 27. N/A 28. N/A 29. N/A 30. N/A	21.		N/A
24. N/A 25. N/A 26. N/A 27. N/A 28. N/A 29. N/A 30. N/A			N/A
25. N/A 26. N/A 27. N/A 28. N/A 29. N/A 30. N/A	23		<u>N/A</u>
26. N/A 27. N/A 28. N/A 29. N/A 30. N/A	24		<u>N/A</u>
27. N/A 28. N/A 29. N/A 30. N/A	25		<u>N/A</u>
28. N/A 29. N/A 30. N/A			N/A
29. <u>N/A</u> 30. <u>N/A</u>	27		<u>N/A</u>
<u>30.</u> <u>N/A</u>			<u>N/A</u>
	29		<u>N/A</u>
<u>N/A</u>			<u>N/A</u>
	<u> </u>		<u>N/A</u>



Georgia-Pacific West, Inc. A wholly owned subsidiary 90 West Redwood Avenue Fort Bragg, California 95437-3471 Telephone (707) 964-5651

> CONTRO: REC

> > AUG 😥 👌

August 19, 1995

Mr. Mark Neely North Coast Regional Water Quality Control Board 5550 Skylane Boulevard, Suite A Santa Rosa, CA 95403

🗆 BK ____ []" 0 GJ ____ () G XIFR ___ Di DRT ____ XP UJH ____ UJS _ DSW_____C__ 🖸 REP SPF DHU

Dear Mr. Neely:

Enclosed is the July 1995 Monitoring Report for Georgia-Pacific West, Inc. at Fort Bragg (McGuire Ranch) California, as per our Monitoring and Reporting Program No. 92-26.

There has been no amending activities for the month of July at the McGuire Ranch Site.

We are using the drainage controls and management practices outlined in Order NO. 92-26 of our Waste Discharge Requirements, which consists of retention of a minimum 50 foot buffer between incorporation activities and any watercourse.

If you have any questions, please contact me at 961-3350.

Sincerely,

Larry/L. Lake Environmental Coordinator Fort Bragg Operations

cc: P. Johnson

GEORGIA-PACIFIC MCGUIRE RANCH REPORT

MONTH OF JULY 1995

Monitoring and Reporting Order No. 90-154, Soil Amending Project

	Ash Deposited	Rainfall
Week of	North Area	Details
1 - 1	0	0 Inches
2 - 8	460 Yds.	0
9 - 15	730	0
16 - 22	320	0
23 - 29	610	0
30 - 31	100	0
	2220 3	0 Inches
	Yds.	

The total number of treated acres to date = $\underline{78.00}$ acres

Water Monitoring and Testing

No samples collected for the month of July.

Deposition

There has been no amending activities for the month of July at the McGuire Ranch Site.


GEORGIA-PACIFIC WEST, INC. 90 W. Redwood Avenue Fort Bragg, CA 95437 (707) 964-5651

Rainfall for the Month of July 1995

DAY	RAINFALL
1.	<u>N/A</u>
2.	N/A
3.	N/A
4.	<u>N/A</u>
5.	 N/A
6	N/A
7.	N/A
8.	N/A
9.	N/A
10.	N/A
11	N/A
12.	N/A
13.	<u>N/A</u>
14	N/A
15.	<u>N/A</u>
16.	<u>N/A</u>
17.	<u>N/A</u>
18	N/A
19	<u>N/A</u>
20	<u>N/A</u>
21	<u>N/A</u>
22	 <u> </u>
23.	<u>N/A</u>
24	<u>N/A</u>
25.	<u>N/A</u>
26	<u>N/A</u>
27	<u>N/A</u>
28	<u>N/A</u>
29	<u>N/A</u>
30	<u>N/A</u>
31.	<u> </u>

ASH VOLUME IN YARDS

MONTH:	Jul	1.
	1	
MON	<u> 73</u>	YDS.
TUES	4	YDS.
WED	5	170 YDS.
THURS	6	ZIO YDS.
FRI	7	80 YDS.
SAT	8	YDS.
		YDS.
MON	10	150 YDS.
TUES	11	140 YDS.
WED	12	80 YDS.
THURS	13	40 YDS.
FRI	14	190 YDS.
SAT	15	130 YDS.
		YDS.
MON		YDS.
TUES	18	50 YDS.
WED	19	120 YDS.
THURS	_20_	100 YDS.
FRI	121	50 YDS.
SAT	22	YDS.
1 		YDS.
MON	124	210 YDS.
TUES	25	100 YDS.
WED	26	110 YDS.
THURS	27	<u>90</u> YDS.
FRI	28	100 YDS.
SAT	29	YDS.
		YDS.
MON	31	100 YDS.
TUES		YDS.
WED	1	YDS.
THURS	<u> </u>	YDS.
FRI		YDS.
SAT		YDS.





Georgia-Pacific West, Inc. A wholly owned subsidiary 90 West Redwood Avenue Fort Bragg, California 95437-3471 Telephone (707) 964-5651

> WATER THE CONTROL P REGIO

> > SEP 20 '95

September 15, 1995

Mr. Mark Neely North Coast Regional Water Quality Control Board 5550 Skylane Boulevard, Suite A Santa Rosa, CA 95403

ÜBK ____ ÜRK __ OLR ___ ÜFR _ **D** KØ 💷 ET RT Π'Η' DSW_ ۵. 🗖 REP CT ALL STAFF

92-020

Dear Mr. Neely:

Enclosed is the <u>August 1995</u> Monitoring Report for Georgia-Pacific West, Inc. at Fort Bragg (McGuire Ranch) California, as per our Monitoring and Reporting Program No. 92-26.

There has been no amending activities for the month of August at the McGuire Ranch Site.

We are using the drainage controls and management practices outlined in Order NO. 92-26 of our Waste Discharge Requirements, which consists of retention of a minimum 50 foot buffer between incorporation activities and any watercourse.

If you have any questions, please contact me at 961-3350.

Sincerely,

Kany L. Rah

Larry L. Lake Environmental Coordinator Fort Bragg Operations

cc: P. Johnson

GEORGIA-PACIFIC McGUIRE RANCH REPORT

MONTH OF AUGUST 1995

Monitoring and Reporting Order No. 90-154, Soil Amending Project

	Ash Deposited	Rainfall
Week of	North Area	Details
1 - 5	190	0 Inches
6 - 12	940 Yds.	0
13 - 19	840	0
20 - 26	730	0
27 - 31	190	0
		_0
	2890 3	0 Inches
	Yds.	

The total number of treated acres to date = $_{78.00}$ acres

Water Monitoring and Testing

No samples collected for the month of August.

Deposition

There has been no amending activities for the month of August at the McGuire Ranch Site.

WATER CON CONTROL (C.). REGIO

SEP 20 '95

GEORGIA-PACIFIC WEST, INC.


90 W. Redwood Avenue Fort Bragg, CA 95437 (707) 964-5651

Rainfall for the Month of August 1995

D BK	🗖 RK
🗖 CJ 💶	
0	
D ALL STAFF	DFILT

DAY	
1.	
2.	
3.	
4.	
5.	
6.	
7.	
8.	
9.	
10.	
11.	
12.	
13.	
14.	
15.	
16.	
17	
18.	
19.	
20	
21.	
22.	
23.	
24	
25,	
26.	
28.	
29,	
30,	
<u>31.</u>	

RAINFALL
<u>N/A</u>
N/A
N/A
N/A
<u>N/A</u>
N/A
<u>N/A</u>
N/A
N/A
<u>N/A</u>
<u>N/A</u>
<u>N/A</u>
<u> </u>
<u> </u>
<u>N/A</u>
<u>N/A</u>
<u>N/A</u>
N/A
<u>N/A</u>
<u>N/A</u>
<u>N/A</u>





Georgia-Pacific West, Inc. A wholly owned subsidiary 90 West Redwood Avenue Fort Bragg, California 95437-3471 Telephone (707) 964-5651

WATER USA CONTROL BOAR REGION 1

OCT 2-1 '95

October 15, 1995

Mr. Mark Neely North Coast Regional Water Quality Control Board 5550 Skylane Boulevard, Suite A Santa Rosa, CA 95403 DBK DIF DCJ DLF DFR DKU DFR DFKU DFR DFKU DFR DFKU DFR DFKU DFR DFKU DFR DFKU Q2.000

Dear Mr. Neely:

Enclosed is the <u>September 1995</u> Monitoring Report for Georgia-Pacific West, Inc. at Fort Bragg (McGuire Ranch) California, as per our Monitoring and Reporting Program No. 92-26.

Amending activities have taken place during the month of September, with approx. 15 acres during this period. Amending activities will continue for the month of October.

We are using the drainage controls and management practices outlined in Order NO. 92-26 of our Waste Discharge Requirements, which consists of retention of a minimum 50 foot buffer between incorporation activities and any watercourse.

If you have any questions, please contact me at 961-3350.

Sincerely,

arry L. Lake

Larry L. Lake Environmental Coordinator Fort Bragg Operations

cc: P. Johnson

GEORGIA-PACIFIC McGUIRE RANCH REPORT

MONTH OF SEPTEMBER 1995

Monitoring and Reporting Order No. 90-154, Soil Amending Project

	Ash Deposited	Rainfall
Week of	North Area	Details
1 - 2	0	0 Inches
3 - 9	360 Yds.	0
10 - 16	660	0
17 - 23	470	0
24 - 30	290	0
		0
	1 780 3	0 Inches
	Yds.	

The total number of treated acres to date = $\underline{93.00}$ acres

Water Monitoring and Testing

No samples collected for the month of September.


Deposition

Amending activities have started during the month of September. Total acreage amended during the month of September was 15 acres. This included the the remaining area of field #5, minus the stockpile area, partial acreage of field #4, and some of the field #6.

GEORGIA-PACIFIC WEST, INC. 90 W. Redwood Avenue Fort Bragg, CA 95437 (707) 964-5651

Rainfall for the Month of September 1995

DAY			RAINFALL
1.			N/A
2.			N/A
3			N/A
4.			N/A
5.			N/A
6.			N/A
7			N/A
8.			N/A
9.			N/A
10.			N/A
11.			N/A
12			N/A
13			N/A
14.			<u>N/A</u>
<u> 15. </u>	-		N/A
<u> </u>			<u>N/A</u>
<u> 17. </u>			<u> </u>
<u>18.</u>			<u>N/A</u>
<u> </u>			<u>N/A</u>
<u> 20. </u>			<u>N/A</u>
21			<u> </u>
22.			<u> </u>
23			<u>N/A</u>
24			<u>N/A</u>
25			<u>N/A</u>
<u> </u>			N/A
<u> </u>			<u>N/A</u>
<u> </u>			<u>N/A</u>
29			<u>N/A</u>
<u> </u>			<u>N/A</u>
<u> </u>		•	<u>N/A</u>





Georgia-Pacific West, Inc. A wholly owned subsidiary

90 West Redwood Avenue Fort Bragg, California 95437-3471 Telephone (707) 964-5651

WATER QUALE CONTROL BO/ REGION 1

DEC 235

SW___ D. MKA

q2.02L

ារអ 🔜 🤠 ទេ 🗳

November 24, 1995

Mr. Mark Neely North Coast Regional Water **Quality Control Board** 5550 Skylane Boulevard, Suite A Santa Rosa, CA 95403

Dear Mr. Neely:

Enclosed is the October 1995 Monitoring Report for Georgia-Pacific West, Inc. at Fort Bragg (McGuire Ranch) California, as per our Monitoring and Reporting Program No. 92-26.

Amending activities have taken place during the month October, with approx. 15 acres during this period. Amending activities have been completed and will continue to stockpile for the winter months.

We are using the drainage controls and management practices outlined in Order NO. 92-26 of our Waste Discharge Requirements, which consists of retention of a minimum 50 foot buffer between incorporation activities and any watercourse.

If you have any questions, please contact me at 961-3350.

Sincerely,

Karry L. Lake

Larry L. Lake **Environmental Coordinator** Fort Bragg Operations

cc: P. Johnson

WAIEH QUAL	
CONTROL BO 1.	
REGION 1	

OFR __ OKO__ ORT __ DPG____ ллн ___ D.JS _

·· craft [] =1[E

? No

CAREPLY

DEC

□ 8K .____

∃S₩.

£

GEORGIA-PACIFIC McGUIRE RANCH REPORT

MONTH OF OCTOBER 1995

Monitoring and Reporting Order No. 90-154, Soil Amending Project

	Ash Deposited	Rainfall
Week of	North Area	Details
1 - 7	210	0 Inches
8 - 14	430 Yds.	0
15 - 21	210	0
22 - 28	350	0
29 - 31	230	0
		_0
	1430 3	0 Inches
	Yds.	

The total number of treated acres to date = 108.00 acres

Water Monitoring and Testing


No samples collected for the month of October.

Deposition

Amending activities are completed, with winter stockpiling now in process. Total acreage amended during the month of October was 15 acres. This included the remaining area of field #4, and some of the field #6.

			and the second state of the second state
			WATER QUAL!
			CONTROL BO
			REGION 1
			DEC 7.95
	GEORGIA-PACIFIC	WEST, INC.	DEC 2 95
	90 W. Redwood		
	Fort Bragg, CA		H (1)
	(707) 964-50		
	(107) 904-90	J J I	
	The Coll Course in The section	£ 0 . to b an 1005	
	Rainfall for the Month of	DCLODER 1995	
		DA.	
-	DAY	<u>KA</u>	INFALL TOTALS FREE
·. <u>·</u>	1,		
-	2.		<u>N/A</u>
-	3.	 -	<u>N/A</u>
	4		<u>N/A</u>
	5		N/A
-	6	·	<u>N/A</u>
· _	7	· · · · · · · · · · · · · · · · · · ·	<u>N/A</u>
_	8	<u></u>	<u>N/A</u>
_	9	<u> </u>	<u>N/A</u>
_	10	·	<u>N/A</u>
	<u> 11. </u>		<u>N/A</u>
_	<u> 12. </u>		<u>N/A</u>
,	13.		<u>N/A</u>
_	14		<u>N/A</u>
_	<u>15.</u>		<u>N/A</u>
	16		<u>N/A</u>
	<u> 17. </u>		<u>N/A</u>
_	18.		N/A
	<u> 19. </u>		<u>N/A</u>
_	20		<u>N/A</u>
_	21		<u>N/A</u>
_	22		<u>N/A</u>
_	23.		<u>N/A</u>
	24	 	<u>N/A</u>
_	25.		<u>N/A</u>
·	26		<u>N/A</u>
	27		<u>N/A</u>
·	28	<u> </u>	<u>N/A</u>
. –	29	·	<u>N/A</u>
_	30.		N/A
	31		<u>N/A</u>

(





Georgia-Pacific West, Inc. A wholiy owned subsidiary 90 West Redwood Avenue Fort Bragg, California 95437-3471 Telephone (707) 964-5651

REPION 1

JAN 8 '96

D.H.___ D.S.

THE STREET

331 James

December 28, 1995

Mr. Mark Neely North Coast Regional Water Quality Control Board 5550 Skylane Boulevard, Suite A Santa Rosa, CA 95403

92-020

1110190

BREPLY

Dear Mr. Neely:

Enclosed is the <u>November 1995</u> Monitoring Report for Georgia-Pacific West, Inc. at Fort Bragg (McGuire Ranch) California, as per our Monitoring and Reporting Program No. 92-26.

No amending activities have taken place during the month November.

We are using the drainage controls and management practices outlined in Order NO. 92-26 of our Waste Discharge Requirements, which consists of retention of a minimum 50 foot buffer between incorporation activities and any watercourse.

If you have any questions, please contact me at 961-3350.

Sincerely,

Kany L. Lake

Larry L. Lake Environmental Coordinator Fort Bragg Operations

cc: P. Johnson

WAGH CLI PHY COMMENDE BOAT RECIONNES

년간 6 **'96** -

GEORGIA-PACIFIC McGUIRE RANCH REPORT

MONTH OF NOVEMBER 1995

Monitoring and Reporting Order No. 90-154, Soil Amending Project

	Ash Deposited
<u>Week of</u>	North Area
1 - 4	680
5 - 11	510 Yds.
12 - 18	540
19 - 25	140
26 - 30	800
	i
	2670 3
	Ydş.

Details	
0 Inches	
0	
0	
. 0	
0	
0	
0 Inches	3

The total number of treated acres to date = 108.00 acres

Water Monitoring and Testing

No samples collected for the month of November.

Deposition

No amending activities for the month of November.

GEORGIA-PACIFIC WEST, INC. 90 W. Redwood Avenue Fort Bragg, CA 95437 (707) 964-5651

WATER OUALITY COM SL BOARS PERION **

3.**'96** -말

	Rainfall for the Month of <u>November 1</u>	995 - 36K -	
DAY		RAINFALL	
1.		N/A Dist.	
2		<u>N/A</u>	
3.		<u>N/A</u>	
4		19/12	
5		<u> </u>	
б.	·	<u>N/A</u>	
7		<u>N/A</u>	
<u> </u>		<u>N/A</u>	
<u> </u>		<u> </u>	
10	· · · · · · · · · · · · · · · · ·	<u> </u>	
<u> </u>		N/A	
<u> </u>		<u>N/A</u>	
<u> </u>		N/A	
	alana	N/A	
<u> </u>		N/A	
<u>10.</u>		N/A	
18.		N/A	
<u> </u>		N/A	
20.		N/A	
21.		<u>N/A</u>	
22		<u>N/A</u>	
23.		N/A	
24		<u> </u>	
25		<u>N/A</u>	
26		<u>N/A</u>	
27		<u> </u>	
28		<u>N/A</u>	
29	<u> </u>	<u> </u>	
		<u>N/A</u>	
31,		<u>N/A</u>	



Georgia Pacific Corporation

Georgia-Pacific West, Inc. A wholiy owned subsidiary 90 West Redwood Avenue Fort Bragg, California 95437-3471 Telephone (707) 964-5651

COMITCOL POMA



Jnauary 18, 199\$6

Mr. Mark Neely North Coast Regional Water Quality Control Board 5550 Skylane Boulevard, Suite A Santa Rosa, CA 95403

Dear Mr. Neely:

Enclosed is the <u>December 1995</u> Monitoring Report for Georgia-Pacific West, Inc. at Fort Bragg (McGuire Ranch) California, as per our Monitoring and Reporting Program No. 92-26.

No amending activities have taken place during the month December.

We are using the drainage controls and management practices outlined in Order NO. 92-26 of our Waste Discharge Requirements, which consists of retention of a minimum 50 foot buffer between incorporation activities and any watercourse.

If you have any questions, please contact me at 961-3350.

Sincerely,

àn .

Larrý L. Lake Environmental Coordinator Fort Bragg Operations

cc: P. Johnson



MONTH OF DECEMBER 1995

Monitoring and Reporting Order No. 90-154, Soil Amending Project

	Ash Deposited	Rainfall
Week of	North Area	Details
1 - 2	0	0 Inches
3 - 9	300 Yds.	.85
10 - 16	340	.85
17 - 23	180	0
24 - 30	260	2.50
31	0	0
	1080 3	4.20 Inches
	Yds.	•

The total number of treated acres to date = 108.00 acres

Water Monitoring and Testing

No samples collected for the month of December.

Deposition

No amending activities for the month of December.

GEORGIA-PACIFIC WEST, INC. 90 W. Redwood Avenue Fort Bragg, CA 95437 (707) 964-5651

CONTROL PORT

JAN 25 '96

□8K ____ □8K __

75 1 4 13	~	/1	18 M 11.		TN	1008
Kaintall	tor	the	Month	01	December	1772


DAY
1
2.
3.
4
5.
<u> </u>
7.
8.
9.
10
· 11.
12.
13.
14,
15.
<u> </u>
17.
18.
19
20.
21.
22.
23.
24.
25.
26.
27.
28.
29.
30.
31.

ORT OKO
ALL STAFF THE



Georgia Pacific Corporation Georgia-Pacific West, Inc. A wholly owned subsidiary

90 West Redwood Avenue Fort Bragg, California 95437-3471 Telephone (707) 964-5651



February 21, 1996

Mr. Mark Neely North Coast Regional Water Quality Control Board 5550 Skylane Boulevard, Suite A Santa Rosa, CA 95403

Dear Mr. Neely:

Enclosed is the January 1996 Monitoring Report for Georgia-Pacific West, Inc. at Fort Bragg (McGuire Ranch) California, as per our Monitoring and Reporting Program No. 92-26.

There has been no amending activities for the month of January at the McGuire Ranch Site.

We are using the drainage controls and management practices outlined in Order NO. 92-26 of our Waste Discharge Requirements, which consists of retention of a minimum 50 foot buffer between incorporation activities and any watercourse.

If you have any questions, please contact me at 961-3350.

Sincerely,

Kany L. Lake

Larry L. Lake Environmental Coordinator Fort Bragg Operations

MONTH OF JANUARY 1996

Monitoring and Reporting Order No. 90-154, Soil Amending Project

Week of	Ash Deposited <u>North Area</u>	Rainfall Details
1 - 6	130	0 Inches
		0 menes
7 - 13	620 Yds.	.20
14 - 20	520	3.20
21 - 27	610	3.80
28 - 31	300	.20
	450 3	7.45 Inches
	Yds.	

The total number of treated acres to date = 108.00 acres

Water Monitoring and Testing

No samples collected for the month of January.

Deposition

There has been no amending activities for the month of January at the McGuire Ranch Site.

GEORGIA-PACIFIC WEST, INC. 90 W. Redwood Avenue

Fort Bragg, CA 95437 (707) 964-5651

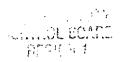
Rainfall for the Month of January 1996

DAY		RAINFALL
1.		0
2		0
3.		0
4.		0
5.		0
6.		0
7.		0
8.	· · ·	.20
9.		0
10.		0
11.		0
12.		0
13.		0
14.		.60
15.		.50
16.		50
17.		.50
18.		.50
19.		.20
20.		.40
21.		.10
22.	·	.40
23.		.70
24,		1.60
25.		0
26.		.50
27.		.50
28.		0
29.		.10
30.		.15
31.		0
· · · · · · · · · · · · ·		



Georgia Pacific Corporation Georgia-Pacific West, Inc. A wholly owned subsidiary

90 West Redwood Avenue Fort Bragg, California 95437-3471 Telephone (707) 964-5651



17 98

March 15, 1996

Mr. Mark Neely North Coast Regional Water Quality Control Board 5550 Skylane Boulevard, Suite A Santa Rosa, CA 95403

186____ EIFA____ 0() ____ DIA ____ R _ LIKD_ _____CIPG___ II JS CIPEF

Dear Mr. Neely:

Enclosed is the <u>February 1996</u> Monitoring Report for Georgia-Pacific West, Inc. at Fort Bragg (McGuire Ranch) California, as per our Monitoring and Reporting Program No. 92-26.

There has been no amending activities for the month of February at the McGuire Ranch Site.

We are using the drainage controls and management practices outlined in Order NO. 92-26 of our Waste Discharge Requirements, which consists of retention of a minimum 50 foot buffer between incorporation activities and any watercourse.

If you have any questions, please contact me at 961-3350.

Sincerely,

Siglas a. Hertmeyer

Douglas A. Heitmeyer Environmental Coordinator Fort Bragg Operations

MONTH OF FEBRUARY 1996

Monitoring and Reporting Order No. 90-154, Soil Amending Project

	Ash Deposited	Rainfall
Week of	North Area	Details
1 - 3	260	.30 Inches
4 - 10	690 Yds.	.50
11 - 17	680	.80
18 - 24	630	3.45
25 - 29	500	2.60
* <u>.</u>	.2760 3 Yds.	7.45 Inches
	1 (13.	

The total number of treated acres to date = 108.00 acres

Water Monitoring and Testing

No samples collected for the month of February.

Deposition

There has been no amending activities for the month of February at the McGuire Ranch Site.

GEORGIA-PACIFIC WEST, INC. 90 W. Redwood Avenue Fort Bragg, CA 95437 (707) 964-5651

Rainfall for the Month of February 1996

DAY		RAINFALL
1.	-	0
2.	-	0
3.	-	.30
4.	-	.50
5.	-	0
6.	-	0
7.		0
8.	-	0
9.	_	0
10.	_	0
11	-	0
12.	-	0
13		00
14	_	0
15.	_	.10
16		.20
17.		.50
18	_	1.0
19.	-	.80
20	-	.35
21	-	.50
22.	-	0
23		.50
24	- -	30
25		0
26.		.40
27		50
28		1.25
29		.45
30.		0
31		0

WATER QUALITY CONTROL BOARD

标式 1 '96

OBK ____ **O**F.K____ EDPR ____ CHO □RT □ PS □JH □ DJS □SW □ DPS 18-96 DI DREPLY

April 10, 1996

Mr. Mark Neely North Coast Regional Water Quality Control Board 5550 Skylane Boulevard, Suite A Santa Rosa, CA 95403

Dear Mr. Neely:

Enclosed is the March 1996 Monitoring Report for Georgia-Pacific West, Inc. at Fort Bragg (McGuire Ranch) California, as per our Monitoring and Reporting Program No. 92-26.

There has been no amending activities for the month of March at the McGuire Ranch Site.

We are using the drainage controls and management practices outlined in Order NO. 92-26 of our Waste Discharge Requirements, which consists of retention of a minimum 50 foot buffer between incorporation activities and any watercourse.

If you have any questions, please contact me at 961-3350.

Sincerely,

Douglas a. Hertmeyer

Douglas A. Heitmeyer Environmental Coordinator Fort Bragg Operations

MONTH OF MARCH 1996

Monitoring and Reporting Order No. 90-154, Soil Amending Project

	Ash Deposited	Rainfall
Week of	North Area	Details
1 - 2	160	.00 Inches
3 - 9	560 Yds.	1.15
10 - 16	480	2.15
17 - 23	520	.10
24 - 30	510	.40
31	0	.65
	2230 3	4.45 Inches
	Yds.	

The total number of treated acres to date = 108.00 acres

Water Monitoring and Testing

No samples collected for the month of March.

Deposition

There has been no amending activities for the month of March at the McGuire Ranch Site.

GEORGIA-PACIFIC WEST, INC. 90 W. Redwood Avenue

Fort Bragg, CA 95437 (707) 964-5651

,

Rainfall for the Month of March 1996

DAY	· · · · · · · · · · · · · · · · · · ·	RAINFALL
1,		0
2		0
3.		.40
4.		. 35
5		0
6.		0
7		0
8.		0
9.		.40
10.		1.15
11.		1.00
12.		0
13,		0
14		0
15.	· · · ·	.0
16.		.0
17.		.0
18		.0
<u> </u>		.0
20		0
21		.0
22		.10
23		.0
24.		0
25.		0
26.		.0
27		.40
28,		0 .
29		.0
30		0
31		.65



Georgia Pacific Corporation

Georgia-Pacific West, Inc. A wholly owned subsidiary 90 West Redwood Avenue Fort Bragg, California 95437-3471 Telephone (707) 964-5651

> STER GUALITY DESTINAL BOART REGION 1

> > 附 13 '96



May 15, 1996

Mr. Mark Neely North Coast Regional Water Quality Control Board 5550 Skylane Boulevard, Suite A Santa Rosa, CA 95403

Dear Mr. Neely:

Enclosed is the April 1996 Monitoring Report for Georgia-Pacific West, Inc. at Fort Bragg (McGuire Ranch) California, as per our Monitoring and Reporting Program No. 92-26.

There has been no amending activities for the month of April at the McGuire Ranch Site.

We are using the drainage controls and management practices outlined in Order NO. 92-26 of our Waste Discharge Requirements, which consists of retention of a minimum 50 foot buffer between incorporation activities and any watercourse.

If you have any questions, please contact me at 961-3342.

Sincerely Douglas a. Dertmeyer

Douglas A. Heitmeyer Environmental Coordinator Fort Bragg Operations

MONTH OF APRIL 1996

Monitoring and Reporting Order No. 90-154, Soil Amending Project

	Ash Deposited	Rainfall
Week of	North Area	Details
1 - 6	400	.00 Inches
7 - 13	440 Yds.	.03
14 - 20	360	2.50
21 - 27	480	.65
28 - 30	160	.00
•.	1840 3	3.18 Inches
	Yds.	

The total number of treated acres to date = 108.00 acres

Water Monitoring and Testing

No samples collected for the month of April.


Deposition

There has been no amending activities for the month of April at the McGuire Ranch Site.

GEORGIA-PACIFIC WEST, INC. 90 W. Redwood Avenue Fort Bragg, CA 95437 (707) 964-5651

Rainfall for the Month of April 1996

DAY		RAINFALL
1.	-	0
2.		0
3		. 0
4.		0
5.		0
6		0
7		0
8.	· · · · · · · · · · · · · · · · · · ·	0
9		.03
10.		0
<u> </u>		0
12.		0
13.		0
14.	· · · ·	0
<u> </u>		.50
<u> 16. </u>		1.00
17.		. 0
<u> 18. </u>		1.00
<u> 19. </u>		. 0
		. 0
21		. <u>15</u>
22.		0
<u>23.</u> 24.		. <u>50</u>
24		<u>. 0</u>
<u> 25. </u>		0
26.		. 0
27		0
28.		0
29.		. 0
		0
<u> </u>		





Georgia Pacific Corporation

Georgia-Pacific West, Inc. A wholly owned subsidiary 90 West Redwood Avenue Fort Bragg, California 95437-3471 Telephone (707) 964-5651

June 10, 1996

Mr. Mark Neely North Coast Regional Water Quality Control Board 5550 Skylane Boulevard, Suite A Santa Rosa, CA 95403

JBP 6-17-96

'ር ና

Dear Mr. Neely:

Enclosed is the <u>May 1996</u> Monitoring Report for Georgia-Pacific West, Inc. at Fort Bragg (McGuire Ranch) California, as per our Monitoring and Reporting Program No. 22-26.

There has been no amending activities for the month of May at the McGuire Ranch Site.

We are using the drainage controls and management practices outlined in Order NO. 92-26 of our Waste Discharge Requirements, which consists of retention of a minimum 50 foot buffer between incorporation activities and any watercourse.

If you have any questions, please contact me at 961-3342.

Sincerely,

Dougles a. Dectmen

Douglas A. Heitmeyer Environmental Coordinator Fort Bragg Operations

MONTH OF MAY 1996

Monitoring and Reporting Order No. 90-154, Soil Amending Project

	Ash Deposited	Rainfall
Week of	<u>North Area</u>	Details
1 - 4	320	.00 Inches
5 - 11	535 Yds.	.00
12 - 18	540	.65
19 - 25	540	.00
26 - 31	434	.00
	2369 3	.65 Inches
	Yds.	

The total number of treated acres to date = 108.00 acres

Water Monitoring and Testing

No samples collected for the month of May.

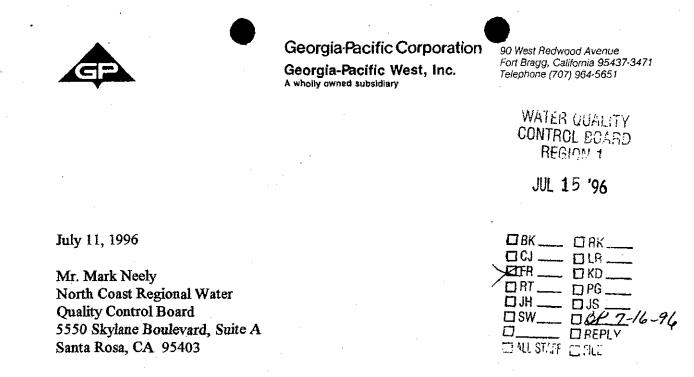
Deposition

There has been no amending activities for the month of May at the McGuire Ranch Site.

GEORGIA-PACIFIC WEST, INC. 90 W. Redwood Avenue Fort Bragg, CA 95437 (707) 964-5651

Rainfall for the Month of May 1996

DAY		RAINFALL
1.	_	0
2.	- 	0
3		0
4		n/a
5.		n/a
6.		0
7.		0
8	•	0
<u> </u>	•	0
10,		0
11.		n/a
12.		n/a
13.		.30
14		0
15.		20
16.		.15
17.		. 0
18.		<u>n/a</u>
		<u> </u>
20		.0
21.	·	.0
22.		0
23		.0
24		. 0
25		<u> </u>
26.		<u>n/a</u>
27		n/a
28.		0
29.		. 0
30	•	0
31.		0



Dear Mr. Neely:

Enclosed is the June 1996 Monitoring Report for Georgia-Pacific West, Inc. at Fort Bragg (McGuire Ranch) California, as per our Monitoring and Reporting Program No. 92-26.

There has been no amending activities for the month of June at the McGuire Ranch Site.

We are using the drainage controls and management practices outlined in Order NO. 92-26 of our Waste Discharge Requirements, which consists of retention of a minimum 50 foot buffer between incorporation activities and any watercourse.

If you have any questions, please contact me at 961-3342.

Sincerely,

Douglas a. Hertmey

Douglas A. Heitmeyer Environmental Coordinator Fort Bragg Operations

MONTH OF JUNE 1996

Monitoring and Reporting Order No. 90-154, Soil Amending Project

	Ash Deposited	Rainfall
Week of	North Area	Details
1	0	0 Inches
2-8	650 Yds.	0
9-15	700	0
16-22	675	• 0
23-29	696	. 0
30	0	0
•	2721 3	0 Inches
	Yds.	

The total number of treated acres to date = 108.00 acres

Water Monitoring and Testing

No samples collected for the month of June.

Deposition


There has been no amending activities for the month of June at the McGuire Ranch Site.

GEORGIA-PACIFIC WEST, INC.

90 W. Redwood Avenue Fort Bragg, CA 95437 (707) 964-5651

Rainfall for the Month of June 1996

DAY		RAINFALL
1		<u>n/a</u>
2		<u>n/a</u>
3,		0
4		0
5.		0
6.		0
7		0
8.		<u>n/a</u>
9.		n/a
10.		0
11.		0
12.		0
13.		0
14.		0
15.		n/a
<u>16.</u>		<u>n/a</u>
<u> </u>		0
		0
19.		0
20.		0
21	· .	0
22.		<u>n/a</u>
23.		n/a
24.		0
25		0
26		0
27.		0
28		0
29.	~	<u>n/a</u>
30.		п/а
31.		·





Georgia Pacific Corporation

Georgia-Pacific West, Inc. A wholly owned subsidiary 90 West Redwood Avenue Fort Bragg, California 95437-3471 Telephone (707) 964-5651

WATER QUALITY CONTROL BOARD REGION 1

AUG 15 '96

August 14, 1996

Mr. Mark Neely North Coast Regional Water Quality Control Board 5550 Skylane Boulevard, Suite A Santa Rosa, CA 95403 $\begin{array}{c} \square BK \\ \square Gi \\ \square Gi \\ \square Gi \\ \square Gi \\ \square FR \\ \square Gi \\ \square FR \\ \square Gi \\ \square FR \\ \square$

Dear Mr. Neely:

Enclosed is the July 1996 Monitoring Report for Georgia-Pacific West, Inc. at Fort Bragg (McGuire Ranch) California, as per our Monitoring and Reporting Program No. 92-26.

We have amended 5 acres during the month of July at the McGuire Ranch Site.

We are using the drainage controls and management practices outlined in Order NO. 92-26 of our Waste Discharge Requirements, which consists of retention of a minimum 50 foot buffer between incorporation activities and any watercourse.

If you have any questions, please contact me at 961-3342.

Sincerely, Douglas a. Leitmeyn

Douglas A. Heitmeyer Environmental Coordinator Fort Bragg Operations

MONTH OF JULY 1996

Monitoring and Reporting Order No. 90-154, Soil Amending Project

Week of 1 - 6 7 -13 14 -20 21 -27 28 -31	Ash Deposited <u>North Area</u> 440 550 Yds. 520 580 352	Rainfall <u>Details</u> .00 Inches .00 .00 .00 .00
	2442 3 Yds.	.00 Inches

The total number of treated acres to date = 113.00 acres

Water Monitoring and Testing

No samples collected for the month of July

Deposition

There has been 5 acres amended for the month of July at the McGuire Ranch Site.

GEORGIA-PACIFIC WEST, INC. 90 W. Redwood Avenue

Fort Bragg, CA 95437 (707) 964-5651

Rainfall for the Month of July 1996

DAY
<u> </u>
2.
3
4
5.
6
7.
<u> </u>
9
10.
11.
12.
13.
<u>14.</u>
15.
16.
<u> 17. </u>
<u>18.</u>
<u> 19. </u>
<u> 20. </u>
21
22.
23
<u> </u>
25
<u> 26. </u>
27
28.
29.
30
31.

RAINFALL
0
0
<u> </u>
0
0
n/a
n/a
0
0
0
0
0.
n/a
n/a
0
0
0
0
0
n/a
<u>n/a</u>
0
0
0
0
0
n/a
<u>n/a</u>
0
0
0



Georgia Pacific Corporation

Georgia-Pacific West, Inc. A wholly owned subsidiary 90 West Redwood Avenue Fort Bragg, California 95437-3471 Telephone (707) 964-5651

WATER QUALITY CONTROL BOARD REGION 1

SEP 13 '96

September 12, 1996

Mr. Mark Neely North Coast Regional Water Quality Control Board 5550 Skylane Boulevard, Suite A Santa Rosa, CA 95403



Dear Mr. Neely:

Enclosed is the <u>August 1996</u> Monitoring Report for Georgia-Pacific West, Inc. at Fort Bragg (McGuire Ranch) California, as per our Monitoring and Reporting Program No. 92-26.

We have amended 5 acres during the month of August at the McGuire Ranch Site.

We are using the drainage controls and management practices outlined in Order NO. 92-26 of our Waste Discharge Requirements, which consists of retention of a minimum 50 foot buffer between incorporation activities and any watercourse.

If you have any questions, please contact me at 961-3342.

Sincerely,

Douglas a. Heitmeye

Douglas A. Heitmeyer Environmental Coordinator Fort Bragg Operations

MONTH OF AUGUST 1996

Monitoring and Reporting Order No. 90-154, Soil Amending Project

Week of	Ash Deposited North Area	Rainfall Details
1 - 3	170	.00 Inches
4 -10 .	415 Yds.	.00
11 - 17	435	.00
18 - 24	420	.00
25 -31	431	,00,
	1871 3	.00 Inches
	Yds.	

The total number of treated acres to date = 118.00 acres

Water Monitoring and Testing

No samples collected for the month of August

Deposition

There has been 5 acres amended for the month of August at the McGuire Ranch Site.

GEORGIA-PACIFIC WEST, INC.

90 W. Redwood Avenue Fort Bragg, CA 95437 (707) 964-5651

Rainfall for the Month of August 1996

DAY		RAINFALL
1.		0
2		0
3.		n/a
4.		n/a
<u>5.</u>		. 0
6.	·	0
7.		0
8.		0
9.		0
10		<u>n/a</u>
11.		<u>n/a</u>
12.		0
13.		0
14.		0
15.		0
16.		0
17.	• "	n/a
18.		<u>n/a</u>
19.		0
20.		0
21.		<u> </u>
22.		0
23.		0
24.		n/a
25		n/a
26.		0
27.		0
28.		0
29.		0
30.		0
31.		n/a
A		<u>IV 8</u>



Georgia Pacific Corporation

Georgia-Pacific West, Inc. A wholly owned subsidiary 90 West Redwood Avenue Fort Bragg, California 95437-3471 Telephone (707) 964-5651

> WATER QUALITY CONTROL BOARD REGION 1

> > UCT 15 '96

October11, 1996

Mr. Mark Neely North Coast Regional Water Quality Control Board 5550 Skylane Boulevard, Suite A Santa Rosa, CA 95403 $\begin{array}{c} \Box BK _ \Box BK _ \\ \Box CJ _ \Box LR _ \\ \blacksquare KD _ \\ \Box RT _ \Box PG _ \\ \Box JH _ \Box JS _ \\ \Box SW _ \Box GP Io - 16 - 96 \\ \Box _ \\ \Box L STAFF \Box FILE \end{array}$

Dear Mr. Neely.

Enclosed is the <u>September 1996</u> Monitoring Report for Georgia-Pacific West, Inc. at Fort Bragg (McGuire Ranch) California, as per our Monitoring and Reporting Program No. 92-26.

We have amended 5 acres during the month of September at the McGuire Ranch Site.

We are using the drainage controls and management practices outlined in Order NO. 92-26 of our Waste Discharge Requirements, which consists of retention of a minimum 50 foot buffer between incorporation activities and any watercourse.

If you have any questions, please contact me at 961-3342.

Sincerely Douglas a. Hartman

Douglas A. Heitmeyer Environmental Coordinator Fort Bragg Operations

GEORGIA-PACIFIC McGUIRE RANCH REPORT

MONTH OF SEPTEMBER 1996

Monitoring and Reporting Order No. 90-154, Soil Amending Project

	Ash Deposited	Rainfall		
Week of	North Area	Details		
1 - 7	480	.00 Inches		
8 -14	625 Yds.	.50		
15 -21	610	.00		
22 - 28	600	.00		
29 - 30	153	.00		
	2468 3	.50 Inches		
	Yds.			

The total number of treated acres to date = 123.00 acres

Water Monitoring and Testing

No samples collected for the month of September

Deposition

There has been 5 acres amended for the month of September at the McGuire Ranch Site. There has been 40 cubic yards of sludge hauled from the Mendocino City Community Services District. Total for each week is 10 cubic yards at one load per week. Haul dates were 9/7, 9/14, 9/21, and 9/28/96

GEORGIA-PACIFIC WEST, INC.

90 W. Redwood Avenue Fort Bragg, CA 95437 (707) 964-5651

Rainfall for the Month of September 1996

DAY		RAINFALL
1.		<u>n/a</u>
2,		0
3.		0
4,		0
5.	· · ·	0
6,		0
7.		n/a
8.	•	<u>n/a</u>
9.		0
10,		0
11.		0
12.		0
13		00
<u>14.</u>		.50
15.		0
<u> </u>		0_
17.		0
18.		0
19.		0
20		0
21.		<u>n/a</u>
22		<u>n/a</u>
23		0
24.		0
25.		0
26.		0
27.		0
28.		<u>n/a</u>
29,		<u>n/a</u>
30.		0
<u> </u>		······································



Georgia Pacific Corporation

Georgia-Pacific West, Inc. A wholly owned subsidiary 90 West Redwood Avenue Fort Bragg, California 95437-3471 Telephone (707) 964-5651

WATER QUALITY CONTROL BOARD REGION 1

NOV 13 '96

November11, 1996

Mr. Mark Neely North Coast Regional Water Quality Control Board 5550 Skylane Boulevard, Suite A Santa Rosa, CA 95403

DRK	13 Rk
ini	DIR
	DPG
□₩	
<u>⊑</u> Ś₩	
9	REPLY
AL STAFF	EFIFE

Dear Mr. Neely:

Enclosed is the <u>October 1996</u> Monitoring Report for Georgia-Pacific West, Inc. at Fort Bragg (McGuire Ranch) California, as per our Monitoring and Reporting Program No. 92-26.

We have amended 0 acres during the month of October at the McGuire Ranch Site.

We are using the drainage controls and management practices outlined in Order NO. 92-26 of our Waste Discharge Requirements, which consists of retention of a minimum 50 foot buffer between incorporation activities and any watercourse.

If you have any questions, please contact me at 961-3342.

Sincerely,

Duglas a. Sectimeyer

Douglas A. Heitmeyer Environmental Coordinator Fort Bragg Operations

GEORGIA-PACIFIC MCGUIRE RANCH REPORT

MONTH OF OCTOBER 1996

Monitoring and Reporting Order No. 90-154, Soil Amending Project

	Ash Deposited	Rainfall
Week of	North Area	Details
1-5	300	.00 Inches
6 -12	375 Yds.	.00
13 - 19	400	.60
20 - 26	350	,35
27 - 31	338	.30
	1763 3	1.25 Inches
	Yds.	

The total number of treated acres to date = 123.00 acres

Water Monitoring and Testing

No samples collected for the month of October

Deposition

There has been no amending activities for the month of October at the McGuire Ranch Site. There has been 10 cubic yards of sludge hauled from the Mendocino City Community Services District.


Haul date was 10/13/96

GEORGIA-PACIFIC WEST, INC.

90 W. Redwood Avenue Fort Bragg, CA 95437 (707) 964-5651

Rainfall for the Month of October 1996

DAY				RAINFALL
1.				0
2.				Ö
<u> </u>				0
4.				0
5.		,		n/a
6,				n/a
7.				0
8.		-		0
9.				0
10.				0
11.			-	0 .
12.				n/a
13.				n/a
14,				0
15.				0
16,				0
17,	-			0
18.				.60
19.		¢		n/a
20,				n/a
21.				0
22.				0
23.				0
24				.25
25.				.10
26,			-	<u>n/a</u>
27.				n/a
28.				.30
29.				0
30,			,	0
31				0
· · · · · · · · · · · · · · · · · · ·			-	



California Regional Water Quality Control Board North Coast Region

12/0/90

ORDER NO. 96-96 ID NO. 1B85030RMEN

WASTE DISCHARGE REQUIREMENTS

FOR

GEORGIA-PACIFIC CORPORATION AND JAMES I. AND BARBARA MCGUIRE FORT BRAGG SOIL AMENDMENT

Mendocino County

The California Regional Water Quality Control Board, North Coast Region (hereinafter Regional Water Board) finds that:

2.

3

4

 The Regional Water Board adopted Waste Discharge Requirements Order No.
 92-26 for the Georgia-Pacific Corporation and James I. and Barbara McGuire (hereinafter discharger) on February 13, 1992. The discharger submitted a request for a revision of Order 92-26 dated September 6, 1996.

The Report of Waste Discharge describes the use of woodwaste ash, a nonhazardous decomposable waste, as a soil amendment using applicable Best Management Practices pursuant to Section 2511(f) of Title 23 of the California Code of Regulations. The woodwaste is generated by the power plant operated at the Georgia-Pacific sawmill. The soil amendment site is located on land owned by James I. and Barbara McGuire within Sections 4 & 5 of T18N, R17W, and Sections 32 & 33 of T19N, R17W (MDB&M) on 249 acres of pasture land drained by Virgin Creek.

Waste Discharge Requirements Order No. 91-121 was adopted for an ash amendment site on property owned by the discharger in nearby Little Valley. It specifically prohibited direct grazing of livestock on amended ground. The prohibition was included because the bioaccumulation potential for grazing animals had not been assessed. However, upon request of Regional Water Board staff, the Office of Environmental Health Hazard Assessment of Cal-EPA evaluated the data and has determined that the hazard to human health and the environment by the direct grazing of animals is negligible.

The discharger submitted a request for a revision of Order 92-26 dated September 6, 1996. The request resulted from a proposal by the Mendocino City Community Services District (MCCSD) and Mike McGuire to allow aerobically digested sewage biosolids to be amended to the soil along with the fly ash. Order 92-26 prohibits the discharge of any waste other than ash.

5. The digested biosolids from the sewage treatment plant will be incorporated into the McGuire ash amendment site at an average rate of 30 cubic yards per month. This will result in an approximate ratio of 50:1 ash to sludge by volume (e.g. 1400 cubic yards of ash to 28 cubic yards of biosolids). There should be little to no effect on soil pH. Heavy metals are well within allowable limits. Resulting soil nitrogen levels are estimated to be approximately 370 pounds/acre/year.

6. The Regional Water Board amended its Water Quality Control Plan (Basin Plan) for the North Coast Region on June 22, 1995. The Basin Plan amendment became effective on February 21, 1996.

7. The beneficial uses of Virgin Creek include:

a. municipal and domestic water supply

b. agricultural water supply

c. potential industrial service water supply

d. potential industrial process water supply

e. groundwater recharge

f. water contact recreation

g. non-contact water recreation

h. warm freshwater habitat

i. cold freshwater habitat

j. wildlife habitat

k. fish migration

l. fish spawning

- 8. This project consists of the operation or minor alteration of an existing facility which involves minimum expansion or change in use beyond that previously existing, and is, therefore, exempt from the requirements of the California Environmental Quality Act under Section 15301 of the Resources Agency Guidelines.
- The permitted discharge is consistent with the antidegradation provision of State Water Resources Control Board Resolution No. 68-16. The impact on existing ground water and surface water will be insignificant.

10. The Regional Water Board, in a public meeting, heard and considered all comments pertaining to the discharge.

THEREFORE, IT IS HEREBY ORDERED, that Waste Discharge Requirements Order No. 92-26 be rescinded and the discharger, in order to meet the provisions contained Order No. 96-96 in Division 7 of the California Water Code and regulations adopted thereunder, shall comply with the following:

A. PROHIBITIONS:

1. Discharge of any waste not specifically regulated by this Order is prohibited.

2. There shall be no discharge of ash or biosolids to surface waters at any time.

- 3. Runoff of ash or biosolids to land not under the control of the discharger is prohibited.
- 4. The stockpiling and amending of ash and biosolids shall not cause a pollution or nuisance as defined in Section 13050 of the California Water Code.
- 5. No ash or biosolids shall be deposited outside of the soil amendment areas shown on Attachment B.

B. SPECIFICATIONS:

- 1. Drainage controls and management practices for stockpiling the ash and biosolids are designed to prevent a discharge of these materials to surface waters. These include:
 - a. Retention of a minimum 50 foot buffer between incorporation activities and any watercourse, whether perennial, intermittent, or ephemeral.
 - b. Ash and biosolids should not be allowed to accumulate for more than a week during the summer period. It should be incorporated as soon as there is enough ash to feasibly incorporate with heavy equipment. Regional Water Board staff must be notified if a need arises to store the ash for longer periods.
 - c. Annually, prior to the anticipated rainfall period, a cover crop shall be established in the soil amendment area to prevent erosion of the site. Any delay must be reported to the Regional Water Board.
 - d. Once an area has been incorporated and planted with grass seed, there shall be no passage of vehicles or equipment over the amended area until the cover crop is well established.
- 2. During the rainy season, only the active area of ash and biosolid placement shall be left exposed to rainfall. The active area shall not be excessively large for incorporation operations and vegetation establishment.
- 3. The soil amendment area shall be protected from any washout or erosion of ash, biosolids, or covering materials, and from inundation which could occur as a result of floods having a recurrence interval of 100 years.

C. PROVISIONS:

1. Availability

A copy of this Order shall be maintained at the discharge facility and be available at all times to operating personnel

į

2. Severability

Provisions of these waste discharge requirements are severable. If any provision of these requirements is found invalid, the remainder of these requirements shall not be affected.

3. Operation and Maintenance

The discharger must maintain in good working order and operate as efficiently as possible any facility or control system installed by the discharger to achieve compliance with the waste discharge requirements.

4. Change in Discharge

The discharger must promptly report to the Regional Water Board any material change in the character, locations, or volume of the discharge.

5. Change in Ownership

In the event of any change in control or ownership or land or waste discharge facilities presently owned or controlled by the discharger, the discharger must notify the succeeding owner or operator of the existence of this Order by letter, a copy of which must be forwarded to this office.

6. Vested Rights

This Order does not convey any property rights of any sort or any exclusive privileges. The requirements prescribed herein do not authorize the commission of any act causing injury to persons or property, nor protect the discharger from his liability under federal, State, or local laws, nor create a vested right for the discharger to continue the waste discharge.

7. Monitoring

The discharger must comply with the Contingency Planning and Notification Requirements Order No. 74-151, Monitoring and Reporting Program No. 96-96 and any modification to these documents as specified by the Executive Officer. Such documents are attached to this Order and incorporated herein. Chemical, bacteriological, and bioassay analyses must be conducted at a laboratory certified for such analyses by the State Department of Health Services. In the event a certified laboratory is not available to the discharger, analyses performed by a noncertified laboratory will be accepted, provided:

a. A quality assurance/quality control program is instituted by the laboratory. A manual continuing the steps followed in this program must be kept in the laboratory and available for inspection by staff of the Regional Water Board. The quality assurance/quality control program must conform to U.S. Environmental Protection Agency guidelines or procedures approved by the Regional Water Board.

- b. The laboratory will become certified within the shortest practicable time if the State Certification Program is resumed.
- 8. Inspections

The discharger shall permit authorized staff of the Regional Water Board:

- a. entry upon premises in which an effluent source is located or in which any required records are kept;
- b. access to copy any records required to be kept under terms and conditions of this Order;
- c. inspection of monitoring equipment or records; and
- d. sampling of any discharge.
- 9. Noncompliance

In the event the discharger is unable to comply with any of the conditions of this Order due to:

- a. breakdown of waste treatment equipment;
- b. accidents caused by human error or negligence; or
- c. other causes such as acts of nature;

the discharger must notify the Executive Officer by telephone as soon as he or his agents have knowledge of the incident and confirm this notification in writing within two weeks of the telephone notification. The written notification shall include pertinent information explaining reasons for the noncompliance and shall indicate what steps are being taken to prevent the problem from recurring.

10. Revisions of Requirements

The Regional Water Board will review this Order periodically and may revise requirements when necessary.

Certification

I, Benjamin D. Kor, Executive Officer, do hereby certify that the foregoing is a full, true, and correct copy of an Order adopted by the California Regional Water Quality Control Board, North Coast Region, on December 5, 1996.

Benjamin D. Kor Executive Officer

Ce Drnia Regional Water Quality Control P Drd North Coast Region

MONITORING AND REPORTING PROGRAM NO. 96-96

FOR

GEORGIA-PACIFIC CORPORATION AND JAMES I. AND BARBARA MCGUIRE FORT BRAGG SOIL AMENDMENT

Mendocino County

Monitoring

The discharger shall record the approximate volume of ash and biosolids deposited at the site each month.

Stormwater Runoff Monitoring

Grab samples shall be taken periodically when streams are flowing from the points shown on the attached map. Samples shall be analyzed as follows:

Units

mg/l

pH units

<u>Constituent</u>

Frequency

Weekly

COD

pH

November, January, and March

Weekly rainfall totals shall also be recorded and reported.

Reporting

Monitoring reports shall be submitted monthly to the Regional Water Board by the fifteenth of the month. Copies of signed laboratory sheets shall be submitted with any monthly summary report.

Ordered by

Benjamin D. Kor Executive Officer

December 5, 1996

(gpash96.wdr)



Georgia Pacific Corporation

90 West Redwood Avenue Fort Bragg, California 95437-3471

Telephone (707) 964-5651

WATER QUALITY CONTROL BOARD REGION 1

DEC 20 '96

December 18, 1996

Mr. Mark Neely North Coast Regional Water Quality Control Board 5550 Skylane Boulevard, Suite A Santa Rosa, CA 95403

 Odk
 Odk

 OLA
 OLA

 ORI
 OKO

 ORI
 OPG

 ORI
 ORS

 OW
 ORS

 OW
 OREPLY

 OREPLY
 OREPLY

Dear Mr. Neely:

Enclosed is the <u>November 1996</u> Monitoring Report for Georgia-Pacific West, Inc. at Fort Bragg (McGuire Ranch) California, as per our Monitoring and Reporting Program No. 92-26.

We have amended 0 acres during the month of November at the McGuire Ranch Site.

We are using the drainage controls and management practices outlined in Order NO. 92-26 of our Waste Discharge Requirements, which consists of retention of a minimum 50 foot buffer between incorporation activities and any watercourse.

If you have any questions, please contact me at 961-3342.

Sincerely, Douglas Q. Leitney

Douglas A. Heitmeyer Environmental Coordinator Fort Bragg Operations

GEORGIA-PACIFIC McGUIRE RANCH REPORT

MONTH OF NOVEMBER 1996

Monitoring and Reporting Order No. 90-154, Soil Amending Project

•	Ash Deposited	Rainfall			
Week of	North Area	Details			
1 - 2	75	.00 Inches			
3 - 9	400 Yds.	.00			
10 - 16	410	.00			
17 -23	424	2.75			
24 - 30	320	.75			
	1629 3	3.50 Inches			
	Yds.				

The total number of treated acres to date = 123.00 acres

Water Monitoring and Testing

No samples collected for the month of November

Deposition

There has been no amending activities for the month of November at the McGuire Ranch Site. There has been 30 cubic yards of sludge hauled from the Mendocino City Community Services District. Total for each week is 10 cubic yards at one load per week. Haul dates were 11/7, 11/13, and 11/23/96.

GEORGIA-PACIFIC WEST, INC. 90 W. Redwood Avenue

Fort Bragg, CA 95437 (707) 964-5651

Rainfall for the Month of November 1996

DAY		RAINFALL
1.		0
2.	-	n/a
3.		n/a
4.		0
5		0
6.		0
7		0
8.		
9.		<u>n/a</u>
10.		n/a
		0
12.		0
13.		0
<u>14.</u> <u>15.</u>		0
<u>15.</u>		0
<u> </u>		<u> </u>
17.		65
18.		
19		
20		.10
21.		.80
22		.20
23.	· · · ·	<u> </u>
24	•	n/a
25.		0
26		0
27.		0
28.		0
29.		0
30.		75
31.		<u> </u>

<u></u>
2.
3.
4.
5.
6.
<u> </u>
8.
<u> </u>
10.
11.
12.
13.
14
<u>15</u> .
<u> </u>
17.
18.
19.
20.
<u>20.</u> 21.
22.
23.
24
25.
26.
27.
28.
29.
30.



Georgia Pacific Corporation

90 West Redwood Avenue Fort Bragg, California 95437-3471 Telephone (707) 964-5651

WATER QUALITY CONTROL BOARD REGION 1

JAN 14 '97 92-026 138K___ CIRK__ _____ STR_ 🖸 RT _ DPG___ D.H. DJS .. OSW___ Π. REPLY \mathbf{D}_{-} DAUL STAFF DEFLE BP 1-15-97

January 10, 1997

Mr. Mark Neely North Coast Regional Water Quality Control Board 5550 Skylane Boulevard, Suite A Santa Rosa, CA 95403

Dear Mr. Neely:

Enclosed is the <u>December 1996</u> Monitoring Report for Georgia-Pacific West, Inc. at Fort Bragg (McGuire Ranch) California, as per our Monitoring and Reporting Program No. 92-26.

We have amended 0 acres during the month of December at the McGuire Ranch Site.

We are using the drainage controls and management practices outlined in Order NO. 92-26 of our Waste Discharge Requirements, which consists of retention of a minimum 50 foot buffer between incorporation activities and any watercourse.

If you have any questions, please contact me at 961-3342.


Sincerely,

Cougles a. Hertmey

Douglas A. Heitmeyer Environmental Coordinator Fort Bragg Operations

Marcon	DR: <u>MKN</u>	· · · · · · · · · · · · · · · · · · ·	SWRC	CB 001 (REV. 9-94)	REPORA	PCA System T	ask No.
B850301		GEORG LA-PAC	IFIC CORPOR		GEORGIA	PACIFIC SO	IL AMENDMEN
, HDS N	JMBER ,	900 SW 5TH		H FLOOR	90 WEST	REDWOOD AV	ENUE
	NUMBER	AGENO	CY STREET			FACILITY STREET	
96 10		PORTLAND	CY CITY AND STATE	<u>PR 97204</u>	FORT BRA	FACILITY CITY AND	,CA 95437 STATE
SCHEDULED INSI		STEVE PETRI			LARRY LA		
97 01	- 10 MYMN		CY CONTACT PERSON 3 / 689 - 1	221		ONSITE FACILITY CC 707 / 96	4 - 5651
			CY PHONE NO.		- <u></u>	FACILITY PHONE NO	
<u></u>	.	DIO				<u></u>	
	·	INSI	PECTION TYPI	E (Check O	ne)		<u></u>
A1		npliance Comprehens		•	en. (EPA Type	S)	1. A.
B1		npliance A routine no					
)2		ce follow-up Inspectio			-		
		follow-up Inspection	•	nditions of an enfo	rcement action	are being met.	
)4	·	Inspection made in resp	· · · ·	-	if inc. or receive	lina racuiramento	
,		ent Inspection made s Any inspection type	-		nying, or rescind	ing requirements.	
	WIGCONDIGOD.	у Ану шараодон турс	If this is an Ei	PA inspection not		e, please note type.	
		(Type)	(e.gb)	iomonitoring, perfo	mance auoir, oi	agnostic, etc.)	
<u>N</u>	Were VIOLATI	ons noted during this in:	spection? (Yes/No/Pe	nding Sample Res	ults)		· .
11	Was this a Q	uality Assurance-Based	I Inspection? (Y/N)				
N		iy samples taken? (N -	= No) If YES, then S	= Static or F =	Flowthrough.		
N	Were bloasse						
<u></u>		INSPECTION S	UMMARY (RE	QUIRED) (1(00 character	· limit)	
<u>N</u>	· · · · · · · · · · · · · · · · · · ·				····· ·····	·	
	L_D.	INSPECTION SI	2 <u>G</u> E _ DF	= _ A S	H N		ER_Q
	<u> </u>		2 <u>G</u> E _ OF	<u> </u>	H N		Ξ <u>Ε</u> Λ
		15 C H A C N P A C T S	2 <u>G</u> E _ OF S	<u> </u>	H N 	0 _ W A T 	- <u>- </u> - <u>-</u> <u>-</u> <u>-</u>

.





Georgia Pacific Corporation 90 West Redwood Avenue

90 West Redwood Avenue Fort Bragg, California 95437-3471 Telephone (707) 964-5651

WATER QUALITY CONTROL BOARD REGION 1

FEB 19 '97

February 14, 1997

Mr. Mark Neely North Coast Regional Water Quality Control Board 5550 Skylane Boulevard, Suite A Santa Rosa, CA 95403 $\begin{array}{c} \square PK _ \square PK _ \square RK _ \\ \square CJ _ \square LR _ \\ \square FT _ \square PG _ \\ \square JH _ \square JS _ 244.97 \\ \square SW _ \square REPLY \\ \square AU STAFF \square FILE \end{array}$

Dear Mr. Neely:

Enclosed is the January 1997 Monitoring Report for Georgia-Pacific West, Inc. at Fort Bragg (McGuire Ranch) California, as per our Monitoring and Reporting Program No. 92-26.


We have amended 0 acres during the month of January at the McGuire Ranch Site.

We are using the drainage controls and management practices outlined in Order NO. 92-26 of our Waste Discharge Requirements, which consists of retention of a minimum 50 foot buffer between incorporation activities and any watercourse.

If you have any questions, please contact me at 961-3342.

Sincerely, Couglas a. Lastrueyer

Douglas A. Heitmeyer Environmental Coordinator Fort Bragg Operations





Georgia Pacific Corporation 90 West Redwood Avenue

90 West Redwood Avenue Fort Bragg, California 95437-3471 Telephone (707) 964-5651

WATER DUALITY

BECION 4

1 1 17

BOA

<u>nontenn</u>i

March 11, 1997

Mr. Mark Neely North Coast Regional Water Quality Control Board 5550 Skylane Boulevard, Suite A Santa Rosa, CA 95403

Dear Mr. Neely:

Enclosed is the <u>February 1997</u> Monitoring Report for Georgia-Pacific West, Inc. at Fort Bragg (McGuire Ranch) California, as per our Monitoring and Reporting Program No. 92-26.

We have amended 0 acres during the month of February at the McGuire Ranch Site.

We are using the drainage controls and management practices outlined in Order NO. 92-26 of our Waste Discharge Requirements, which consists of retention of a minimum 50 foot buffer between incorporation activities and any watercourse.

If you have any questions, please contact me at 961-3342.

Sincerely,

bugla a. X tutmen

Douglas A. Heitmeyer Environmental Coordinator Fort Bragg Operations

. •	
<u> </u>	2
00	(<u>15</u>
PT-	t (WE Law and
האם	1000 com
ال 🗋	135
CI SW	BP 3-14-97
	CREPLY
🗖 ALI STAFI	r" dif

GEORGIA-PACIFIC McGUIRE RANCH REPORT

MONTH OF FEBRUARY 1997

Monitoring and Reporting Order No. 90-154, Soil Amending Project

Week of	Ash Deposited <u>North Area</u> 90	Rainfall Details .00Inches
2 - 8	630 Yds.	.65
9 -15	406	.40
16 -22	510	1.15
23 - 28	. 310	.10
• •	1946 3 Yds.	2.30 Inches

The total number of treated acres to date = 123.00 acres

Water Monitoring and Testing


No samples collected for the month of February

Deposition

There has been no amending activities for the month of February at the McGuire Ranch Site. There has been 10cubic yards of sludge hauled from the Mendocino City Community Services District.

Haul date was 2/16/97

••••••••••••••••••••••••••••••••••••••												
44 11 12 12												
							•					
~												
	· · · · ·	· · ·		2	,							
٢	·											
r.							·					
							·.				;	
									>			
				· ·		·						
		•										
			-	,								
			-		•							
			-									
					-							
												,
												*
		×					_	÷				
					·					٢		,
· .												





CALIFORNIA REGIONAL WATER QUALITY CONTROL BOARD -- NORTH COAST REGION

TO:	Frank Reichmuth	April 16, 1997
FROM:	Mark Neely	
SUBJECT:	Compliance inspection of Georgia-Pacific Ft. Bragg Disposal	/McGuire Ash

On 10 January I undertook a level '\$' inspection of the subject facility. I was accompanied by Larry Lake, the Environmental Coordinator for the facility. The day was sunny and cool.

There was evidence of a minor discharge of ash to a roadside ditch that traveled for perhaps fifty yards before it settled out. Part of the problem is that if the ash stockpile area was fully bermed, it would collect rainwater and become ash soup. Therefore it cannot be completely contained. However, the distance to any watercourse, and the small volume of ash that escaped (despite the major storm event of New Year's Day 1997), resulted in no deleterious impact to water quality. I suggested to Mr. Lake that they keep a closer eye on the stockpile to prevent future releases.

Ming Associate Engineering Geologist

CEG #1582

OFFICE NO: 1		TIES INSPECTION		ystem Task No.
B85030RMEN	GEORGIA-PACIFIC C	SWRCB 001 (REV. 9-94)		C SOIL AMENDMEN
WDS NUMBER	NAME OF AGENCY OR PARTY RESPO 900 SW 5TH AVENUE	INSIBLE FOR DISCHARGE	NAM 3 OF	
NPDES NUMBER	AGENCY STREET	· · · · · ·	FACILITY	STREET
96 10 B1 (YY) (MM) (TYPE)	PORTLAND AGENCY CITY AND ST	,OR 97204	FORT BRAGG	, CA 95437 CITY AND STATE
SCHEDULED INSPECTION DATA	STEVE PETRIN AGENCY CONTACT PE		LARRY LAKE	ACILITY CONTACT PERSON
ACTUAL INSPECTION DATE	IMDD)	9 - 1221	FACILITY F	/ 964 - 5651
-1999	INSPECTION	N TYPE (Check C)ne)	
B1"B" type cc 02 Noncomplia 03 Enforcement 04 Complaint - 05 Pre-requirent Miscellaneo	ompliance Comprehensive inspection ompliance A routine nonsampling in unce follow-up Inspection made to we the follow-up Inspection made to veri - Inspection made in response to a content Inspection made to gather information us Any inspection type not mention if the (Type)	spection. (EPA type C) renity correction of a previo fy that conditions of an en- omplaint. b. relative to preparing, mo- ned above. is is an EPA inspection no	usly identified violation. forcement action are being me	ients. te type.
Ň	nows noted during this inspection? (Y		sults)	
	Quality Assurance-Based Inspection? say samples taken? ($N = N_0$) If YE		Flowthrough.	
	INSPECTION SUMMAR	Y (REQUIRED) (1	00 character limit)	
	<u>ISCHARGE</u> MPACTS. TURE MONY	_		- <u></u>
For Internal Use: Reviewed	by: (1)	(2)	(3)	WDS Coordinator
WDS Data Er	ntry Date:	Regional Board File N	Iumber:	

OFFICE NO:1 INSPECTOR:MKN	FACILITIES INSPECTION	PCA System Task No. 1
<u> </u>		
B840890MEN	SEDREN - PALIFIC NAME OF AGENCY OR PARTY RESPON	
A 0005304	FT. BRAGE SAUNI	
NPDES NUMBER	NAME OF FACILITY	
98 01 § 1	UAR Put CAKE	
Y) (MM) (TYPE) HEDULED INSPECTION DATA	ONSITE FACILITY CONTACT PERSON	
Or of H	\$707.961.3350	>
TUAL INSPECTION DATE	FACILITY PHONE NO.	TITLE
Inspection agency (Sta	tate = S, State / EPA Joint = J)	
Is this a type "A1" or send a copy of this rep		cility as required by the section 106 grant workplan? (Y/N) If so
		k One)
"A" type compliance	Comprehensive inspection in which samples ar	re taken. (EPA Type S)
	A routine nonsampling inspection. (EPA type (
	up Inspection made to verify correction of a pl	$\langle \rangle / \rangle$
Enforcement follow-up Inspection made to verify that conditions of an enforcement action are being met. Complaint Inspection made in response to a complaint.		
	ection made to gather info. relative to preparing	L modifying or rescinding requirements
	spection type not mentioned above.	
migosiarcoug Puly in	If this is an EPA inspection	on not mentioned above, please note type.
(Туре		, performance audit, diagnostic, etc.)
Υ	аналан на ал ан	
Were violations noted	during this inspection? (Yes/No/Pending Sample	le Results)
Was this a Quality Assu	urance-Based inspection? (Y/N)	
	s taken? (N = No) If YES, then S = Static or	- E Clauthauch
Were bloassay samples	$\frac{1}{1000} = \frac{1}{100} = \frac{1}{100} = \frac{1}{1000} = \frac{1}{$	
INSPEC	CTION SUMMARY (REQUIRED)) (100 character limit)
TORHWATER	2 DISCHARGE	EROM_LOG_YARD
	Y_TURBLQ	
· · · · · · · · · · · · · · · · · · ·		
ector's data: als MKN signature	more	
ALOSIGNATURE	<u> </u>	DATE
	VA (1)	
for Internet Licer Devices of her (1)	(2)	(3) Reg. WDS Coordinator
OF INDEMIAL USE. NEVNEWED BY: (1)		
For Internal Use: Reviewed by: (1)		

FACILITIES INSPECTION REPORT

--- · •

Ĵ

.


SWRCB 001 (REV. 1-91)

		(Page 2)		
<u> </u>		IOLATION (IF APPLICABI	JE)	
VIOLATION TYPE? (A-G)				
	18.01.16	DATE OF VIOLATION DETERMINATION (YYMMD	98.01.16	
			RGE POINT 'A'	
			TO OCEAN. VIS	
	<u>====104</u>			
<u> </u>				
<u></u>				
	EPA SU	GGESTED INSPECTION CH	ECKLIST	
,	(S = Satisfactory, M = M	arginal, U = Unsatisfactory, N = Not Evaluat	ed)	·
Permit	Flow Measu	rement Pretreatment	Operations & Maintenance	
Records/Reports	Laboratoria	Compliance Scr	edules Sludge Disposal	
Facility Site Review	Eff./Receivi	ng Waters Self-Monitoring	Other	
ADDITIONAL CO	DMMENTS, SPECI	AL INSTRUCTIONS, ITEMS ES, ETC. (Attach additional	FOR FOLLOWUP ON	
hero 70 FD		· · · · · · · · · · · · · · · · · · ·		
······································		<u> </u>		
<u></u>	······································	<u></u>		
HISTORICAL INFORMATION:				
MOST RECENT ORDERS: ORDER NO. DATE ADOPTED	TYPE	MOST RECENT INSPECTIONS: DATE INSP. TYPE VIOLATIONS	MOST RECENT VIOLATIONS: YIOL TYPE DATE	
		·		
;				

- TRANSTO SOW .04%		
		MINEY SEEU MUSIC
2100	Survey and Survey	
	JUJW	
منبه بينه بيني منب بالله البله منبه بيري بيري بالي .		-770
instacter limit)	INSFECTION SUMMERS (REQUISED) (100 G	• •
unous	Home Thurst (N = 사이) If YES, then S = Static of P = Mov	nia erew
	· (MY) Thorpeophi Data B-sonstate A Villend a	
•		
	Andre Read The Indecord (Leskorgen Sample Sample Result)	Were vior
	(j,be)	<u></u>
Check above, classes note trop.	evoids benochts not gegen Affalle in an sein fon sein finderen viel such and seine and affalle in an seine 	MACENEO
	יישטאני אישטאנינטע געראי גערא אינט גענאאע אין געראינער אייט געראין אייט געראין אייט געראין אייט געראין אייט ג	
	- Angleura mistoria a cescosan ri-statin noogena-	Compairs
		-
אנג פרטכת גופ טפטע נופג	inspector made in response to verify that conditions of an enforcement.	enteropoliti
אנג פרטכת גופ טפטע נופג	איז	Noncompa
Anotation violation.	 Concisions - A routine nonsmoting inspectant. (CPA Type C) Encisions - A routine nonsmoting inspectant. (CPA Type C) Encision-up Inspection made to verify canactaon of a previously ide A follow-up Inspection made to verify the concisions of an enforcement A follow-up Inspection made to verify the concisions of an enforcement A follow-up Inspection made to verify the concisions of an enforcement A follow-up Inspection made to verify the concisions of an enforcement A follow-up Inspection made to verify the concisions of an enforcement 	eqvi "8" Noncompi Entoreme
Anotation violation.	איז	eqvi "8" Noncompi Entoreme
	 Concisions - A routine nonsmoting inspectant. (CPA Type C) Encisions - A routine nonsmoting inspectant. (CPA Type C) Encision-up Inspection made to verify canactaon of a previously ide A follow-up Inspection made to verify the concisions of an enforcement A follow-up Inspection made to verify the concisions of an enforcement A follow-up Inspection made to verify the concisions of an enforcement A follow-up Inspection made to verify the concisions of an enforcement A follow-up Inspection made to verify the concisions of an enforcement 	eqvi "8" Noncompi Entoreme
	 Compression - Compression inspectation in which samples are taken. (E) Compression - Compression inspectation in which samples are taken. (E) Compression - A repected made to verify connected of a previously ide to take to verify connected of a previously ide to take to verify connected of a previously ide to take to verify the conditions of a meteorogen in endowed - inspected of a compression of a previously ide to take to verify the conditions of a previously ide to verify the conditions of a previously ide to take to verify the conditions of an endorement of a meteorogen is compression. 	Nonceme Mancompi Enforceme
Anotation violation.	INSPECTION TYPE. (Check One) ampience - Commensive impector is which samples are taken. (E ampience - Commensive impector is which samples are taken. (E ampience - A mutane nonemoing impecter. (EPA type G ampiector - A mutane nonemoing impecter. (EPA type G ampiector made in transcore to verify that conditions of an enforceme or integers.	o eqv: "A" o eqv: "A" demonow
IS SOUTH FINDING TITEDAR (8 SQYT AFT noted y total the art of south and art of south and art of south and art of south art	 Аданск ичена ис. адепсу (Stata = 6, Stata / ЕРА Joint = J) ПИЗРЕСТІОИ ТҮРЕ. (Сћеск Опе) ПИЗРЕСТІОИ ТҮРЕ. (Сћеск Опе) Пизрасног пака во уану сапесног от а раукошу 16 полнане плака во уану сапесног от а раукошу 16 	Nonceqani agy: "A" agy: "A"
CELTING TITEDAN TONI BHOHY TITEDAN (8 aqy't Afe noted ate notice the	- inspector made to very the conditions of a compared to a compare to a compare we condition in which samples are taken. (Check One) and a compare to very consense are taken. (EPA type C) and a condition made to very consense. (EPA type C) and a condition of a previously (defines to very consense. (EPA type C) and a condition of a previously (defines to very consense. (EPA type C) and a condition of a previously (defines to very consense.)	FIAD NOTION MONOPOGENI S eqy: "A." S eqy: "A." MONOPOGENI MONOPOGENI MONOPOGENI MONOPOGENI MONOPOGENI
SAME FACTOR CONTRACT PERSON SAME TIST SAME	Addition to the second of the second	MUN <u>BILON OATE</u> MUN <u>BILON OATE</u> MUN <u>B</u> MUN
SAME CONTACT PERSON OMBITE FACULTY CONTACT PERSON SACTET FACEUTY PHONE NG. FACEUTY PHONE NG. FACEUTY PHONE NG. FACEUTY PHONE NG. FACEUTY PHONE NG. FACEUTY PHONE NG. FACEUTY PERSON FACEUTY PHONE NG. FACEUTY PERSON FACEUTY PHONE NG. FACEUTY PERSON FACEUTY PERSON FACEUTY PERSON FACEUTY PERSON FACEUTY PERSON FACEUTY PERSON FACEUTY FACEUTY PERSON FACEUTY FACEUTY FA	- Inspector made to very the complete at a complete to an endocement of the complete to very constant.	
PACELITY CITT AND STATE SACTURY CONTACT PERSON CONSIST PROME NO. SACTET FACELITY PHOME NO. FACELITY PHOME NO. FACELITY PHOME NO. FACELITY PHOME NO. FACELITY PHOME NO.	AGENCY CITY AND STATE AGENCY CITY AND STATE AGENCY CONTACT PRACON AGENCY CONTACT PRACON AGENCY CONTACT PRACON AGENCY CONTACT PRACON AGENCY CONTRACT PRACON AGENCY CONTRACT PRACON ACCONTRACT ACCONTRACT ACCONTRACT ACCONTRACT PRACON ACCONTRACT PRACON ACCONTRACT ACCONT	(3417) (AL ATAO MOTD342K) ATAO MOTD342K) ATAO MOTD342K) ATAO MOTD342 ATAO MOTD342
SATE SATE SACETT CONTACT FEREN SATE CHETE FACENTY CONTACT FEREN SACETT FROME NO. FACENTY FROME NO. FACENTY FROME NO.	FT - BRAGC, CA Addingrights contract frame Addingrights contract frame Addingrights of the state	
FACEUTY CONTACT FRAGULA SACTURY CONTACT FERENCE CONSTACT FRAGULA SACTETY FACEUTY FHONE NO. FACEUTY FHONE NO. FACEUTY FIGURE NO. FACEUTY FIGURE NO.	AGENCY CITY AND STATE AGENCY CITY AND STATE AGENCY CONTACT PRACON AGENCY CONTACT PRACON AGENCY CONTACT PRACON AGENCY CONTACT PRACON AGENCY CONTRACT PRACON AGENCY CONTRACT PRACON ACCONTRACT ACCONTRACT ACCONTRACT ACCONTRACT PRACON ACCONTRACT PRACON ACCONTRACT ACCONT	
SAPE PAPE SAPE SAPE SAPE SAPE SAPE SAPE	Каралист стиват Каралист стиват Каралист стиг кио стала Каралист стала	
FACELITY STREET SACTURE STREET SACTO SACTE SACTET S	40 W. ROWD AVE Addingright Addingrind Addingright	AND A CONSTRUCTION OF CONSTRUCTUON OF CONSTRUC
PT - B 124 66 JAWHILL NAME OF FACETTY PATE SA	- Induction of a component of a comparison of a component of a com	
PCA System Taak No. 1 PT - B RAFGG JAWATILU NAME OF FACETY SATE	илик ор лебист ор рлягу переоналиск од орасунлая Фо и бемст сля рлягу переоналиск од орасунлая Р.Т. В СРБС, С лабист сля лио 51лле лабист сля лио 51лле лабист сля лио 51лле лабист сля лио 51лле лабист сля лио 51лле Споранска лабист сля лио 51лле лабист сля лио 51лле лио лио лио лио лист сля лио 51лле лио лио лио лио лио лио лио лио	

- •

•





Georgia Pacific Corporation

90 West Redwood Avenue Fort Bragg, California 95437-3471 Telephone (707) 964-5651

ONTROL SCARD



-3 8K___ 1.3 P.___

C W

T I S

a (j____ (j 🗛

USA:

يتن قياً

May 13, 1997

Mr. Mark Neely North Coast Regional Water Quality Control Board 5550 Skylane Boulevard, Suite A Santa Rosa, CA 95403

Dear Mr. Neely:

Enclosed is the <u>April 1997</u> Monitoring Report for Georgia-Pacific West, Inc. at Fort Bragg (McGuire Ranch) California, as per our Monitoring and Reporting Program No. 92-26.

There has been no amending during the month of April at the McGuire Ranch Site.

We are using the drainage controls and management practices outlined in Order NO. 92-26 of our Waste Discharge Requirements, which consists of retention of a minimum 50 foot buffer between incorporation activities and any watercourse.

If you have any questions, please contact me at 961-3350.

Sincerely,

and Lake

Larry L. Lake Environmental Coordinator

GEORGIA-PACIFIC McGUIRE RANCH REPORT

MONTH OF APRIL 1997

Monitoring and Reporting Order No. 90-154, Soil Amending Project

HAY 15 '97
<u> 20 0 0 0 0 0 0 0 0 0 0 0 0 0 0 0 0 0 0</u>
OR ON
0 sv 0 x
00 <u>0</u> 0
DALCOST D FUE

	Ash Deposited	Rainfall
Week of	North Area	Details
1- 5	420	.00 Inc.
6 - 12	640 .	.00
13 - 19	480	.00
20 - 26	710	1.50
27 - 30	640	.90

3190 ³Yds. 2.40 Inches

The total number of treated acres to date = 123.00 acres

Water Monitoring and Testing

No samples collected for the month of April.

Deposition

There has been no amending activities for the month of April at the McGuire Ranch Site. There has been 40 cubic yards of sludge hauled from the Mendocino City Community Services District. Haul dates were 4/4/97, 4/11/97, 4/23/97 and 4/30/97. Each load was 10 cu. yards.

GEORGIA-PACIFIC WEST, INC. 90 W. Redwood Avenue Fort Bragg, CA 95437

(707) 964-5651

Rainfall for the Month of April 1997


DAY
1
2
3.
4
45
6
7
<u> </u>
<u>8.</u> 9.
<u> </u>
<u> 10. </u>
11.
12.
13
14
<u> </u>
<u> </u>
17
18.
<u>19.</u> 20.
20
21.
<u>21.</u> 22.
23.
24.
<u> 24. </u> 25.
26
26.
<u> </u>
<u> 29. </u>
30.
31

97	
	QAT QAA
RAINFALL	
0	
0	
0	DAUGHED DE
0	sant 211, s (, 211 kryf 121),
0	
0	
0	· ·
0	
0	
0	
0	
0	
0	
0	
0	
0	
0	
1.20	
.30	
.20	
0	
.70	
0	
0	
0	
0	
0	
0	
0	
0	
<u>N/A</u>	
· · · · · · · · · · · · · · · · · · ·	

SWITCOLEDARD

HAY 15'97

35K____05K___ 30____058___



NSPECTOR: MAN	SWRCE 901 (REV. 5-94)	
B840890nen	GEURGIA - PACIFIC CORP.	PT. BRAGG SAWMILL
WOS NUMBER	NAME OF AGENCT OR PARTY RESPONSIBLE FOR DISCHARGE	NAME OF FACILITY
CA0005304	90 W. REDWOOD AVE -	SANE
NPOES NUMBER	AGENCY STREET	FACILITY STREET
2 0	FT. BRAGG, CA	SAME
	AGENCT CITY AND STATE	FACILITY CITY AND STATE
EDULED INSPECTION DATA	LARRY LAKE	SAME
7.05.15 man		ONSITE FACILITY CONTAGT PERSON
LAL INSPECTION DATE	707,964-53514	SAME
	AGENCY PHONE NO. gency (State = 6, State / EPA Joint = J)	FACILITY PHONE NO.


*1/	"A" type compliance Comprehensive inspection in which samples are taken. (EPA Type 6)
31 🖌	"B" type compliance - A routine nonsampling inspection. (EPA type C)
)Z	Noncompliance follow-up — inspection made to verify correction of a previously identified violation.
	Enforcement tolow-up InSpecton made to verify that conditions of an enforcement action are being met.
<u><u>به</u></u>	Complaint Inspector IT-BOB in response to & complaint.
	Pre-requirement Inspection made to gamer into, relative to preparing, motifying, or reacinding requirements.
JS	Misceleneous - Any inscensors type not mentioned above.
	If this is an EPA inspection not mantioned above, clease note type.
	(Type)
	Were violations noise curring the inspection? (YearNorgenting Sample Results)
N	Was this a Cutality Assurance-Based Inspection? (Y/N)
•	•
N	Were closser service stan? (N = No) If YES, then S = Static or F = Flowercuce.

INSPECTION SUMMARY (REQUIRED) (100 character limit)

Were bicassay samples takan? (N = No) If YES, than S = Statis or F = Flowerough.

••

NO VIOLATIONS		
INSPECTOR'S DATAS		
For transmen User: Reviewed by: (1)		(3) Reg. WDS Coordinator -
WDS Data Entry Oster	Regione Soars File Number:	





Georgia Pacific Corporation

90 West Redwood Avenue Fort Bragg, California 95437-3471 Telephone (707) 964-5651

> WALEN LOURENY JONTROL BOARD REGION 1

JUN 19'97

June 16, 1997

Mr. Mark Neely North Coast Regional Water Quality Control Board 5550 Skylane Boulevard, Suite A Santa Rosa, CA 95403

ាល_____ FR_ 0 T/ 🗆 RT____ [] 🗐 🔛 □ \$¥___ 12 .6 __ TTU DA 6-20-97 O ALSUFE DE 96-096

Dear Mr. Neely:

Enclosed is the <u>May 1997</u> Monitoring Report for Georgia-Pacific West, Inc. at Fort Bragg (McGuire Ranch) California, as per our Monitoring and Reporting Program No. 92-26.

There has been no amending during the month of May at the McGuire Ranch Site.

We are using the drainage controls and management practices outlined in Order NO. 92-26 of our Waste Discharge Requirements, which consists of retention of a minimum 50 foot buffer between incorporation activities and any watercourse.

If you have any questions, please contact me at 961-3350.

Sincerely,

any L. Lake

Larry L'Lake Environmental Coordinator

cc: R.C. Sherwood

GEORGIA-PACIFIC McGUIRE RANCH REPORT

MONTH OF MAY 1997

Monitoring and Reporting Order No. 90-154, Soil Amending Project

	Ash Deposited	Rainfall
Week of	North Area	Details
1 - 3	240	.00 Inc.
4 - 10	680	.00
11 - 17	570	.00
18 - 24	400	00
25 - 31	590	00

2480 ______3Yds.

00 Inches

The total number of treated acres to date = 123.00 acres

Water Monitoring and Testing

No samples collected for the month of May.


Deposition

There has been no amending activities for the month of April at the McGuire Ranch Site. There has been 30 cubic yards of sludge hauled from the Mendocino City Community Services District. Haul dates were 5/10/97, 5/18/97, and 5/24/97. Each load was 10 cu. yards.

GEORGIA-PACIFIC WEST, INC. 90 W. Redwood Avenue Fort Bragg, CA 95437 (707) 964-5651

Rainfall for the Month of May 1997

DAY		RAINFALL
1.		0
2.		0
3.		0
4.		0
5.		0
6	· · · · · · · · · · · · · · · · · · ·	0
7.		0
8.		0
9.		0
10.		0
11.		0
12.		0
13.		0
14.		0
15.		0
16		0
17		0
18		0
19.		0
20		0
21		
22		0
23,		0
24		0
25		0
26.		0
27		0
28.		0
		0
<u> </u>		0
<u> </u>		<u> </u>





Georgia Pacific Corporation

90 West Redwood Avenue Fort Bragg, Celifornia 95437-3471 Telephone (707) 964-5651

WATER QUALITY CONTROL BOARD REGION 1

July 15, 1997

Mr. Mark Neely North Coast Regional Water Quality Control Board 5550 Skylane Boulevard, Suite A Santa Rosa, CA 95403

JUL 17 '97 96-096 🖸 BX 018 13 CJ XCF8 -C) KD **[]** 8T CT PG. CD JH D SW O JS D BP 7-18-97 I ALL STAFF I FILE

Dear Mr. Neely:

Enclosed is the June 1997 Monitoring Report for Georgia-Pacific West, Inc. at Fort Bragg (McGuire Ranch) California, as per our Monitoring and Reporting Program No. 92-26.

There has been no amending during the month of June at the McGuire Ranch Site.

We are using the drainage controls and management practices outlined in Order NO. 92-26 of our Waste Discharge Requirements, which consists of retention of a minimum 50 foot buffer between incorporation activities and any watercourse.

If you have any questions, please contact me at 961-3350.

Sincerely,

am

Larry L. Lake Environmental Coordinator

cc: R.C. Sherwood

GEORGIA-PACIFIC McGUIRE RANCH REPORT

MONTH OF JUNE 1997

Monitoring and Reporting Order No. 90-154, Soil Amending Project

	Ash Deposited	Rainfall
Week of	North Area	Details
1 - 7	220	.00 Inc.
8 - 14	530 .	.00
15 - 21	520	.00
22 - 28	340	00
28 - 30	490	00

2100 ³Yds.

00 Inches

The total number of treated acres to date = 123.00 acres

Water Monitoring and Testing

No samples collected for the month of June.

Deposition


There has been no amending activities for the month of April at the McGuire Ranch Site. There has been 20 cubic yards of sludge hauled from the Mendocino City Community Services District. Haul dates were 6/8/97 and 6/24/97. Each load was 10 cu. yards.

GEORGIA-PACIFIC WEST, INC. 90 W. Redwood Avenue

90 W. Redwood Avenue Fort Bragg, CA 95437 (707) 964-5651

Rainfall for the Month of June 1997

DAY		RAINFALL
1.		0
2		0
3		0
• 4.		0
5.		0
6.		0
7.		0
8.	· · · · · · · · · · · · · · · · · · ·	0
9.		0
10.		0
11		0
12.		0
13.		0
14.		0
<u>14.</u> 15.	· ·	0
16.		0
17.		0
18.		0
19.		0
20.		0
21.		0
22.		0
23.		0
24		0
25.		0
26.		0
27.		0
28.		0
29.		0
	·	0
31		N/A





NORTH COAST REGIONAL WATER QUALITY CONTROL BOARD

To: Frank Reichmuth

July 28, 1997

From: Mark Neely

Subject: Compliance Inspection Of G-P Ft. Bragg Sawmill

On May 15 1997 I undertook a level 'B' inspection of the subject facility. I was accompanied by Larry Lake, The Environmental Safety and Health Supervisor for the mill. The weather was sunny and cool.

There has been little change at the mill. Space has been at a premium at the southern end of the property, adjacent to the sawmill. There is still a lot of unpaved storage area, but their practices appear to keep sediment discharge to a minimum.

Their pile of woodwaste is quite high, but under control. The concrete settling ponds, which are slated for eventual replacement, were getting full (approximately 75-80% of capacity). They will be cleaned out soon.

There was no evidence of any water quality violation at the time of my inspection (there has been no rain for a number of weeks).

Associate Engineering Geologist CEG #1582



(

S M


²4



tert but



The Deck



----Kinder to Split speen ۰. . , ٠ . . Type / Kay in Survey .

-



 $(\sum_{i=1}^{n} \frac{1}{i})$ Prsh tr r foor ~ Split, y IL Ć •

.


.

, , ,





Rud . C.

Child He Jabe



Beck at Startigile (and Rain) Crun Downstreem access Little V2 - 7 Cook, Correct . Little Velley Course, Downstreem • - Velloy Courk, April 100







Georgia Pacific Corporation

90 West Redwood Avenue Fort Bragg, California 95437-3471 Telephone (707) 964-5651

WATER QUALITY ONTROL BOARD **REGION 1**

AUG 15'97

August 13, 1997

Mr. Mark Neely North Coast Regional Water Quality Control Board 5550 Skylane Blvd. Santa Rosa, CA 95403

 □ BK 	🖸 BK
	D LR
Q FR	
	CI KO
🖸 JH	0 PG
🖸 SW	🖸 JS
ÉT TO	ח 200

Dear Mr. Neely:

In response to your draft letter dated June 24, 1997, there is one addition to the letter that we would request. GPW would request that a physical date of 4/30/98 be submitted as the date when GPW will submit All STAFF OFFILE stormwater runoff reduction program which identifies the recommended improvements and the dates for these improvements.

The three items in the letter are required if the coarse of action is to pursue the project of connecting to the City of Fort Bragg's outfall line. We are still pursuing alternative methods, and if any other methods are chosen, GPW will contact you with the details of the method. As of now, we will still be moving on with the purpose of connection to the outfall pipe.

If you have any questions, please contact me at 961-3350.

Sincerely,

Larry L. Lake Environmental Coordinator

cc: R. Sherwood R. Holen STATE OF CALIFORNIA - CALIFORNIA ENVIRONMENTAL PROTECTION AGENCY

PETE WILSON, Governor

CALIFORNIA REGIONAL WATER QUALITY CONTROL BOARD NORTH COAST REGION

NORTH COAST REGION 5550 SKYLANE BLVD. SUITE A SANTA ROSA, CA 95403 PHONE: (707) 576-2220



August 14, 1997

Mr. Larry Lake Georgia-Pacific Corporation 90 W. Redwood Ave. Fort Bragg, CA 95437

Dear Mr. Lake,

Subject: Fort Bragg Sawmill

On June 12, we met with you and other representatives of Georgia-Pacific Corporation, and representatives of the City of Fort Bragg. The meeting was to go over all the issues raised by your proposal to divert your treated industrial waste, which includes wet scrubber waste containing cyanide, to the City of Fort Bragg's sewage treatment plant's outfall line. This project is intended to correct the occasional discharge of cyanide from the sawmill log pond to the Pacific Ocean during periods of heavy rainfall runoff. This letter will serve to verify the agreements we made at that time.

- 1) Georgia-Pacific Corporation will provide a schematic flow diagram and a description of the seasonal variation of both flow and concentration of the treated industrial waste stream. A dilution curve will need to be calculated for the combined flow of the City of Fort Bragg's discharge and the treated industrial waste discharge to the outfall.
- 2) Georgia-Pacific Corporation will analyze the treated industrial waste stream for constituents in both Table A and Table B of the Ocean Plan, and will include chronic toxicity monitoring as defined in the Ocean Plan. This monitoring will include both a wet and dry season discharge. The results will be used by the Regional Water Board to determine which Table A and Table B constituents will be included in the revised NPDES permit and if there may be any synergistic effects of the combined discharges.
- 3) Georgia Pacific Corporation will conduct a stormwater runoff reduction program and will identify improvements to the stormwater runoff system to the Regional Water Board. This will be due on April 30, 1997. The final compliance date for control of cyanide discharges of December 31, 1997 will be suspended to allow you time to adequately characterize the flow and composition of the waste stream over both a wet and dry season.

Feel free to call me at 576-2689 with any questions you may have.

Mark K. Neely Associated Engineering Geologist

MKN:tmk\gpfbltr2.doc

cc: Dave Goble, City of Fort Bragg



Georgia Pacific Corporation

90 West Redwood Avenue Fort Bragg, California 95437-3471 Telephone (707) 964-5651

WATER QUALITY CONTROL BOARD **REGION** 1

AUG 20'97

96-096

August 15, 1997

Mr. Mark Neely North Coast Regional Water Quality Control Board 5550 Skylane Boulevard, Suite A Santa Rosa, CA 95403

 □ EK
 □ RK

 □ CJ
 □ LR

 □ CJ
 □ LR

 □ FR
 □ TW

 □ RT
 □ KD

 □ JH
 □ PG

 □ SW
 □ JS

 □ TD
 □ ALL STAFF □ FILE

Dear Mr. Neely:

Enclosed is the July 1997 Monitoring Report for Georgia-Pacific West, Inc. at Fort Bragg (McGuire Ranch) California, as per our Monitoring and Reporting Program No. 92-26.

There has been no amending during the month of July at the McGuire Ranch Site.

We are using the drainage controls and management practices outlined in Order NO. 92-26 of our Waste Discharge Requirements, which consists of retention of a minimum 50 foot buffer between incorporation activities and any watercourse.

If you have any questions, please contact me at 961-3350.

Sincerely,

any L. Lake

Larry L. Lake Environmental Coordinator

cc: R.C. Sherwood

GEORGIA-PACIFIC McGUIRE RANCH REPORT

MONTH OF JULY 1997

Monitoring and Reporting Order No. 90-154, Soil Amending Project

	Ash Deposited	Rainfall
Week of	North Area	Details
1 - 5	120	.00 Inc.
6 - 12	420	.00
13 - 19	380	.00
20 - 26	340	.00
27 - 31	490	.00
	1750	00 Inches

³Yds,

The total number of treated acres to date = 123.00 acres

Water Monitoring and Testing

No samples collected for the month of July.

Deposition

There has been no amending activities for the month of July at the McGuire Ranch Site. There has been 40 cubic yards of sludge hauled from the Mendocino City Community Services District. Haul dates were 07/07/97, 07/13/97, 07/19/97 and 07/25/97. Each load was 10 cu. yards.


GEORGIA-PACIFIC WEST, INC. 90 W. Redwood Avenue Fort Bragg, CA 95437 (707) 964-5651

Rainfall for the Month of July 1997

DAY
<u> </u>
<u> </u>
3
4
5
<u>4.</u> <u>5.</u> <u>6.</u> <u>7.</u> <u>8.</u> <u>9.</u>
7
<u> </u>
9
10.
<u> 11. </u>
<u> 12. </u>
13.
10.
16.
<u> </u>
18
<u> 19.</u> 20.
20
21
22.
23
24
25
<u> 25.</u> 26.
27.
28
29,
<u>30.</u>
31

(...

RAINFALL
0
0
0
0
0
0
0
0
0
0
0
0
0
0
0
0
0
0
0
0
0
0
0
0
0
00
0
0
0
0





Georgia-Pacific Corporation

Georgia-Pacific West, Inc. A wholly owned subsidiary 90 West Redwood Avenue Fort Bragg, California 95437-3471

WATER QUALITY

CONTROL BOARD **REGION**¹ SEP 1 8 '97 96-096 🖸 BK **X**FR CI KD D PG D JH DJS. DAP 9-19. CI TD D ALL STAFF D FILE

September 11, 1997

Mr. Mark Neely North Coast Regional Water Quality Control Board 5550 Skylane Boulevard, Suite A Santa Rosa, CA 95403

Dear Mr. Neely:

Enclosed is the August 1997 Monitoring Report of Georgia-Pacific West, Inc. at Fort Bragg (McGuire Ranch) California, as per our Monitoring and Reporting Program No. 92-26.

There have been 10 acres of amending activities for the month of August 1997 at the McGuire Ranch Site.

We are using the drainage controls and management practices outlined in Order No. 92-26 of our Waste Discharge Requirements, which consists of retention of a minimum 50 foot buffer between incorporation activities and any watercourse.

If you have any questions, please contact me at 961-3350.

Sincerely,

Larry L. Lake Environmental Coordinator Fort Bragg Operations

cc: R.C. Sherwood

GEORGIA-PACIFIC McGUIRE RANCH REPORT

MONTH OF AUGUST 1997

Monitoring and Reporting Order No. 90-154, Soil Amending Project

	Ash Deposited	Rainfall
Week of	North Area	Details
1 - 2	400	.00 Inches
3 - 9	440 Yds.	.00
10 - 16	360	.00
17 - 23	480	.00
24 - 31	160	.00
	1840 3	.00 Inches
	Yds.	

The total number of treated acres to date = 133.00 acres

Water Monitoring and Testing

No samples collected for the month of August.

Deposition

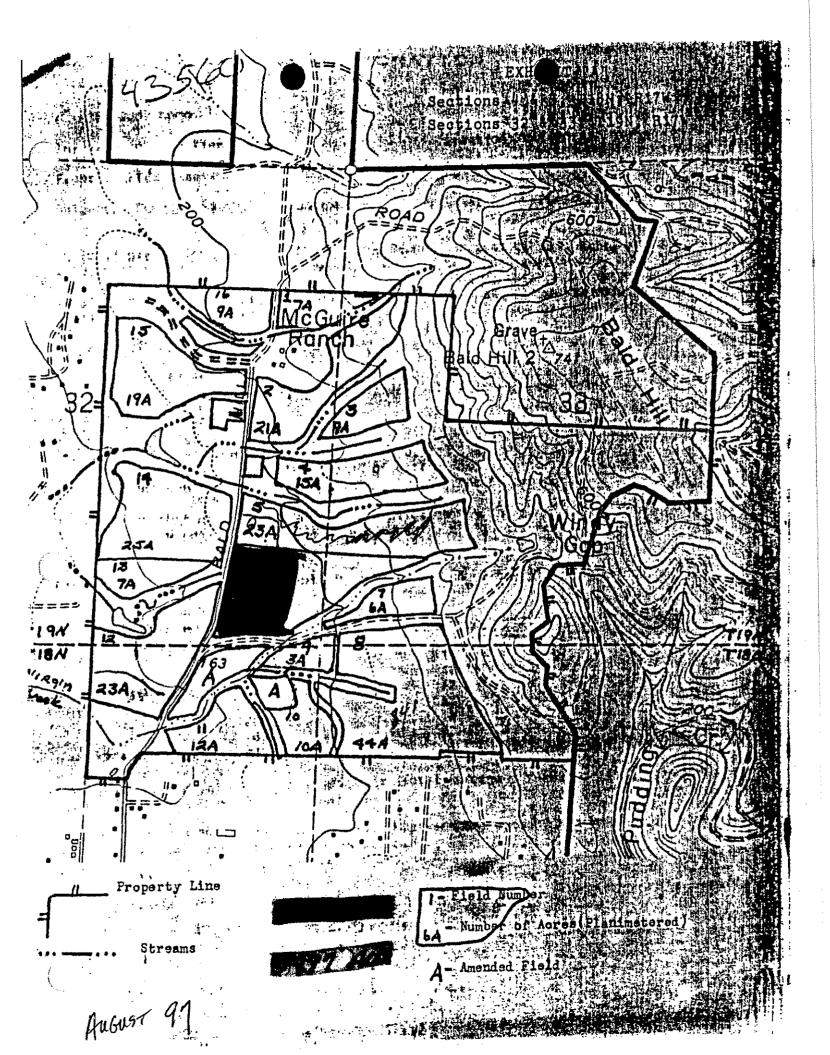
There has been 10 acres of amending activities for the month of August at the McGuire Ranch Site.


GEORGIA-PACIFIC WEST, INC. 90 W. Redwood Avenue Fort Bragg, CA 95437 (707) 964-5651

Rainfall for the Month of August 1997

DAY	_
1.	
2.	_
3.	
4	_
5	
6.	
7.	
8	
9.	
10	
11	
12	
13.	
14	
15	
<u> </u>	
<u> </u>	
<u> </u>	
19	
20	
21	
22	
23	
24	
25	
26	
27	
28	
29	
31	

RAINFALL
0
0
0
0
0
0
0
0
0
· 0
0
0
0
0
00
00
0
0
0
0
0
0
0
0
0
0
0
0
0
0







Georgia-Pacific Corporation

Georgia-Pacific West, Inc. A wholly owned subsidiary 90 West Redwood Avenue Fort Bragg, California 95437-3471

· .	WATER QUALITY CONTROL BOARD REGION 1	
	96-096 OCT 16'97	
	XZFR C TW	
	C RT C KD	
	🗆 JH 🖸 PG	
	🖸 SW 🖸 JS	
	D TD D/0-17-97	
·	ALL STAFF D FILE	

October 14, 1997

Mr. Mark Neely North Coast Regional Water Quality Control Board 5550 Skylane Boulevard, Suite A Santa Rosa, CA 95403

Dear Mr. Neely:

Enclosed is the September 1997 Monitoring Report of Georgia-Pacific West, Inc. at Fort Bragg (McGuire Ranch) California, as per our Monitoring and Reporting Program No. 92-26.

There have been 5 acres of amending activities for the month of September 1997 at the McGuire Ranch Site.

We are using the drainage controls and management practices outlined in Order No. 92-26 of our Waste Discharge Requirements, which consists of retention of a minimum 50 foot buffer between incorporation activities and any watercourse.

If you have any questions, please contact me at 961-3350.

Sincerely,

Larry L. Lake Environmental Coordinator Fort Bragg Operations

cc: R.C. Sherwood

MONTH OF SEPTEMBER 1997

Monitoring and Reporting Order No. 90-154, Soil Amending Project

,	Ash Deposited	Rainfall
Week of	North Area	Details
1 - 6	400	.00 Inches
7 - 13	440 Yds.	.00
14 - 20	360	.00
21 - 27	480	.00
28 - 30	160	.00
	1840 3	.00 Inches
	Yds.	

The total number of treated acres to date = 138.00 acres

Water Monitoring and Testing

No samples collected for the month of September.

Deposition

There has been 5 acres of amending activities for the month of September at the McGuire Ranch Site. There has been 30 cubic yards of sludge hauled from the Mendocino City Community Services District. Haul dates were 09/01/97, 09/15/97 and 09/28/97. Each load was 10 cubic yards.

GEORGIA-PACIFIC WEST, INC.

90 W. Redwood Avenue Fort Bragg, CA 95437 (707) 961-3350

Rainfall for the Month of September 1997

DAY		RAINFALL
1.	-	<u> </u>
2.	-	0
3.	-	0
4.	<u>م</u>	0
5.	-	0
<u> </u>	-	0
7.	• •	0
8.		0
9.		0
10.	•	0
<u>t1.</u>	•	0
12.		0
13.		0
14.		0
15.		0
<u> </u>		0
17.		0
18.		0
<u>19,</u>		- 0 -
20.		0
21.		0
22.	· · · · · · · · · · · · · · · · · · ·	0
23.		0
<u> </u>	4	<u> </u>
25		. 0
<u> </u>		0
27.		0
28.		0
29.	:	0
30.		0



Georgia-Pacific Corporation

Georgia-Pacific West, Inc. A wholly owned subsidiary 90 West Redwood Avenue Fort Bragg, California 95437-3471

WATER QUALITY CONTROL BOARD REGION 1

NOV 1 4 '97

 $\begin{array}{c} \Box \ BK _ & \Box \ RK _ \\ \Box \ CJ _ & \Box \ LR _ \\ \hline \Box \ CJ _ & \Box \ LR _ \\ \hline \Box \ CJ _ & \Box \ LR _ \\ \hline \Box \ CJ _ & \Box \ TW _ \\ \hline \Box \ RT _ & \Box \ KD _ \\ \hline \Box \ JH _ & \Box \ PG _ \\ \hline \Box \ SW _ & \Box \ JS _ \\ \hline \Box \ TD _ & \Box \ \frac{11-12-97}{12-97} \\ \hline \Box \ ALL \ STAFF \ \Box \ FH.E \qquad \mathcal{B}. \mathcal{P}$

November 11, 1997

Mr. Mark Neely North Coast Regional Water Quality Control Board 5550 Skylane Boulevard, Suite A Santa Rosa, CA 95403

Dear Mr. Neely:

Enclosed is the October 1997 Monitoring Report of Georgia-Pacific West, Inc. at Fort Bragg (McGuire Ranch) California, as per our Monitoring and Reporting Program No. 92-26. = 96-096

There have been no amending activities for the month of October 1997 at the McGuire Ranch Site.

We are using the drainage controls and management practices outlined in Order No. 92-26 of our Waste Discharge Requirements, which consists of retention of a minimum 50 foot buffer between incorporation activities and any watercourse.

If you have any questions, please contact me at 961-3350.

Sincerely,

Larry L. Lake Environmental Coordinator Fort Bragg Operations

cc: R. Holen R. Sherwood

MONTH OF OCTOBER 1997

Monitoring and Reporting Order No. 90-154, Soil Amending Project

	Ash Deposited	Rainfall
Week of	North Area	Details
1 - 4	400	.00 Inches
5 - 11	440 Yds.	.00
12 - 18	360	.00
19 - 25	480	.00
26 - 31	160	.55
		۲. بر من
	1840 3	.55 Inches
	Yds.	

The total number of treated acres to date = 138.00 acres

Water Monitoring and Testing

No samples collected for the month of October.


Deposition

There has been no amending activities for the month of October at the McGuire Ranch Site. There has been 40 cubic yards of sludge hauled from the Mendocino City Community Services District. Haul dates were 10/03/97, 10/09/97, 10/19/97 and 10/26/97. Each load was 10 cubic yards.

GEORGIA-PACIFIC WEST, INC. 90 W. Redwood Avenue Fort Bragg, CA 95437 (707) 961-3350

Rainfall for the Month of October 1997

DAY	· · · · · · · · · · · · · · · · · · ·	RAINFALL
1.		0
2		0
3.		0
4		0
5.		0
6		0
7		0
8,		0
9		0
10.		0
11		0
12		0
13,		0
<u> 14. </u>		0
15.		0
<u> </u>		0
17		0
18		0
19		0
20		0
21.		0
22		0
23		0
24		0
25		0
26		0
27		0`
28		0
29,		0
30		.25
<u> </u>		30





Georgia-Pacific Corporation

Georgia-Pacific West, Inc. A wholly owned subsidiary 90 West Redwood Avenue Fort Bragg, California 95437-3471

WATER QUALITY CONTROL BOARD REGION 1

December 11, 1997

Mr. Mark Neely North Coast Regional Water Quality Control Board 5550 Skylane Boulevard, Suite A Santa Rosa, CA 95403

DEC 16 '97 D RK_ CI BK **D** (A___ FR. Q 26, HL 🗆 0,3 D SW 0 12.16.97 OT 10 BP 96-096 I ALL STAFF I FILE

Dear Mr. Neely:

Enclosed is the November 1997 Monitoring Report of Georgia-Pacific West, Inc. at Fort Bragg (McGuire Ranch) California, as per our Monitoring and Reporting Program No. 92-26.

There have been no amending activities for the month of November 1997 at the McGuire Ranch Site.

We are using the drainage controls and management practices outlined in Order No. 92-26 of our Waste Discharge Requirements, which consists of retention of a minimum 50 foot buffer between incorporation activities and any watercourse.

If you have any questions, please contact me at 961-3350.

Sincerely,

Larry L. Lake Environmental Coordinator Fort Bragg Operations

cc: R.C. Sherwood

MONTH OF NOVEMBER 1997

Monitoring and Reporting Order No. 90-154, Soil Amending Project

	Ash Deposited	Rainfall
Week of	North Area	Details
1 -	0 Yds.	.00 Inches
2 - 8	440	.00
9 - 15	360	.00
16 - 22	480	.00
23 - 29	160	.00
30 -		· · · · · · · · · · · · · · · · · · ·
	1840 3	.00 Inches
	Yds.	

The total number of treated acres to date = 138.00 acres

Water Monitoring and Testing

No samples collected for the month of November.

Deposition

There has been no amending activities for the month of November at the McGuire Ranch Site. There has been 30 cubic yards of sludge hauled from the Mendocino City Community Services District. Haul dates were 11/04/97, 11/12/97 and 11/23/97. Each load was 10 cubic yards.

GEORGIA-PACIFIC WEST, INC.

90 W. Redwood Avenue Fort Bragg, CA 95437 (707) 961-3350

Rainfall for the Month of November 1997

DAY		RAINFALL
1		0
2.		0
3.		0
4		.25"
5.		0
<u> </u>		0
7.		0
8.		0
9		0
10		.3"
11		0
12.		.75"
13.		
<u>14.</u> <u>15.</u>		0
15		.5"
<u>16.</u>		<u></u>
17.		0
		0
19		
20.		0
21		<u>0</u>
22		0
23.		.3"
24		0
25.		1.0"
26		0
27.		0
28.		0
<u>29.</u>		0
30	· · · · ·	<u>1.75"</u>



Georgia Pacific Corporation

Georgia-Pacific West, Inc. A wholly owned subsidiary 90 West Redwood Avenue Fort Bragg, California 95437-3471 Telephone (707) 964-5651



JAN 16 '98

O TW

🗋 KĐ

O PG

🖸 JS

ALL STAFF D FILE

1 - Z

D.BK

🗆 (J

R) FR

X PRT

C) JH

SW SW

🖸 TD

January 12, 1998

Mr. Mark Neely North Coast Regional Water Quality Control Board 5550 Skylane Boulevard, Suite A Santa Rosa, CA 95403

96-096

Dear Mr. Neely:

Enclosed is the <u>December 1997</u> Monitoring Report for Georgia-Pacific West, Inc. at Fort Bragg (McGuire Ranch) California, as per our Monitoring and Reporting Program No. 92-26.

There has been no amending activities for the month of December at the McGuire Ranch Site.

We are using the drainage controls and management practices outlined in Order NO. 92-26 of our Waste Discharge Requirements, which consists of retention of a minimum 50 foot buffer between incorporation activities and any watercourse.

If you have any questions, please contact me at 961-3350.

Sincerely,

Kany L. Lake

Larry L. Lake Environmental Coordinator Fort Bragg Operations

cc: R.C. Sherwood

MONTH OF DECEMBER 1997

Monitoring and Reporting Order No. 90-154, Soil Amending Project

	Ash Deposited	Rainfall
Week of	North Area	Details
1 - 6	0	,00 Inches
7 - 13	440 Yds.	2.40
14 - 20	360	.75
21 - 27	480	.00
28 - 31	160	.00
	1440 3	3.15 Inches
	Yds.	

The total number of treated acres to date = 138.00 acres

Water Monitoring and Testing

No samples collected for the month of December.


Deposition

There have been no amending activities for the month of December at the McGuire Ranch Site. There has been 30 cubic yards of sludge hauled from the Mendocino City Community Services District. Haul dates were 12/04/97, 12/17/97, and 12/26/97. Each load was 10 cubic yards.

GEORGIA-PACIFIC WEST, INC. 90 W. Redwood Avenue Fort Bragg, CA 95437 (707) 964-5651

Rainfall for the Month of December 1997

DAY	RAINFALL
<u> </u>	0
2.	0
3.	0
4.	0
5.	0
6.	0
7	1.6"
8.	.30"
9	0
10.	0
11.	0
12.	0
13.	.50"
14	.75"
15.	0
16.	0
17.	0
18	0
19.	0
20.	0
21	0
22.	0
23.	0
24	0
25.	0
26.	0
27.	0
28	0
29	0
30.	0
31	0
	, -



		FACILITIES INSPECTION REPO	
	OR:	SWRCB 001 (REV. 1-91)	PCA System Task No.
38409	SGOMEN	CEORGIA - PACIFIC	
	NUMBER	NAME OF AGENCY OR PARTY RESPONSIBLE FOR DISC	CHARGE
CA 000		FT. BRAGG SALMILL	
		NAME OF FACILITY	
(YY) (MM)		ONSITE FACILITY CONTACT PERSON	······································
	SPECTION DATA	67-7 0. 120-	
ACTUAL INSPEC	- 16 (YYMM DD)	FACILITY PHONE NO.	TITLE
5		= S, State / EPA Joint = J)	
<u>N</u>		 Compliance Inspection of an NPDES facility as require 	ed by the section 106 grant workplan? (Y/N) If
R	send a copy of this report		
		INSPECTION TYPE (Check One)	
A1/	"A" type compliance Co	mprehensive inspection in which samples are taken. (EP.	A Type S)
B1	. "B" type compliance A n	outine nonsampling inspection. (EPA type C)	
	Noncompliance follow-up	Inspection made to verify correction of a previously ident	tified violation.
03		spection made to verify that conditions of an enforcement	
04		de in response to a complaint.	M
05		on made to gather info. relative to preparing, modifying, o	r rescinding requirements.
		ction type not mentioned above.	¥ · ·
		If this is an EPA inspection not mention	
	(Туре)	(e.gbiomonitoring, performance	auon, unagriusuc, etc.)
<u> </u>			بيهيز المحافظة والتكريمات فالشوار وبالتكريم وبالتلوي والمرود فاستعد
<u> </u>	Were violations noted duri	ng this inspection? (Yes/No/Pending Sample Results)	
	4		
	Was this a Quality Assuran	ce-Based Inspection? (Y/N)	
	Were bioassay samples tak	en? (N = No) If YES, then S = Static or F = Flowthro	ough.
			<u></u>
	INSPECT	ION SUMMARY (REQUIRED) (100 cha	racter limit)
		<u>DISCHARGE EK</u>	OH_LOG_YARD
EKCE	<u>ssive</u>	K_TURBID	
		hore	DATE
		7	
		M "	
For Internal	Use: Reviewed by: (1)	(2)	
	WDS Data Entry Date:	- ·	Reg. WDS Coordinator

•

		SPECTION REPORT 001 (REV, 1-91) (Page 2)	· · ·	
	VIOLATION	(IF APPLICABLE)		
VIOLATION TYPE? (A-G) DATE OF VIOLATION (YYMMDD): <u>98.01.16</u> DESCRIPTION (200 Character Limit): <u>STORT</u> <u>DISCHARGING</u> T <u>LEDISCOLOR(N</u>	URBID L	JATER TO	POINT OCEAN.	VISIR
		SPECTION CHECKLI	ST	
Permit Flow Flow Labor	M= Merginał, U = Unsatisfe Measurement ratories leceiving Waters	actory, N = Not Evaluated) Pretreatment Compliance Schedules Self-Monitoring	Operations & M Sludge Dispose Other	
(1-5) Overall Facility Operation Eve ADDITIONAL COMMENTS, SP FUTURE INSPECTIONS, N	PECIAL INSTRUC	TIONS, ITEMS FOR		
MERO TO FOLLON				
HISTORICAL INFORMATION:	MOST RECEN	T INSPECTIONS:	MOST RECENT VIOLA	TIONS:

---- a

ORDER NO. DATE ADOPTED TYPE

ł

MOST RECENT INSPECTIONS: DATE INSP. TYPE VIOLATIONS? MOST RECENT VIOLATIONS: VIOL TYPE DATE 

Georgia Pacific Corporation

90 West Redwood Avenue Fort Bragg, California 95437-3471 Telephone (707) 964-5651

WATER GUALITY CONTROL BOARD **REGION 1**

FEB 27 '98

February 26, 1998

Mr. Mark Neely North Coast Regional Water Quality Control Board 5550 Skylane Boulevard, Suite A Santa Rosa, CA 95403 $\begin{array}{c} -\Box & BK \\ \Box & CJ \\ \hline & RT \\ \hline & \Box & KD \\ \hline & CJ \\ \hline & RT \\ \hline & RT \\ \hline & CJ \\ \hline & RT \\ \hline & RT \\ \hline & CJ \\ \hline & RT \\$

Dear Mr. Neely:

Enclosed is the <u>January 1998</u> Monitoring Report for Georgia-Pacific West, Inc. at Fort Bragg (McGuire Ranch) California, as per our Monitoring and Reporting Program No. 92-26.

There has been no amending activities for the month of January at the McGuire Ranch Site.

We are using the drainage controls and management practices outlined in Order NO. 92-26 of our Waste Discharge Requirements, which consists of retention of a minimum 50 foot buffer between incorporation activities and any watercourse.

If you have any questions, please contact me at 961-3350.

Sincerely,

Larry L. Lake

Larry L. Lake Environmental Coordinator Fort Bragg Operations

cc: R.C. Sherwood

MONTH OF JANUARY 1998

Monitoring and Reporting Order No. 90-154, Soil Amending Project

	Ash Deposited	Rainfall
Week of	North Area	Details
1 - 3	0	.00 Inches
4 - 10	440 Yds.	1.10
11 - 17	280	6.40
18 - 24	400	3.70
25 - 31	250	7.85
	1370 3	19.05 Inches
	Yds.	

The total number of treated acres to date = 138.00 acres

Water Monitoring and Testing

No samples collected for the month of January.


Deposition

There have been no amending activities for the month of January at the McGuire Ranch Site. There has been 40 cubic yards of sludge hauled from the Mendocino City Community Services District. Haul dates were 1/06/98, 1/09/98, and 1/22/98 & 1/29/98. Each load was 10 cubic yards.

GEORGIA-PACIFIC WEST, INC. 90 W. Redwood Avenue Fort Bragg, CA 95437 (707) 964-5651

Rainfall for the Month of January 1998

DAY				RAINFALL
1.				0
2.				0
3.				0
4.		1		0
5.				0
6.				0
7.	•			0
8.				.0
9	· .			0
10.				1.1
11.				2.0
12.				.25
<u>12.</u> 13.				.75
14				1.9
15.				.5
16.				.5
17.				.5
18.				1.25
19.				· .25
20.				0
21			· · ·	.4
22.				.7
23.				1.1
24.				0
25.				1.0
26.				2.5
27.				1,5
28.				1.0
29.			-	1.6
30.			-	.25
31.			-	0







Georgia-Pacific Corporation

Georgia-Pacific West, Inc. A wholly owned subsidiary 90 West Redwood Avenue Fort Bragg, California 95437-3471 Telephone (707) 964-5651

March 15, 1998

Mr. Mark Neely North Coast Regional Water Quality Control Board 5550 Skylane Boulevard, Suite A Santa Rosa, CA 95403

Dear Mr. Neely:

Enclosed is the <u>February 1998</u> Monitoring Report for Georgia-Pacific West, Inc. at Fort Bragg (McGuire Ranch) California, as per our Monitoring and Reporting Program No. 92-26.

There has been no amending activities for the month of February at the McGuire Ranch Site.

We are using the drainage controls and management practices outlined in Order NO. 92-26 of our Waste Discharge Requirements, which consists of retention of a minimum 50 foot buffer between incorporation activities and any watercourse.

If you have any questions, please contact me at 961-3350.

Sincerely,

, Lake

Larry L. Lake Environmental Coordinator

cc: R.C. Sherwood

WATER QUALITY CONTROL BOARD REGION 1

MAR 24 '98

□ 8K____ □ RK____ □ CJ___ □ LR____ 29 FR___ □ TW___ □ RT___ □ KD____ □ JH___ □ PG____ □ SW___ □ JS____ □ TD___ □ <u>3-25</u>-98 □ ALL STAFF □ FILE SA

96-096

MONTH OF FEBRUARY 1998

Monitoring and Reporting Order No. 90-154, Soil Amending Project

	Ash Deposited	Rainfall
Week of	North Area	Details
1 - 7	140	4.65 Inches
8 - 14	210 Yds.	3.60
9 - 21	150	2.85
22 - 28	230	1.70

730 3 Yds. 12.80 Inches

The total number of treated acres to date = 138.00 acres

Water Monitoring and Testing

No samples collected for the month of February.

Deposition

There has been no amending activities for the month of February at the McGuire Ranch Site. There has been 20 cubic yards of sludge hauled from the Mendocino City Community Services District. Haul dates were 2/20/98 and 2/28/98. Each load contained 10 cubic yards.



GEORGIA-PACIFIC WEST, INC.

90 W. Redwood Avenue Fort Bragg, CA 95437 (707) 964-5651

Rainfall for the Month of February 1998

DAY	RAINFALL
1.	.70
2.	1.30
3.	.60
4.	.15
5.	.70
6.	1.20
7.	N/A
8.	N/A
9.	.10
10.	1.10
11	1.25
12.	.25
13,	.90
14	N/A
15	N/A
16.	.20
17.	.50
18.	1.0
<u> 19. </u>	.80
20.	.35
21.	N/A
22.	<u>N/A</u>
23.	.50
24.	.30
25	0
26.	.40
27.	.50
28	0
29.	0
30.	0
31.	0
······································	·



Georgia-Pacific Corporation

Georgia-Pacific West, Inc. A wholly owned subsidiary 90 West Redwood Avenue RWDCB^Bragg, California NORTHDOGAS471 REGIONhone (707) 964-5651

APR 22 78

April 20, 1998

Mr. Mark Neely North Coast Regional Water Quality Control Board 5550 Skylane Boulevard, Suite A Santa Rosa, CA 95403

🖸 CJ ____ XPFR **O** AT CI KD HL D D PG 🖸 JS 96-096 OTD_ 🗋 ALL STAFF 0 BOARD 4-24-98 0

Dear Mr. Neely:

Enclosed is the <u>March 1998</u> Monitoring Report for Georgia-Pacific West, Inc. at Fort Bragg (McGuire Ranch) California, as per our Monitoring and Reporting Program No. 92-26.

There has been no amending activities for the month of March at the McGuire Ranch Site.

We are using the drainage controls and management practices outlined in Order NO. 92-26 of our Waste Discharge Requirements, which consists of retention of a minimum 50 foot buffer between incorporation activities and any watercourse.

If you have any questions, please contact me at 961-3350.

Sincerely,

any L. Lake

Larry L. Lake Environmental Coordinator

cc: R.C. Sherwood

MONTH OF MARCH 1998

Monitoring and Reporting Order No. 90-154, Soil Amending Project

	Ash Deposited	Rainfall
Week of	North Area	Details
1 - 7	320	1.95 Inches
8 - 14	240 Yds.	2.75
15 - 21	160	1.30
22 - 28	280	1.00
29 - 31	140	2.75
	1140 3	9.75 Inches
	Yds.	

The total number of treated acres to date = 138.00 ____acres

Water Monitoring and Testing

No samples collected for the month of March.

Deposition

There has been no amending activities for the month of March at the McGuire Ranch Site. There has been 10 cubic yards of sludge hauled from the Mendocino City Community Services District. Haul date was 3/20/98. The load contained 10 cubic yards.



GEORGIA-PACIFIC WEST, INC. 90 W. Redwood Avenue Fort Bragg, CA 95437 (707) 964-5651

Rainfall for the Month of March 1998

$ \underline{DAY} \\ \underline{1.} \\ \underline{2.} \\ \underline{3.} \\ \underline{4.} \\ \underline{5.} \\ \underline{6.} \\ \underline{7.} \\ \underline{8.} \\ \underline{9.} \\ \underline{10.} \\ \underline{11.} \\ \underline{12.} \\ \underline{13.} \\ \underline{14.} \\ \underline{14.} \\ \underline{14.} \\ \underline{12.} \\ \underline{13.} \\ \underline{14.} \\ \underline{11.} \\ \underline{12.} \\ \underline{13.} \\ \underline{11.} \\ \underline{11.} \\ \underline{11.} \\ \underline{12.} \\ \underline{13.} \\ \underline{14.} \\ \underline{11.} \\ \underline{11.} \\ \underline{11.} \\ $	RAINFALL N/A .65 .40 .15 0 .75 N/A N/A .10
$ \begin{array}{r} 2. \\ 3. \\ 4. \\ 5. \\ 6. \\ 7. \\ 8. \\ 9. \\ 10. \\ 11. \\ 12. \\ 13. \\ \end{array} $	<u>.65</u> <u>.40</u> <u>.15</u> <u>0</u> .75 <u>N/A</u> <u>N/A</u> <u>.10</u>
$ \begin{array}{r} 3. \\ 4. \\ 5. \\ 6. \\ 7. \\ 8. \\ 9. \\ 10. \\ 11. \\ 12. \\ 13. \\ 13. \\ $	40 15 0 75 N/A 10
$ \begin{array}{r} 4 \\ 5 \\ 6 \\ \hline 7 \\ \hline 8 \\ \hline 9 \\ \hline 10 \\ \hline 11 \\ 12 \\ \hline 13 \\ \end{array} $	0 .75
5. 6. 7. 8. 9. 10. 11. 12. 13.	.75
6. 7. 8. 9. 10. 11. 12. 13.	<u>N/A</u> <u>N/A</u> 10
7. 8. 9. 10. 11. 12. 13.	<u>N/A</u>
<u>9.</u> 10. 11. 12. 13.	.10
<u>9.</u> 10. 11. 12. 13.	.10
<u>11.</u> <u>12.</u> <u>13.</u>	
<u>11.</u> <u>12.</u> <u>13.</u>	25
<u> 12. </u>	.65
13	1.40
	35
1T,	N/A
15.	<u>N/A</u>
16.	20
17	.50
18	0
19.	.25
20	.35
21.	N/A
22.	<u>N/A</u>
23.	25
24	75
25	0
26	0
27	0
28	N/A
29	N/A
30	
31.	75